## GENERAL NOTICES • ALGEMENE KENNISGEWINGS

#### DEPARTMENT OF TOURISM

**GENERAL NOTICE 3229 OF 2025** 

#### NATIONAL ASTRO TOURISM STRATEGY

I, Patricia De Lille, Minister of Tourism, hereby publish the National Astro-Tourism Strategy for implementation.

The approved National Astro-Tourism Strategy is available on the website of Department of Tourism at <u>www.tourism.gov.za</u>.

P. de Lille

Patricia de Lille, MP Minister: Tourism

# National Astro-Tourism Strategy & Implementation Plan

Pilot year 2023

## [2024-2034]





1

## **CONTENTS**

List of Figures	3
List of Tables	3
ABBREVIATIONS	4
EXECUTIVE SUMMARY	5
ACKNOWLEDGEMENTS	6
STRATEGIC PURPOSE	7
GOVERNANCE OF THE STRATEGY	14
BENCHMARKING	21
ASTRONOMY IN SOUTH AFRICA	23
TOURISM IN SOUTH AFRICA	25
SOUTH AFRICA AS AN ASTRO-TOURISM DESTINATION	26
FRAMEWORK	33
IMPLEMENTATION PLAN	37
MODEL FOR MULTIPLE STREAMS OF FUNDING	51
MONITORING AND EVALUATION	52
ANNEXURES	53

## **List of Figures**

Figure 1:Strategic Implementation Process	6
Figure 2: Global light pollution	8
Figure 3: Global Cloud Cover	9
Figure 4: Milky Way visible with the Naked Eye in Southern Africa	10
Figure 5: Impact Crater	11
Figure 6: Picturesque of Indigenous Stories	13
Figure 7: Principles for Responsible Outdoor Lighting	15
Figure 8: Astro-Tourism Experiences and products in Southern Africa	27
Figure 9: Carnarvon-Sutherland Corridor (Department of Tourism, 2020 p4)	30
Figure 10: National Astro-Tourism Governance Body	48
Figure 11: Funding Model Options	51

## **List of Tables**

Table 1: List of Abbreviations	4
Table 2: Examples of International Astro-Tourism products and offerings	21
Table 3: Socio-Economic and Human impact of SAAO-SALT in Sutherland and	l Karoo-
Hoogland Area	28
Table 4: Astro-Tourism Route	32
Table 5: Framework	37
Table 6: Implementation Plan- Pillar 1	38
Table 7: Implementation Plan- Pillar 2	41
Table 8: Implementation Plan- Pillar 3	45
Table 9: MTEF Period Target	49
Table 10: Annual and Quarterly Milestones	49
Table 11: Monitoring and Evaluation Objectives and Proposed Action	52

## **ABBREVIATIONS**

Table 1: List of Abbreviations

AGAA	Astronomy Geographic Advantage Act (2007)
ASSA	Astronomical Society of Southern Africa
COGTA	Department of Cooperative Governance and Traditional Affairs
DSTI	Department of Science, Technology and Innovation
DTI	Department of Trade and Industry
FGASA	Field Guides Association of South Africa
GDP	Gross Domestic Product
IAU	International Astronomical Union
IDP	Integrated Development Plan
KDF	Karoo Development Foundation
LED	Local Economic Development
LBF	Leeuwenboschfontein Observatory
MeerKAT	Karoo Array Telescope
NCPG	Northern Cape Provincial Government
NGO	Non-Governmental Organisation
NRF	National Research Foundation
NSI	National System of Innovation
NTSS	National Tourism Sector Strategy
OAD	Office of Astronomy for Development
PPP	Public Private Partnership
ROI	Return on Investment
SAAO	South African Astronomical Observatory
SAASTA	South African Agency for Science and Technology Advancement
SALT	Southern African Large Telescope
SANPARKS	South African National Parks
SARAO	South African Radio Astronomy Observatory
SAT	South African Tourism
SATSA	South African Tourism Services Association
SC	Steering Committee
SCBP	SALT Collateral Benefits Programme
SDF	Spatial Development Framework
SDG	Sustainable Development Goals
SKA	Square Kilometre Array
SMME	Small, Medium and Micro Enterprise
STPP	Sustainable Tourism Partnership Programme
TGGSA	Tourism Guide Guild of South Africa
TOURISM	Department of Tourism
VICs	Visitor Information Centres
WTTC	World Travel and Tourism Council

## **EXECUTIVE SUMMARY**

Dark night skies and astronomical heritage are significant to grow Astro-tourism and advancing social and sustainable development. Astro-Tourism is key for observational astronomy and scientific development. Africa has a huge cultural and astronomical heritage, as well as an unexplored dark sky which is beneficial for the continent's economic development. Preserving and protecting the dark night sky and investing in Astro-tourism is central to economic and tourism diversification, with an innovative approach to grow and contribute to Africa's Gross Domestic Product (GDP).

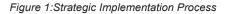
Nearly, 10.4% of global GDP and 7% of Africa's GDP is driven by the tourism sector, according to the 2019 report by the World Travel and Tourism Council (WTTC). Focusing investment on dark sky preservation and integrating Astro-tourism into the mainstream tourism industry will be a creative effort to boost GDP as a new economic diversification. Local and rural community involvement around dark sky sites in Astro-tourism will advance the tourism industry and can be used to create decent job opportunities, improve daily livelihoods and effective work-force, which will ensure economic development and long-term sustainability.

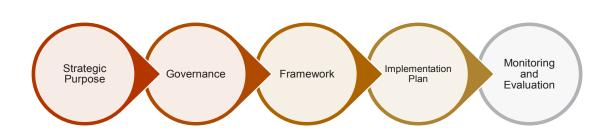
According to the Dark-Sky International, Africa and South Africa has the opportunity to unlock the many undeveloped dark-sky resources. This shows that Astro-tourism, where dark night skies are a fundamental resource is an available subset of sustainable tourism.

South Africa is gaining increased global **competitive advantage** due to the following key critical factors:

- Majority cloudless skies providing unique tourism experience for skygazing (optical astronomy);
- Quality Dark skies (Low Light Pollution) and Radio quiet zones over large areas of the country, especially in rural tourism destinations;
- The Southern Skies Advantage (South Africa is favourable positioned in relation to a number of celestial phenomena that cannot be seen from the Northern Hemisphere);
- Four of the world's best-preserved meteorite impact craters are found in South Africa (Unique Multi-Science Offerings);
- Host two of the globe's most significant astronomy initiatives, the SKA and the SALT.

This document presents a Framework and Implementation plan for the development of Astro-Tourism in South Africa. Astro-Tourism is defined as "... *tourism using the natural resource of unpolluted night skies, and appropriate scientific knowledge for astronomical, cultural and environmental activities*".





The Pillars are developed through a multi-discipline consultancy process involving both the tourism and astronomy stakeholders in South Africa. The Implementation Plan envisioned to grow Astro-Tourism in South Africa will be implemented, monitored and evaluated according to the three Pillars:

- Pillar One: Indigenous Celestial Narratives and Human Capacity Development
- Pillar Two: Infrastructure Development
- Pillar Three: Inclusive Tourism Growth and Partnerships

## ACKNOWLEDGEMENTS

This Strategic document was made possible with the funding of the Department of Science, Technology and Innovation. The extensive research has been driven, collated and analysed by Sustainable Tourism Partnership Programme (STPP) and further revised by the Department of Science, Technology and Innovation, Department of Tourism and the Astro-Tourism Working Group.

Appreciation is given to all the Astronomy and Tourism stakeholders as well as the Northern Cape Department of Economic Development and Tourism for their invaluable inputs towards the development and implementation of this National Astro-Tourism Strategy.

## **STRATEGIC PURPOSE**

To enhance the performance of South Africa's astronomy tourism sector through infrastructure developments and improvements, optimal functioning of various streams of astronomy with tourism offerings, and boosting transformation by enhancing the livelihoods of local communities.

#### Vision

"...to develop and position an inclusive Astro-Tourism sector that will yield sustainable benefitsharing opportunities by maximising on marketing efforts and enhancing visitor experience in South Africa."

#### **Mission**



#### **Global Competitive advantage**

South Africa has the potential to be a leading Astro-Tourism destination for these main advantages:

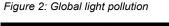
- Lack of light pollution;
- Radio quiet zones;
- Favourable weather;
- The Southern Sky Advantage;
- Four of the world's best-preserved meteorite impact craters are found in South Africa;
- Indigenous Starlore.

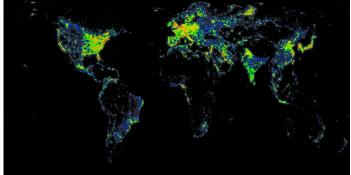
#### Extreme Dark Skies (Lack of light pollution)

Light pollution refers to the inappropriate use of artificial light at night (ALAN), which is an environmental pollutant that harms the planet and prevents one from experiencing the wonder of a natural night sky.<sup>1</sup> Large parts of the Southern African sky are free from light pollution. In South Africa, the Karoo and Kgalagadi stand out as particularly dark. Dark skies are generally easily accessible from major cities.

Light pollution – the brightening of the night sky at night due to man-made lighting – inhibits the observation of celestial objects. 83% of the world's population lives under light-polluted skies (see figure 2 below<sup>2</sup>). Artificial light at night has a disruptive effect on the biological clocks of all living things, causing numerous physiological and socio-economic problems<sup>3</sup>.

Conservation of dark skies needs to be framed as conservation of our natural environment. Partnering with the Dark-Sky International will provide marketing opportunities for astro-tourism in Southern Africa, support and resources for dark sky conservation.<sup>4</sup>





#### Radio quite zones (Lack of radio interference)

A radio quite zone is an area where radio transmissions are restricted to prevent damage to radio telescopes caused by radio frequency interference. These transmissions are concentrated in densely populated areas, through the use of electronics such as cell-phones and television sets,

<sup>&</sup>lt;sup>1</sup> Dark-Sky International https://www.darksky.org

<sup>&</sup>lt;sup>2</sup> Map: <u>http://darksitefinder.com</u>

<sup>&</sup>lt;sup>3</sup> David Mitchell and Terrel A. Gallaway, 2016: 'Dark Sky Tourism: Economic Impacts on the Colorado Plateau of USA' <u>https://www.researchgate.net/publication/335615136\_Dark\_sky\_tourism\_economic\_impacts\_on\_the\_Colorado Plateau Economy\_USA</u>

<sup>&</sup>lt;sup>4</sup> Dark-Sky International https://www.darksky.org

microwaves, petrol cars and air conditioning. The karoo region in South Africa, is an ideal place for conducting Radio Astronomy, due to low radio frequency interferences.

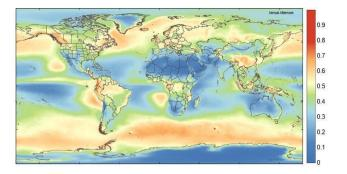
Data collected using Radio Telescopes almost becomes unusable or flagged during calibration when it has been exposed to interference. Hence the need for the enforcement of International Telecommunication Union (ITU) regulations and the Astronomy Geographic Advantage Act, 2007, which protects radio quite zones from interference.

This radio silence advantage is one of the most important attributes which contributed to South Africa winning the bid to host the international consortium project, Square Kilometre Array.

#### Cloudless Night Sky (Conducive Weather Conditions)

The North-Western parts of South Africa are particularly well-suited to Astro-Tourism due to low cloud cover (see map below<sup>5</sup> – other areas in Southern Africa also offer low cloud cover conditions, as do major Astro-Tourism destinations Northern Chile and Australia).

Figure 3: Global Cloud Cover



#### Southern Sky Advantage (Advantageous Positioned)

- The southern part of the Earth points towards the centre of the galaxy, allowing viewers in the Southern Hemisphere to see the densest, most interesting parts of the Milky Way;
- Seen from the Southern Hemisphere, the Milky Way is a spectacular sight consisting of billions of stars the Sun being just one of them;
- Other phenomena best visible from the south include:
  - Two nearby galaxies (the Magellanic Clouds);
  - Constellations of the Southern Sky such as the Southern Cross and Mensa (a group of stars that look like Table Mountain)

<sup>&</sup>lt;sup>5</sup> Map: <u>https://earthobservatory.nasa.gov/</u>

- o Celestial objects such as the globular cluster Omega Centauri;
- Alpha Centauri, the closest star to earth, is only observable from the south.
- The Southern Sky thus offers unique options for astrophotography and star gazing.

Figure 4: Milky Way visible with the Naked Eye in Southern Africa



#### Four of the world's best-preserved meteorite impact craters are found in South Africa (Unique Multi-Science Offerings)

An impact crater is a depression in the surface of a planet, moon, or any other solid body in the Solar System or elsewhere, formed by the hypervelocity impact of a smaller body. In contrast to volcanic craters, which result from explosion or internal collapse, impact craters typically have raised rims and floors that are lower in elevation than the surrounding terrain. Meteor Crater is a well-known example of a small impact crater on Earth.

Impact craters are the dominant geographic features on many solid Solar System objects including the Moon, Mercury, Callisto, Ganymede most small moons and asteroids. Where such processes have destroyed most of the original crater topography, the terms impact structure or astrobleme are more commonly used.

Impact craters are not to be confused with landforms that may appear similar, including calderas, sinkholes, glacial cirques, ring dikes, salt domes, and others.

14 No. 52725

Figure 5: Impact Crater



Indigenous Celestial Narratives (Starlore)

Astronomy is regarded as the first science in the world. Indigenous Astronomy (IA) is therefore given to the use and study of astronomical phenomena and their movements by indigenous peoples. Indigenous astronomy is an aspect of Indigenous Knowledge Systems (IKS), which are now used to describe and predict nature. This discipline encompasses culture, indigenous knowledge, and astronomy and a range of ideas, beliefs, and understandings connected to the sky. African indigenous peoples developed myths, legends, songs, proverbs and Starlore are *"stories told about the sky by indigenous people, providing unique access points to indigenous cultures"*.

Before the invention of modern technology such as the telescope, indigenous peoples used their knowledge of the sky in agriculture, reproductive cycles, rain making, navigation, natural disaster management, etc. Indigenous people used their knowledge of the night sky to forecast the weather, and to determine seasonal changes. They looked to the sky as a map, clock and calendar for thousands of years. The movement of celestial objects were observed and followed using the stars as a compass, for orientation and direction.

For instance, the Batswana used their knowledge of the differences phases of the moon to determine the reproductive cycle of women. The rock art of Khoisan (or Bushmen) peoples is scattered all over Southern Africa and dates as far back as 26,000 years ago<sup>6</sup> documents pictorial representations <sup>7</sup> of what he believes to be comets, including a painting from the Fouriesburg District in Free

<sup>&</sup>lt;sup>6</sup> WenTourism, WE. 1976. Art mobile from the Apollo 11 cave, South West Africa: Africa's oldest dated works of art. South African Archaeological Bulletin. 31, 5-11.

<sup>&</sup>lt;sup>7</sup> Woodhouse, HC. 1986. Bushmen paintings of comets? Monthly Notes of Astronomical Society of South Africa 45 (3), 33-35.

State, South Africa, and another from the Nachitalo Hill in Zambia<sup>8</sup>. Ouzman<sup>9</sup> presents photographs of San rock paintings from four sites in the Free State and one from the Waterberg area in Limpopo, South Africa. The Free State paintings, each separately, depict what appear to be a comet, a bolide, and two fireballs.

With the exception of the Khoisan, pre-colonial Southern Africans were largely agriculturists who depended on changes in the night sky and on earth to predict seasons. Although Tempelhoff<sup>10</sup> suggests that there were sites of irrigation-based agriculture during pre-colonial Southern Africa, most of agriculture in this region dependent heavily on rainfall. Therefore, it was critical each year, for tribes to commence cultivation at roughly the time of the first rains in September.

Snedegar<sup>11</sup> explains how the Isilimela stars (the Pleiades), observed as they rise in the late evening, would have been used as a harbinger of the first rains of the Zulu year. Snedegar<sup>12</sup> also indicates, however, that typically, the Zulu farmers will only start ploughing after the first rains. Other South Africans used the Pleiades for similar purpose. The first rains marked the beginning of a new year. Furthermore, the Xhosa people used the Pleiades when seen in the morning in June, to mark the coming out ceremony for circumcision schools. The Sotho-Tswana initiation schools commenced upon morning sighting of the Naka star (Canopus), this happened during the month of May, at the beginning of winter<sup>13</sup>.

Torres Strait Islanders use the scintillation of stars (twinkling) to determine when the northwest monsoon is arriving, and Aboriginal people used the ice rings around the Moon to forecast when wet weather was arriving. The arrival of the Seven Sisters in the evening sky brought the return of warm weather and resources, while their setting in the evening sky brought the winter. It also appears that Aboriginal people built solar observatories, so that they could mark the time of the year by the solstices. Research into the development of Aboriginal astronomical knowledge was used to develop an educational program at the Sydney Observatory, called Dreamtime Astronomy. It includes activities such as creating a planisphere with both Western scientific and Boroong names for celestial objects.

<sup>&</sup>lt;sup>8</sup> Clark, JD. 1959. The rock paintings of Northern Rhodesia and Nyasaland. In Summers R (ed) Prehistoric rock art of the Federation of Rhodesia & Nyasaland. Glasgow University Press, Glasgow, pp. 163-220.

<sup>&</sup>lt;sup>9</sup> Ouzman S. 2010 Flashes of brilliance: San rock paintings of heaven's thing. In Blundell, G, Chippendale, C, Smith, B (eds) Seeing and knowing. Understanding rock art with and without ethnography. Wits University Press, Johannesburg, pp 10-31.

<sup>&</sup>lt;sup>10</sup> Templehoff JWN, 2008. Historical perspectives on pre-colonial irrigation in Southern Africa. African Historical Review. Taylor & Francis. 40 (1) pp121-160.

<sup>&</sup>lt;sup>11</sup> Snedegar KV. 2000. Astronomical practices in Africa South of the Sahara. In Selin H (ed) Astronomy across cultures: the history of non-Western astronomy. Kluwer, Dordrecht, pp 455-473.

<sup>&</sup>lt;sup>12</sup> Snedegar, KV. 1995. Stars and seasons in Southern Africa. Vistas in Astronomy, 39, pp 529-538.

<sup>&</sup>lt;sup>13</sup> Snedegar, KV. 1997. Ikwezi is the morning star. Mercury, 26 pp 12-15.

Entry-level astronomy knowledge is more memorable, if it is shared in a language which is understood by the general public, instead of a more detailed and technical scientific language. Starlore narrative development can be in form of visual arts, crafts and performances, festivals and events. Here, astronomy and tourism have the opportunity to develop sustainable incomes for respective communities.

Astro-tourism is therefore an innovative way, in which astronomy is linked to revenue generation for rural communities. Astro-tourism projects provides an opportunity for collaboration with observatories or scientific institutions, local indigenous communities, relevant government departments with socio-economic development and innovation at its core.

Figure 6: Picturesque of Indigenous Stories



To mention a few, some examples of this research on Indigenous Story-Telling, include the following:

- The Digital Bleek and Lloyd<sup>14</sup>;
- Venus Rising South African Astronomical Beliefs, Customs and Observations<sup>15</sup>;
- Karoo Cosmos: |xam-ka !au and the |xam<sup>16</sup>;
- SALT Cultural Astronomy Project<sup>17</sup>.

<sup>&</sup>lt;sup>14</sup> The Digital Bleek and Lloyd <u>http://lloydbleekcollection.cs.uct.ac.za/index.html</u>

<sup>&</sup>lt;sup>15</sup> P.G. Alcock: Venus Rising – South African Astronomical Beliefs, Customs and Observations. First edition, 2014. *Full download*: <u>https://assa.saao.ac.za/wp-content/uploads/sites/23/2014/08/Venus-Rising-2014-P-G-Alcock.pdf</u>

<sup>&</sup>lt;sup>16</sup> Parkington, John & Rusch, Neil & Morris, David & Deacon, Janette & Swartz, Katriena & Adams, Sophia & Abrahams, Dawid & Renier, Serena & Priega, Klaas & Hall, Simon & de Prada-Samper, Jose & Christie, Pam & Taylor, Russ. 2021. Karoo Cosmos: |xam-ka !au and the |xam. <u>https://www.researchgate.net/publica-tion/356187601\_Karoo\_Cosmos\_xam-ka\_au\_and\_the\_xam</u>

<sup>&</sup>lt;sup>17</sup> SALT Annual Report 2020 https://www.salt.ac.za/wp-content/uploads/2021/09/AnnualReport2020 LR.pdf

## **GOVERNANCE OF THE STRATEGY**

Led by the Department of Science, Technology and Innovation (DSTI) and the Department of Tourism (TOURISM), Astro-Tourism in South Africa is driven by collaborations between the many government departments, academic, and private sector institutions that have a stake in the success of this Strategy. The Strategy is therefore aligned to the directives of South African governance and that of the respective departments.

#### United Nations Sustainable Development Goals

A global commitment to end poverty, protect the planet and act on the shared belief that every life has value. The 17 SDGs were adopted by all UN member states in 2015, as part of the 2030 Agenda for Sustainable Development, and are applied by the South African government and development community.

The SDGs can be grouped into four main themes:

- Social Goals An end to poverty and hunger, improved health and wellbeing, quality education and gender equality.
- Economic Goals Economic growth, employment, infrastructure, industrialisation, the lessening of inequality, and sustainable production and consumption.
- Environmental Goals Water and sanitation, clean and affordable energy, the development of cities and settlements, climate change, and the status of land and water.
- Governance, Peace, Justice and Security Goals Peaceful and inclusive societies, access to justice, accountable and inclusive institutions, and global partnership (UN, 2015).

#### International legislation on Dark Skies

In order to ensure that South Africa is globally competitive to grow astro-tourism, it is important that South Africa strive to prevent and reduce light pollution through the proper application of quality outdoor electric lighting, according to international standards. Light pollution is a growing global issue that can negatively affect our environment and impact our quality of life. It is therefore encouraged that the International Dark Sky Principles are followed for Responsible Outdoor Lighting.<sup>18</sup> The following illustration below, demonstrates principles to reduce light pollution.

<sup>&</sup>lt;sup>18</sup> DarkSky and the Illuminating Engineering Society, <u>www.darksky.org</u>

Figure 7: Principles for Responsible Outdoor Lighting<sup>19</sup>

	Five Lighting Principles for Responsible Outdoor Lighting		
	1 Useful	<b>Use light only if it is needed</b> All light should have a clear purpose. Consider how the use of light will impact the area, including wildlife and their habitats.	
outdoor lighting is	2 Targeted	<b>Direct light so it falls only where it is needed</b> Use shielding and careful aiming to target the direction of the light beam so that it points downward and does not spill beyond where it is needed.	<b>₽</b>
-	3 Low Level	<b>Light should be no brighter than necessary</b> Use the lowest light level required. Be mindful of surface conditions, as some surfaces may reflect more light into the night sky than intended.	<b>Å</b>
Responsible	4 Controlled	Use light only when it is needed Use controls such as timers or motion detectors to ensure that light is available when it is needed, dimmed when possible, and turned off when not needed.	
œ	5 Warm- colored	Use warmer color lights where possible Limit the amount of shorter wavelength (blue-violet) light to the least amount needed.	

#### National Development Plan

Launched by the National Planning Commission in 2012, the NDP was heralded by many South Africans as the best way forward for the country and provides a vision for South Africa over the long term (Vision 2030).

It is also intended to serve as a socio-economic blueprint, not only for government but for all sectors of society.

The NDP sets out two overarching goals, to eliminate poverty and reduce inequality by the year 2030.

Vision 2030 presented the following key aims:

- Rural communities must have greater opportunities to fully participate in the economic, social and political life of the country;
- Rural people should receive high-quality basic services, healthcare and education;
- Rural economies will benefit from inclusive growth driven by agriculture and supported by non-farming activities; and
- Rural areas will be further integrated as a result of successful land reform, infrastructure development, job creation and poverty alleviation.

<sup>&</sup>lt;sup>19</sup> DarkSky and the Illuminating Engineering Society, <u>www.darksky.org</u>

#### **Rural Development Policy**

South Africa's traditional communities suffer from higher rates of poverty and unemployment than anywhere else in the country. In the last decade, rural development policy was driven by the Comprehensive Rural Development Programme (CRDP). The Programme, has three distinct aims:

- agricultural transformation,
- rural development,
- and land reform.

It claims to offer a new 'community-based' approach, placing rural people at the centre of the development agenda.

#### The District Development Model

In his 2019 Budget Speech, President Ramaphosa commented on the 'lack of coherence in planning and implementation' across all spheres of government (PMG, 2019). These failures, he noted, have impacted government's capacity to deliver services, reduce poverty, and support job creation.

In response, the President has launched the new District Development Model aimed at coordinating development across all spheres of government.

The strategic objectives of this model are to:

- Improve integrated planning by creating and effectively implementing 'One Plan' for each District;
- Coordinate economic development, infrastructure priorities and land use planning across the District, and differentiate between short and long-term strategies;
- Mobilise available expertise, personnel and systems between the district and local governments;
- Support the effectiveness of Local Government by streamlining and consolidating capacity building programs at the district level; and
- Ensure that government programs are designed and implemented in a coordinated way and that their impact on community development is effectively monitored.

## *White Paper – Science, Technology & Innovation 2019, Science, Technology & Innovation*

The 2019 White Paper on Science, Technology and Innovation (STI) sets the long-term policy direction for government to ensure a growing role for science, technology and innovation in a more prosperous and inclusive society. The focus is on using STI to help South Africa benefit from

developments such as rapid technological advancement, geopolitical and demographic shifts, as well as responding to the threats associated with some of these global trends. In particular, the White Paper engages with the significant changes that are associated with the Fourth Industrial Revolution (4IR).<sup>20</sup>

#### Astronomy Geographic Advantage Act 2007, Science, Technology & Innovation

The Astronomy Geographic Advantage (AGA) Act is legislation that gives the Minister of Science and Innovation the power to protect areas that are of strategic national importance for astronomy and related scientific endeavours through regulation.<sup>21</sup>

The DSTI issued a government gazette in 2019, as notice for regulations of Astronomy Protection for dark-skies within the Sutherland Central Astronomy Advantage Area in terms of the above Act:

- General Restrictions: Outdoor lighting (general and recreational) must not exceed the night sky brightness limits specified for the Sutherland Core Astronomy Advantage Area unless authorized by the management authority.
- **Indoor Lighting Exemption**: Indoor lighting is exempt but must not spill outside if it affects the night sky brightness limits.
- **Existing Fixtures**: Existing outdoor lighting fixtures must be converted to fully shielded designs within one year of the regulations taking effect.
- **New Installations**: New outdoor lighting must use fully shielded designs and comply with specific requirements.
- **Lighting Limits**: The total permissible outdoor lighting for any premises is determined by the management authority on a case-by-case basis.
- Lighting Types: Preferred lighting types are low-pressure sodium (LPS) or narrowband amber (NBA) LEDs, with high-pressure sodium (HPS) or phosphor-converted amber (PCA) LEDs as alternatives. All lighting must limit emissions to wavelengths above 500 nanometres.
- Control Measures: Management may require motion sensors, time dimming, or switch-offs to ensure compliance with brightness limits.

<sup>&</sup>lt;sup>20</sup> White Paper – Science, Technology & Innovation 2019, Science & Innovation

<sup>&</sup>lt;sup>21</sup> Astronomy Geographic Advantage Act 2007, Science & Innovation

## Multi-Wavelength Astronomy (MWA) Strategy 2015, Science, Technology & Innovation

The MWA strategy aims is to develop Astronomy as a means to stimulate frontier science, cuttingedge technology and human capacity development within South Africa and throughout the African continent. The enormous infrastructure investment in Astronomy to date requires a coordinated approach to ensure sufficient return on investment both in terms of making South Africa a worldclass player in Astronomy research and unleashing Astronomy as a force for socio-economic growth.<sup>22</sup>

In order to maximise South Africa's advantageous positioning in Astronomy, focus lands on Astronomy management and strategic support, in particular, Astronomy must attract a new generation of South Africans, especially historically disadvantaged groups, to build a new community for the future, and this community must also provide major spin-offs for the economy.

## Protection, Promotion, Development and Management of Indigenous Knowledge Act, 2019, Science, Technology & Innovation

Indigenous Astronomy is part of the national indigenous knowledge system, and therefore must be protected, promoted and developed through Act No. 6 of 2019, Indigenous Knowledge Act. This legislation seeks to offer protection regarding the prevention of exploitation, biopiracy and neglect of the body of knowledge by Indigenous Astronomers and their communities. To recognise this knowledge and skill, Indigenous Astronomy has been admitted as 1 of the 16 disciplines by the DSTI that fall within the scope of the recognition of prior learning (RPL), which sets out the application process for persons wishing to register indigenous knowledge practitioners and to be certified in the register of designations as such. This recognition is one of the activities which aim to contribute to the benefits of the indigenous communities in upskilling them not only intellectually, but in the socio-economic context as well.<sup>23</sup>

#### The Decadal Plan 2022-2031, Science, Technology & Innovation

South Africa's Science, Technology and Innovation Decadal Plan is an instrument for enabling Africa's Reawakening and Inclusive and Sustainable Development. This represents an evolution of STI policy from the 2019 decadal plan where NSI increasingly focused on deriving increased socio-economic & environmental impact. The 2022-2032 decadal plan is an implementation plan

 <sup>&</sup>lt;sup>22</sup> Multi-Wavelength Astronomy (MWA) Strategy 2015, Science, Technology & Innovation
 <sup>23</sup> Protection, Promotion, Development and Management of Indigenous Knowledge Act, 2019, Science, Technology & Innovation

for the 2019 White Paper which forms part of the last phase of the National Development Plan, and responds to the Sustainable Development Goals.

#### White Paper on the Development and Promotion of Tourism in South Africa 2024

The White Paper on the Development and Promotion of Tourism in South Africa, 2024 seeks to increase tourism contribution to the broader economy through geographic, year-round spread of visitor volumes, revenue, drive increased employment and entrepreneurship as an integral part of growth efforts, with particular focus on vulnerable groups.

This policy provides for the sector's enhanced resilience and ability to respond to crises and promote a more inclusive sector through increased skills development and financial support to tourism SMMEs.

Furthermore, this White Paper emphasizes the creation of an enabling regulatory environment for both the present and the future, particularly in relation to technological developments.

#### National Tourism Sector Strategy (NTSS) 2016-2026, Department of Tourism

The National Tourism Sector Strategy (NTSS) aims to inspire and accelerate the responsible growth of the tourism industry. It has the following three core themes, with specific focus areas which has a national, provincial and local perspective:

- THEME 1: Tourism growth and the economy
- THEME 2: An enhanced visitor experience
- THEME 3: Sustainability and good governance

#### National Rural Tourism Strategy 2012, Department of Tourism

The Department of Tourism (TOURISM) has developed a National Rural Tourism Strategy, which is meant to ensure a developmental approach upon packaging rural tourism products and opportunities in South Africa. This approach also prioritises the spatial nodes which have a growth potential to stimulate tourism industry growth in South Africa.

#### Carnarvon – Sutherland Tourism Masterplan – 2020, Department of Tourism

The 30-year Tourism Master Plan has undertaken to boost tourism by identifying and exploring products that will attract tourists into Carnarvon – Sutherland Corridor in the Northern Cape Province. The Master Plan consists of tourism concept, natural and cultural features and captivating possible activities in the Carnarvon – Sutherland region of South Africa.

This Tourism Master Plan further elucidates areas that require intervention so that the tourism industry optimally perform in the next thirty (30) years, 2020 – 2050. This masterplan is leveraging the Sutherland Observatory and Square Kilometre Array to combine science, local tradition and folk tales for new tourism product development.

#### Northern Cape Province Revised Strategic Plan For 2020 – 2025

The Department of Economic Development and Tourism has developed a Strategic Plan with intentional interventions directed at addressing the high unemployment youth unemployment rate; to stimulate the labour market unable to absorb new entrants to the employment sector, to match the unemployed graduates to the requisite demand skills required by the diversified economy. The plan demonstrates that the department will intervene in all five districts in order to "help build a bridge to a prosperous future" for the citizens of the Northern Cape Province, the revised Strategic Plan for 2020 -2025 has been developed.

#### Northern Cape Tourism Master Plan

The purpose of the Tourism Master Plan is a comprehensive long-term strategy that provides a structural framework for success in the development, management and monitoring of tourism while pre-empting problems and mitigating impacts. This Tourism Master Plan Framework is an essential component of the Northern Cape as a sustainable tourism destination, providing a holistic "roadmap" for the Province to provide direction aimed at successfully surmounting these challenges and provides a blueprint to bring individual strategies together to serve one vision (thus acting as an overarching plan that guides all other tourism plans in the province).

## BENCHMARKING

#### **INTERNATIONAL**

Research into Astro-Tourism in Australia, Chile, and the Canary Islands shows that the objectives in all cases are very similar, and include: enhancing the visitor experience; increasing jobs; increasing SMME development; protecting dark skies, and providing related education guide training programmes; increased niche market related activities; developing a marketing plan; creating annual festivals; connecting youth to science; promoting stargazing for mental health; developing criteria for Astro-Tourism towns; dark sky certification; and creating awareness of light pollution.

able 2: Examples of International Astro-Tourism products and offerings
--

ASTRONOMY FACILITIES WITH TOURISM EXPERI- ENCES	COMMUNITY- CENTRED INI- TIATIVES	ASTRO-TOURISM ROUTES
<ul> <li>JVLA Radio Telescope, New Mexico</li> <li>McDonald Observatory, Texas</li> <li>Colorado Plateau Dark Sky Cooperative<sup>24</sup></li> <li>Hayden Planetarium, New York</li> <li>CHINA- Five Hundred Meter Aperture Spherical Radio Telescope (FAST), Guizhou</li> <li>UNITED KINGDOM</li> <li>Jodrell Bank Observatory, Macclesfield</li> <li>The Royal Observatory in Greenwich, London</li> </ul>	<ul> <li>INDIA: Astro-stays Project - Himalayas</li> <li>NEW ZEALAND:</li> <li>Aoraki Mackenzie International Dark Sky Reserve, South Is- land</li> <li>AUSTRALIA <ul> <li>Warrumbungle Dark Sky Park, New South Wales;</li> <li>River Murray Dar Sky Reserve, South Australia;</li> <li>The Jump-Up, Queensland (Part of Australian Age Dinosaur Museum)</li> <li>Bindoon, Western Australia</li> <li>East Point Reserve, Northern Territory</li> <li>Snake Valley, Victoria</li> <li>Taroona, Tasmania</li> </ul> </li> </ul>	<ul> <li>Sardinia: Italy</li> <li>Italy: Marche Re- gion</li> <li>Spain: Valencia</li> <li>Greece: Taxiarchis</li> </ul>

Detailed information of the above-listed international examples of Astro-Tourism products and of-

ferings are illustrated in Annexure A.

<sup>&</sup>lt;sup>24</sup> "Dark Sky Tourism: Economic Impacts on the Colorado Plateau of USA" (David Mitchell and Terrel A. Gallaway, 2016 <u>www.nycgo.com</u>

#### **AFRICAN CONTINENT**

Africa should establish a policy and strategy for African dark sky and astronomical tourism in order to utilize its dark sky and astronomical legacies effectively. It is therefore, important that intergovernmental relations should include discussions with the African astronomical community about dark skies and astronomical heritage, gather ideas, exchange experiences, and find synergy to develop the continent's dark sky and astronomy tourism strategies.

Recognised amateur astronomy associations exist in 23 countries in Africa (including South Africa). All of these associations are listed by the African Astronomical Society,45 and some are affiliated to universities and planetaria. The existence of these experiences and products provides opportunities for inter-regional and cross-border collaborations for the continent.

Astro-tourism attractions in African countries includes the following:

- BOTSWANA: Central Kalahari Game Reserve, Nxai Pan, Makgadikgadi Pan
- EGYPT: Sharm El Sheikh
- KENYA: Travelling Telescope, The Bamboo Tree Planetarium
- NAMIBIA: Gamsberg Observatory, NamibRand Nature Reserve, Sossusvlei Desert Lodge, Hakos Guest Farm, Tivoli Astrofarm, HESS, Sossusvlei - &Beyond Group
- MOROCCO: Stargazing Hotel SaharaSky48, Observatoire Astronomie Centre Culturel Atlas Golf Marrakech

Detailed information of the above-listed examples of Astro-Tourism products and offerings on the African continent are illustrated in Annexure B.

### **ASTRONOMY IN SOUTH AFRICA**

Astronomy is a natural science that involves the study of the universe as a whole, and of celestial objects and phenomena such as the sun, moon, stars, planets, comets, gas, galaxies, dust, etc.

Astronomical observations from the Cape began in the 1700s, and the South African Astronomical Observatory (SAAO) was established in 1820. The Southern African Large Telescope (SALT) is the biggest telescope at the Sutherland site and is owned jointly with international partners. Many of the smaller telescopes at Sutherland are owned by foreign groups but are supported by South African technicians.

The South African Radio Astronomical Observatory (SARAO) was established in 2017. SARAO incorporates the radio astronomy activities at Hartebeesthoek (established in 1961) and the facilities associated with the Square Kilometre Array (SKA). The MeerKAT telescope is the first part of the SKA project and will be incorporated into the SKA in phases.

Aside from SAAO and SARAO, there are a few small observatories used by astronomy groups at universities (such as Boyden in Bloemfontein), but professional astronomers mostly use SAAO-SALT, SARAO, and the various international observatories.

As to South Africa's neighbours, the H.E.S.S. (High Energy Stereoscopic System) in Namibia is a world-class facility with five individual gamma-ray telescopes, which is used for observing high energy processes in the universe.

The Office of Astronomy for Development (OAD)<sup>25</sup> is a joint project of the International Astronomical Union (IAU) and the South African National Research Foundation (NRF) with the support of the Department of Science, Technology and Innovation (DSTI). It aims to further the use of astronomy, including its practitioners, skills, and infrastructures, as tools for sustainable development globally.

The South African Government has also adopted a National Infrastructure Plan in 2012 that intends to transform our economic landscape while simultaneously creating a significant number of new jobs, and to strengthen basic service delivery. Eighteen Strategic Integrated Projects (SIPs) have been adopted and approved to support economic development and address service delivery in the poorest provinces. The SKA and MeerKAT is one of the 18 SIPs.

<sup>25</sup> https://www.astro4dev.org

#### Professional and amateur astronomy: two distinct communities

Professional astronomers typically hold a PhD degree with published scientific results in accredited academic journals. The professional astronomy community in South Africa includes approximately 150 PhD graduates, many employed at SAAO or SARAO. Significant research groups exist at many universities with active outreach projects.

On the other hand, the Amateur astronomers are enthusiasts who typically use their own telescopes for their observations and form part of the Astronomical Society of Southern Africa (ASSA). A few amateur-led observatories exist in South Africa, including the Cederberg Astronomical Observatory, and the Leeuwenboschfontein Observatory (LBF) on Leeuwenboschfontein Guest Farm in the Central Karoo. These groups regularly host a range of astronomy events including meetings, outreach programmes, stargazing, astrophotography courses, etc. This group has also contributed to science, such as the following:

- Developed the concept of the 'Big Five of the African Sky'<sup>26</sup> (Milky Way; Southern Pleiades; Coalsack Nebula; Omega Centauri; Eta Carinae);
- Includes a substantial group of telescope specialists (building, operation, repairs) who can guide and assist entities to develop observatories, acquire and remain compliant with the necessary certifications for Dark Sky Recognition;
- Have an existing communication channel that can assist with marketing;
- Feature indigenous languages in past editions of its Sky Guide.

#### **Planetaria**

Planetaria are known for being educational centres which provide key accessibility for the general public to astronomical information.

Permanent planetaria in South Africa are the following:

- Iziko Planetarium, Cape Town;
- Johannesburg Planetarium, University of Witwatersrand;
- Naval Hill Planetarium, Franklin Game Reserve, Bloemfontein;
- Sutherland Planetarium, privately owned;
- The Museum of Science & Technology, Pretoria;
- The IsiZulu Science Centre, Richards Bay.

<sup>&</sup>lt;sup>26</sup> Big Five of the African Sky <u>http://assa.saao.ac.za/sections/deep-sky/big5/</u>

## **TOURISM IN SOUTH AFRICA**

Statistics South Africa (2017) defines tourism as the activities of persons travelling to and staying in places outside their usual environment, for not more than one consecutive year, for leisure, business and other purposes.

Tourism is a leading economic sector and often referred to as the world's largest industry (Hermann et al., 2016, World Tourism Organisation, 2016, Department of Tourism, 2018). Tourism contributes 10% of the global Gross Domestic Product (GDP) and 6% of the world's total exports (World Tourism Organisation, 2016, Department of Tourism, 2018). According to the World Tourism Organisation (2016), more than one billion tourists travelled internationally in 2015. A total of 3 309 712 travellers (arrivals, departures and transits) passed through South Africa's ports of entry during March 2017 (Statistics South Africa, 2017). The Department of Tourism (2016) reported 18,7% growth in international tourist arrivals during the last quarter of 2015-2016 compared to the previous year. Tourism contributed R136,1 billion (2.9%) to South Africa's GDP in 2017 and when indirect benefits across the value chain are included, the contribution amounted to R412,5 billion (8.9%) of South Africa's GDP (Department of Tourism, 2018).

Before the pandemic, South Africa was one of the world's most popular tourism destinations, with the tourism sector representing a major source of trade for the country. The global outlook for a return to 2019 levels of travel and tourism remains positive.<sup>27</sup>

Domestic tourism resumed in late July 2020. There is therefore significant potential for stimulating the tourism sector by resuming both overnight trips and day excursions.<sup>28</sup>

South African Tourism's Road to Recovery Reports note that:

- International arrivals into South Africa are currently comparable to international arrivals into other regions across the globe. All regions are still experiencing reductions in international tourism of more than 70% compared to previous years.<sup>29</sup>
- International arrivals are not recovering quickly, with travel and re-entry restrictions the most likely reasons for this. Arrivals from African countries are recovering fastest, driven by both land and air travel, while globally travel from Russia has shown significant growth since the opening of international arrivals in September. (*The war in Ukraine had not yet begun at the*

<sup>&</sup>lt;sup>27</sup> Tourism Recovery Plan (COVID) 2020, Department of Tourism

<sup>&</sup>lt;sup>28</sup> Domestic Tourism Survey 2018 (StatsSA)

<sup>&</sup>lt;sup>29</sup> The Road to Recovery Report: Volume 2 – South African Tourism <u>https://live.southafrica.net/media/280343/the-road-to-recovery-report-volume-2-31-mar-2021.pdf</u>

*time of publication of the report.)* The USA and India are also recovering faster than other priority markets, but are still 86% lower than pre- COVID-19 Levels<sup>30</sup>

International arrival volumes continue to improve, with South Africa still outperforming the global recovery average. This recovery is primarily driven by African land arrivals, with similar green shoots starting to show from the Middle East and North America. Lighter travel restrictions in key priority markets should start to encourage more international travel into South Africa. Most notable was the removal of South Africa from the UK red list as of 11 October 2021, given the importance of this market to South Africa's international tourism.<sup>31</sup>

## SOUTH AFRICA AS AN ASTRO-TOURISM DESTINATION

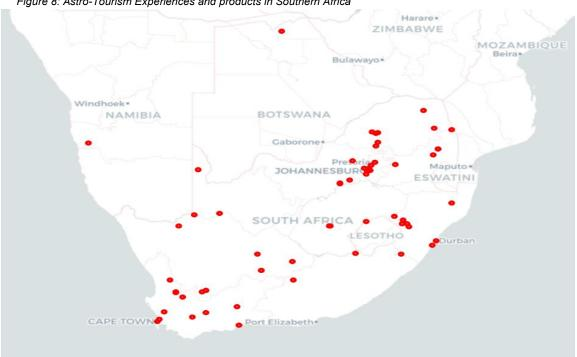
The science-based tourism market is gradually growing in South Africa, seeking to provide tangible socio-economic benefits with unique tourism experiences. Astro-Tourism activities includes star-gazing, visits to dark sky areas and observatories, and participation in educational programmes. Astro-Tourists (with laser pointers, binoculars, phone apps, telescopes, etc.) are commonly interested in astrophotography, unique indigenous knowledge sharing, visiting our planetaria in South Africa; and attending astronomy talks.

During data collection in developing this Framework, tourists indicated that their most enjoyable Astro-Tourism activities included, Stargazing (91%), followed by witnessing celestial events (50%), Astrophotography (66%), Indigenous Story-telling (33%) and other science-tourism activities (8%).

The figure below, illustrates the various astro-tourism experiences and products in South Africa, including Namibia and Botswana. The comprehensive list is found in Annexure C.

<sup>&</sup>lt;sup>30</sup> The Road to Recovery Report: Volume 3 – South African Tourism

<sup>&</sup>lt;sup>31</sup> The Road to Recovery Report Volume 4 - South African Tourism <u>https://live.southafrica.net/media/289325/the-road-to-recovery-report-volume-4.pdf?downloadId=392824</u>



#### Figure 8: Astro-Tourism Experiences and products in Southern Africa

#### A ROI CASE STUDY- SUTHERLAND, NORTHERN CAPE PROVINCE

Sutherland in the Northern Cape Province was selected as the site for the Southern Africa Large Telescope, where the first telescope was installed in 1976. This small town has a unique combination of topographical and meteorological characteristics that makes it an ideal astronomical site. Since the construction of SALT, the ROI (return on investment) for this town resulted in becoming a key Astro-Tourism destination, where the demand for tours during peak season months (June, July and August) exceeds the capacity of the observatory, such that numerous operators are making use of amateur telescopes and attractions provided by local communities.

The tourism and hospitality industry bought into the Astronomy theme and adopted space motifs and stellar imagery by naming their establishments, Skitterland (Glitter land) Guesthouse, Jupiter Restaurant, Sterland (Star land), and Southern Cross, to mention a few. The construction and operations of the SALT and SAAO Telescopes have and will continue to ensure huge impact on the Karoo Hoogland Area and Sutherland in the following aspects as illustrated in the table below.

IMPACT	AREAS OF IMPACT
ECONOMIC	<ul> <li>The development of accommodation establishments has led to the creation of 302 jobs directly and several jobs indirectly;</li> <li>The observatory has trained and employed 8 previously disadvantaged youth as tour guides, administrative and organisation staff all linked to the tours;</li> <li>The observatory remains the single biggest employer in the town of Sutherland;</li> <li>The observatory continues to utilize Sutherland based local enterprises for various projects;</li> <li>The SALT Collateral Benefits Programme (SCBP) through support from the Department of Arts and Culture has trained numerous youths on entrepreneurship, supported local arts-based businesses and informal craft markets;</li> <li>The SCBP partnership programme working with "Africa meets Africa", created opportunities for local actors and youth to feature in a movie called "<i>My room at the centre of the Universe</i>" – an astronomy movie based on a boy inspired by SALT and the Sutherland dark skies.</li> </ul>
TOURISM	<ul> <li>Between 14000 -15 000 visitors per annum to the area;</li> <li>SAAO inspired the opening of a local based planetarium and this led to job creation and tourism growth;</li> <li>Rise in accommodation offerings in the town: 40 guest houses, 1 hotel &amp; 10 guest farms – 8 with stargazing experience with further 15 rooms for visiting staff at SAAO; Increased offering of amenities such as 5 Restaurants, 4 big shops, 2 gas stations, 1 bank, 1 ATM, 1 hospital, 1 clinic, 1 police station, 1 post office;</li> <li>SAAO offers guided Tour of Telescopes, Control room visit, stargazing, and a visitor centre;</li> <li>Sutherland also offer a number of activities and attractions, such as the Dome Planetarium, stargazing, horse riding, snow, wild flowers, museum, mountain passes and mountain biking &amp; hiking trails.</li> </ul>
HEALTH	<ul> <li>Through support from SALT and SAAO, the local clinic received medical consumables valued at R100 000;</li> <li>The clinic received 2 specialized trauma beds each valued at R50 000;</li> <li>The clinic has access to free internet provided by SAAO;</li> <li>Technical training was provided to local clinic staff.</li> <li>SAAO and SALT staff assist in the maintenance of clinic equipment.</li> </ul>
EDUCATION	<ul> <li>Two students from the SAAO/SALT education programmes in Sutherland are currently studying MBChB, 2<sup>nd</sup> year and 1<sup>st</sup> year BSc (Astrophysics) respectively at UCT. Of which 1 student was part of the team that won the National Astronomy Quiz in 2009;</li> <li>The SAAO and NRF have refurbished both the primary and high schools' laboratories and supplied the schools with physics, chemistry and life science apparatus and utensils;</li> <li>SAAO has secured 6 full cost bursaries from UWC for 2019 and 2020 for local students;</li> <li>SALT purchased school desks for the intermediate learners in the Roggeveld Primary School;</li> <li>SCBP organizes annual Career Expo and "<i>Take a child to work</i>" programmes for career information exposure;</li> </ul>

Table 3: Socio-Economic and Human impact of SAAO-SALT in Sutherland and Karoo-Hoogland Area

	<ul> <li>Learners from Sutherland participate in the Astronomy Quiz, Science Festivals and Eskom Science Expo;</li> <li>In collaboration with the Sutherland Library, SCBP and SAAO Library staff reading groups have been established and an astronomy corner has been created at the Sutherland Library;</li> <li>The learning of mathematics and science is encouraged at the Sutherland schools through robotics programmes, science clubs and other national programmes such as National Science Week, Space Week etc.</li> </ul>
SOCIAL	<ul> <li>The SAAO obtained and transformed an unused building into a Sutherland Community Development centre through a sponsorship from the Department of Science and Technology, the centre is equipped with 36 computers and provides free access to internet for learners, youth and the community. Learners are enabled to complete research for their education-based pro- jects while the youth and the general public utilize the infrastructure for com- munication networks, job and business opportunities searches and applica- tions;</li> <li>The Community Centre serves as a platform to host various NGOs and gov- ernment departments (e.g., Department of Labour and Social Services) to facilitate empowerment programmes such as construction internships for the unemployed youth, website and coding programmes for the youth and local businesses. Programmes on HIV, Drug Abuse and Alcoholic Foetal Syn- drome have been implemented by Social Services Department. Training on social media, internet, email, CV writing have also been offered to the Suth- erland youth at the centre;</li> <li>Reading and Chess Clubs have been formed for the children of Sutherland;</li> <li>Madiba and Youth Days are celebrated to encourage the spirit of community, social cohesion and generosity.</li> </ul>

Sutherland further falls within the Carnavon-Sutherland Master Plan area and extends from Carnarvon along Karoo Highlands route and stretches about 542km on the R63 and R75 to Sutherland. The corridor extends from the town of Sutherland to Carnarvon in the interior of the Northern Cape Province.

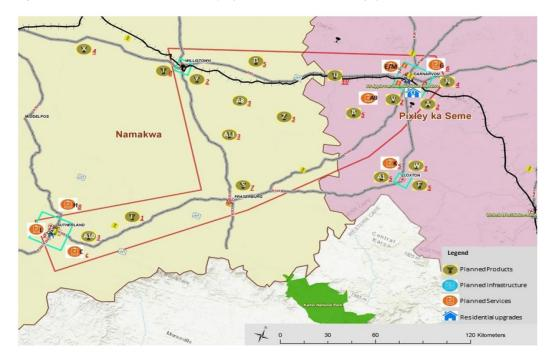


Figure 9: Carnarvon-Sutherland Corridor (Department of Tourism, 2020 p4)

The Carnarvon – Sutherland Corridor is known for the South African Large Telescope (SALT) and the Square Kilometre Array (SKA). This corridor is home to unique natural and human attractions that could create a strong niche tourism market in the heart of Karoo, including agricultural activities. The Carnarvon-Sutherland Corridor (i.e. Sutherland, Fraserburg, Victoria-West, Loxton, Carnarvon) is characterised by broader science-based elements such as Palaeo-, Biodiversity-, Agriculture-, Geoglyph scientific significance.<sup>32</sup>

#### ASTRO-TOURISM ROUTE IN DEVELOPMENT

Tourism routes bring together a number of activities and attractions to enhance tourist experience under a joint marketing and branding initiative. Tourism routes are, moreover, a partnership of the historical, economic and cultural experiences in urban and rural areas, linked to historical, natural and scientific significance. The development of tourism routes is truly viable when in partnership by both the private and public sectors to develop tourism destinations (van Wyk-Jacobs, 2018).

The Karoo Highlands Route in the Northern Cape, which includes the towns, Victoria West, Loxton, Vosburg, Fraserburg, Carnarvon and Williston. These towns along this route all have the

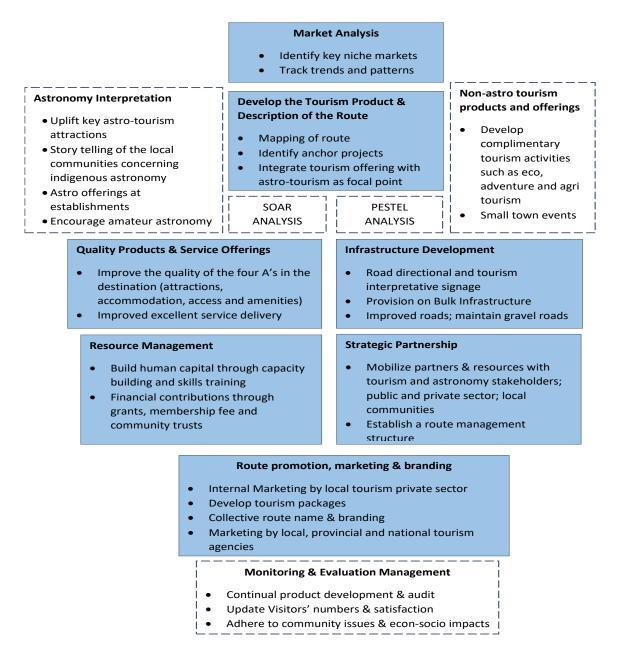
<sup>&</sup>lt;sup>32</sup> Carnarvon-Sutherland Tourism Master Plan 2020-2050, Department of Tourism

potential to buy-in on the astronomy theme, and offer a diverse tourism offerings and activities such as, theatres, walking paths, arthouses, rock art, the SKA, clear dark skies and a unique culture and heritage.

The Astro-Tourism Route framework developed by van Wyk-Jacobs (2018) provides a practical step-by-step application with an approach which the Karoo Highlands Route can adopt to provide mutual beneficiation to local communities, tourism and astronomy businesses and stakeholders, by creating an enabling environment for sustainable development and growth. Importantly, local rural communities should be involved, as a key stakeholder, throughout the implementation stages to ensure sustainable socio-economic and environmental growth.

However, in order for this Astro-Tourism routes to be effective, the Northern Cape Department would have to improve the accessibility to these Astro-Tourism products and experiences through the upgrading of the road conditions, road signage and improved basic and bulk infrastructure.

Table 4: Astro-Tourism Route



33

<sup>&</sup>lt;sup>33</sup> Van Wyk-Jacobs, 2018. Astro-tourism as a catalyst for rural route development. PhD Thesis. Available at: <u>https://repository.up.ac.za/handle/2263/70036</u>.

## **FRAMEWORK**

The Framework developed for this Strategy has three pillars, where efforts are focused to grow and develop Astro-Tourism in South Africa. These Pillars are 1. Human Capacity Development and Transformation, 2. Infrastructure Development and 3. Inclusive Tourism growth and partnership. The framework further explores these according to opportunities, challenges (through the PESTEL Analysis), key interventions and action projects.

#### **Pillar One: Indigenous Celestial Narratives & Human Capacity Development**

The opportunities to achieve the outcomes of Pillar 1, are the following:

- Local economic development through active community workforces;
- Self-sustainable tourism initiatives that are government led, community based and private sector driven;
- Recording, reclamation and representation of indigenous and historical stories

The challenges related to this Pillar, are identified as follows;

#### Economic Challenges:

- · Local economic development through active community workforces;
- Reduced funding from government & increased inflation due to macro-economic factors.

#### Socio-Cultural Challenges:

- The local communities' lack of awareness, & understanding of astronomy & tourism;
- Uncoordinated indigenous astronomy communities & entities.

#### Environmental Challenges:

- Global Warming & Climate change poses risk on astronomy & tourism industry sector;
- The Astronomy Geographic Advantage Act of 2007 provides regulations to protect the dark sky around the Sutherland central region. To declare the entire Northern Cape as a Dark-Sky destination, these regulations would need to be expanded. However, when engaging with communities to gain their support for Dark-Sky protection efforts, it is not essential to rely solely on these regulations or their enforcement. Instead, the focus should

be on highlighting the benefits of reducing light pollution and promoting dark skies, such as:

- Artificial light at night (ALAN) has an adverse impact on human health.
- ALAN is damaging to the environment.
- Poorly installed outdoor lighting, especially installations that allow light to be projected upwards, wastes electricity and hence there is an adverse economic impact.
- o ALAN brightens the night sky, and this makes it more difficult to see the stars.
- o Good outdoor lighting installations promote greater safety at night.

The Pillar, Human Capacity Development and Transformation has the responsibility to intervene in regards to Tourist Guide Training, SMME Development, local ownership, indigenous astronomy integration & recognition. This would be enabled by actioned projects such as an incorporated tourist guide training and the development of Astro-Tourism Handbook.

#### Pillar Two: Infrastructure Development

The opportunities to achieve the outcomes of Pillar 2, are the following:

- Production of World Class Science through collaboration and investment resulting in international recognition and attraction;
- Attract more visitors (longer bed-nights and increased spend);
- Dark Sky protection and development of Light pollution awareness campaigns;
- Partnering with the Dark-Sky International to provide resources and marketing opportunities to support dark sky conservation and certification.

The challenges related to this Pillar, are identified as follows;

#### Technological Challenges:

- Poor signal and network within the rural area;
- High demand for upmarket technological facilities e.g. Wi-Fi;
- Restrictions due to the Astronomy Geographic Advantage Act limiting development and access;
- Radio Frequency Interference caused by traffic discourages support from Radio Astronomy community.

The Pillar, Infrastructure Development has the responsibility to intervene in regard to providing built Infrastructure, bulk basic services, improved accessibility, upgrade and maintenance of built infrastructure and Astro- Tourism attractions. This would be enabled by actioned projects such as construction of the Carnarvon SKA Science Centre.

#### **Pillar Three: Inclusive Tourism Growth and Partnerships**

The opportunities to achieve the outcomes of Pillar 3, are the following:

- Opens up unique opportunities for cooperation among tourism stakeholders, local communities and scientific institutions;
- Growth in various niche science tourism segments e.g. paleo, outdoor and adventure, culture and heritage, agri-, eco- tourism;
- Astronomy development across the African content;
- Recognition, growth, and increased interest in Multiwavelength Astronomy;
- Participating in future International Astronomical Union General Assemblies to adopt best practices for dark-sky protection efforts, astro-tourism growth and establishment of sustainable partnerships.

The challenges related to this Pillar, are identified as follows;

#### **Political Climate Challenges:**

- Lack of synergy between local, district and national policy;
- Lack of capacity at local government level;
- Lack of Astro-Tourism content, alignment, integration and coordination.

#### Legal Scenarios:

- Poor registration of tourism businesses, tour guide registration and the grading of establishments;
- Lack of formalised Agreements with indigenous astronomy communities and general Astro-Tourism governance;
- Lack of dark sky certified establishments.

The Pillar, Inclusive Tourism Growth and Partnerships has the accountability to intervene in regards to Inclusive tourism value chain, effective marketing, Public Private Partnerships, tourism route development, data and analytics, events and festivals. This would be enabled by actioned projects such as establishment of a National Astro- Tourism governance body and develop an Astro-Tourism Route.

	ASTRO	ASTRO-TOURISM FRAMEWORK	
PILLARS	INDIGENOUS CELESTIAL NARRATIVES & HUMAN CAPACITY DEVELOPMENT	INFRASTRUCTURE DEVELOPMENT	INCLUSIVE TOURISM GROWTH AND PARTNERSHIPS
OPPORTUNITIES	<ul> <li>Local economic development through active community workforces;</li> <li>workforces;</li> <li>Self-sustainable tourism initiatives that are government led, community based and private sector driven;</li> <li>Recording, reclamation and representation of indigenous and historical stories</li> </ul>	<ul> <li>Construction of world-class astro-tourism products and offerings;</li> <li>Attract more visions (longer bed-nights and increased spend);</li> <li>local economic development;</li> <li>urral economic development;</li> <li>Improve and certify existing dark sky establishments</li> </ul>	<ul> <li>Opens up unique opportunities for cooperation among tourism stakeholders, local communities and scientific institutions;</li> <li>Growth in various niche science tourism segments e.g. apleo, undoor and adventure, cutture and heritage, agri-, eco-tourism;</li> <li>Entrepreneurs and tour operators initiate joint business ventures with professional astronomers;</li> <li>Astronomy development across the African content.</li> </ul>
CHALLENGES ACCORDING TO THE PESTEL	<ul> <li>ECONOMIC</li> <li>High unemployment rate and Low educational levels and skilled labour.</li> </ul>	TECHNOLOGICAL           •         Poor signal and network within the rural area;           •         High demand for upmarket technological facilities	<ul> <li>POLITICAL</li> <li>Lack of synergy between local, district and national policy;</li> </ul>
ANALYSIS (POLITICAL, ECONOMIC, SOCIO- CULTURAL, TECHNOLOGICAL, ENVIRONMENTAL AND LEGAL SCENARIOS)	<ul> <li>SOCIO-CULTURAL         <ul> <li>Lack of interest/understanding of astronomy and tourism from local communities.</li> <li>From local communities.</li> </ul> </li> <li>ENVIRONMENTAL         <ul> <li>Climate change affecting the tourism industry sector;</li> <li>No law to reduce light pollution.</li> </ul> </li> </ul>	e.g. WI-FI at various points of interest; Restrictions due to the Astronomy Geographic Advantage Act limiting development and access.	<ul> <li>Lack of capacity at local government level;</li> <li>Lack of social cohesion and a platform for dialogue.</li> <li>Lack of proper registration of tourism businesses as well as tour guide registration and the grading of accommodation establishments;</li> <li>Lack of dark sky certified establishments</li> </ul>
INTERVENTIONS	Tourist Guide Training, SMME Development, local ownership, indigenous astronomy development	Built Infrastructure, Bulk Basic Services, Improved accessibility, upgrade and maintenance of built infrastructure and astro-tourism attractions	Inclusive tourism value chain, effective marketing, Public Private Partnerships, tourism route development, data and analytics, events and festivals
ACTION PROJECTS	Incorporated tourist guide training	Establishment of the SKA science Centre	Establishment of a National Astro-Tourism governance body
	ASTRO-TOU	ASTRO-TOURISM IMPI EMENTATION PLAN	
		KISIM IMPLEMEN I A I ON PLAN	

Table 5: Framework

This gazette is also available free online at www.gpwonline.co.za

37

## **IMPLEMENTATION PLAN**

The Implementation Plan is the practical approach to achieve the Strategic Objective of the Astro-Tourism Strategy. The plan addresses each Pillar according to its specific objectives and interventions. The implementation plan further explores the implementation process, milestones and proposes the establishment of the Astro-Tourism Governance Body with roles and responsibilities of respective stakeholders.

# PILLAR ONE: INDIGENOUS CELESTIAL NARRATIVES AND HUMAN CAPACITY DEVELOPMENT

**Pillar Objectives**: To enhance transformation and inclusivity of the economic benefits of the Astro-Tourism sector

**Interventions**: *Tourist Guide Training, SMME Development, local ownership, indigenous astronomy development* 

PROJECT NAME	PROJECT SCOPE	LEAD STAKE- HOLDER	SUP- PORT STAKE- HOLDER	BUDGET	IMPLEMENT- ING YEAR	IMPACT
Tourism Enter- prise Develop- ment – Carnarvon	Financial support to start-ups and established tourism en- terprises.	NC DEDAT	TOURISM	R200 000 (Funded)	2023 - 2027	Tourism en- terprises tar- geted as de- livering on SKA Carnar- von Explora- torium MOU.
Tourist Guide Training	Train and reg- ister in the star-gazing corridor – Sutherland, Carnarvon, Fraserburg, Williston.	NC DEDAT	TOURISM	R200 000 (Funded)	2023 - 2024	Prospective tourist guides tar- geted.
Cederberg Guide Training	Provide practical ex- perience for guides-in- training	Cederberg Observatory	DSTI	R120 000 (Not funded)	TBC	Guides-in- training gain hands on ex- perience of running Astro- tourism experi- ences in dark

Table 6: Implementation Plan- Pillar 1

						sky environ- ment
Cederberg Transfor- mation Camp	Provide transport and camping op- portunities for learners from disadvan- taged commu- nities (and possibly family members) so they can visit the observa- tory. Use se- lection as sci- entific literacy driver	Cederberg Ob- servatory	DSTI	R700 000 (Not funded)	TBC	Transformation and improving scientific liter- acy
Qualified Tour- ist Guide Bur- sary Scheme	Provide fund- ing to attend SAQA accred- ited tourist guide course with strong Astro-tourism component (in collaboration with for exam- ple the Tourist Guide Insti- tute)	Cederberg Ob- servatory	DSTI TOUR- ISM	R12 000/guide (Not funded)	TBC	Fully qualified Astro-tourism tourist guides
Accreditation of Astro-tour- ism Guides	Provide suita- ble education material as well as guid- ance /sup- port/training towards ac- crediting As- trotourism Guides at Na- tional Parks	ASSA	DSTI	R2 million (Not funded)	TBC	Skills develop- ment of tour guides in as- tronomy
Indigenous Astronomy Re- search and Dissemination	Dedicated re- search project to record and disseminate indigenous starlore from a variety of Afri- can cultures	SAAO	DSTI UNW	R6 million (Not funded)	TBC	The preser- vation of the incredi- ble trove of indige- nous knowle dge ex- isting in South Africa
Astrophotog- raphy as a tool	To expose the general public	Private sector	DSTI	R300 000	ТВС	Poten- tial

for science en- richment and human capac- ity develop- ment.	(local and In- ternational visitors) to the science and art of astro- photography and to encour- age young people into the physical sciences and engineering.			(Not funded)		large impact for as- tronomy enrich- ment.
Tourist Guide Astronomy training	Training Guides per Province Routes	Private Sector	TOURISM	R250 000 per province R2 250 000 (Not funded)	TBC	Site Guide and Astron- omy Guide Training
Astrotourism SMME Devel- opment	Workshops – Sustainable tourism and Benefits of Astrotourism with 'How to'	Private Sector	TOURISM NC DEDAT	R500 000 (Not funded)	TBC	Upskill existing SMME's in the Tourism envi- ronment on chosen routes – Create per- manent jobs
Astro Guide training and development (Indigenous astronomy)	Tourism en- terprise devel- opment will be conducted, and the SMME devel- opment trust will assist in ensuring that the youth opti- mally benefit.	SARAO, NC DE-DAT SAAO	SANParks TOURISM DSTI Local and District Mu- nicipalities	R350 000 (Not funded)	TBC	Tourism en- terprise devel- opment. job creation; destination de- velopment

### PILLAR TWO: INFRASTRUCTURE DEVELOPMENT

**Pillar Objectives**: To enhance destination competitiveness through optimal use of new and existing infrastructure, equipment and resources

**Interventions**: Built Infrastructure, Bulk Basic Services, Improved accessibility, upgrade and maintenance of built infrastructure and Astro- Tourism attractions

PROJECT NAME	PROJECT SCOPE	LEAD STAKE- HOLDER	SUPPORT STAKE- HOLDER	BUDGET	IMPLE- MENTING YEAR	IMPACT
Carnarvon SKA Science Visitor Centre	Interactive space SKA science centre and planetarium	SARAO	TOURISM DSTI	R62 million (Funded)	2022 - 2026	Tourism Develop- ment Community Devel- opment Economic Develop- ment Education & Aware- ness
!Ae!Hai Kala- hari Heritage Parks' Dark Sky Sanctu- ary (Mata Mata Rest Camp) (The only certi- fied Dak Sky Sanctuary in Africa)	Construct a star-gazing platform, procure 12- inch tele- scope with tracking abil- ity and tour- ist guide training in star-gazing.	NC DEDAT	TOURISM	R1 000 000 (Funded)	2025 - 2026	To further diversify !Ae!Hai Kalahari Heritage Park and its tourism activities and become a more attractive and greater value-for- money tourism ex- perience.
Wits Digital Dome	Educa- tion/out- reach/mar- keting of astro-tour- ism oppor- tunities.	Wits University	DSTI	R75 million R3 Million Per year on ops (Funded)	2024	Be both a venue for and showcase na- tional astrotourism opportunities, es- tablish a Gauteng node of astrotour- ism gateway
Cederberg Ex- hibits	Expand vis- itor experi- ence to al- low a much deeper un- derstanding of Astron- omy in South Af- rica and benefits thereof	Cederberg Observatory	DSTI	R300 000 (Not funded)	TBC	Expanding visitor activities at the Ob- servatory will pro- vide income streams and job creation. It also achieves goals of lifting scientific awareness more ef- fectively.
SaNS (Save the Night Sky	Major cen- tres in South Af- rica; se- lected loca- tions of	Auke Slote- graaf Centre for Astro- nomical Her- itage	DSTI	R2.1 million (Not funded)	TBC	First baseline da- taset of light pollu- tion in South Africa; ongoing automated monitoring at sensi- tive locations

Table 7: Implementation Plan- Pillar 2

	specific ecological sensitivity					
Sutherland AstroPlay- PArk	Building an Astronomy- themed play- park de- signed to ed- ucate while having fun. Free for Sutherland residents, tourists pay.	DSTI TOURISM	DSTI Tourism	R500 000 (Not funded)	TBC	Provide tourism products that edu- cate about Astron- omy while provid- ing fun activities for families. Provides community facili- ties for Sutherland
Stargazing in- frastructure Consulting	Consult on required in- frastructure and require- ments for a stargazing offering, e.g., telescopes, binoculars, lighting	ASSA	-	R2 million (Not funded)	TBC	Increased access to specialist knowledge in set- ting up a small ob- serving offering
Cape Town Visitors Cen- tre	Complete and improve Cape Town Visitors Cen- tre	SAAO	DSTI	R1.5 million (Partly Funded)	2026	Cape Town Tour- ism and Northern Cape Tourism
Cape Town Site Upgrades	Restore and repair the historical Cape Town Observatory site and buildings	SAAO	DSTI	R20 million (Not funded)	TBC	Cape Town Tour- ism, National Her- itage
Cape Town Museum Up- grades	Improve the SAAO Mu- seum with new exhibits	SAAO	Tourism	R1.5million (Not funded)	TBC	Cape Town Tour- ism, National Her- itage
Sutherland Visitors Cen- tre	Up-date and revamp the centre and included new indoor and outdoor ex- hibits	SAAO + ap- pointed ex- perts	DSTI Tourism	R20 million (Not funded)	TBC	Sutherland tour- ism
Dedicated Re- mote Observ- ing Telescope	Installation of a dedicated outreach tel- escope able to perform online star- gazing from anywhere in the world	SAAO	DSTI	R2 million (Not funded)	TBC	Access to interac- tive live stargaz- ing from any- where in the country including science centres and schools
Astro-Tour- ism App	The creation of a South African As- tro-Tourism App with	SAAO	DSTI TOURISM	R3 million (Not funded)	TBC	Easy access to all information re- lated to Astron- omy in South Af- rica

	news,					
	events, at- tractions and					
Sutherland Guest Accom- modation	tips Setting up a Guest House at the SAAO in Sutherland	SAAO	TOURISM	R20 million (Not funded)	ТВС	Increased availa- bility for visitors to access the site and experience the night sky
Sutherland Restaurant	Setting up a restaurant at the SAAO in Sutherland	SAAO	TOURISM	R6 million (Not funded)	ТВС	Improve tourism offering at the SAAO
Sutherland Planetarium	Purchase and running of Sutherland Planetarium	SAAO	DSTI	R20 million (Not funded)	TBC	Improve tourism offering at the SAAO
Karoo High- land Route – Loxton Trans- formation Hub – Stargazing Deck	Building Deck at Art House in Loxton - a Community Based Transfor- mation Hub	Private Sec- tor	DSTI TOURISM	R155 000 (Not funded)	TBC	Create 4 perma- nent Jobs in- cludes Skills Training for 1 Welder Astro Training for 2 Site guides. Increase Tourism Activity
Boyden Ob- servatory & Science Cen- tre	Educa- tion/out- reach/mar- keting of as- tro-tourism opportuni- ties.	UFS ASSA Boyden Net- work	DSTI	TBD (Not funded)	TBC	Boyden is com- mitted to bringing a high standard of scientific educa- tion and exposure to the public and youth.
Naval Hill Planetarium	Educa- tion/out- reach/mar- keting of as- tro-tourism opportuni- ties.	UFS – Centre for Earth and Space. DSTI. DESTEA. Mangaung Municipality.	DSTI	TBD (Not funded)	TBC	A venue for and to showcase na- tional astrotourism opportunities. This establishment of- fers immersive digital experience from the smallest atomic particles to the largest cos- mological scales
Deelfontein Observatory – Vredefort Dome	Educa- tion/out- reach/mar- keting of as- tro-tourism opportunities	TOURISM WITS Municipality	DSTI	TBD (Not funded)	TBC	Be both a venue for and showcase national astrotour- ism opportunities.
Johannes- burg SAASTA Observatory	Educa- tion/out- reach/mar- keting of as- tro-tourism opportunities	SAASTA NRF	DSTI	TBD (Not funded)	Opera- tional	Be both a venue for and showcase national astrotour- ism opportunities.
Cederberg Observatory	Educa- tion/out- reach/mar- keting of as- tro-tourism opportunities	Cederberg Observatory	DSTI	TBD (Not funded)	Opera- tional	Be both a venue for and showcase national astrotour- ism opportunities.

Iziko Planetar-	Educa-	Dent of Arts	DSTI	TBD	Opera	Be both a venue
ium & Digital Dome	tion/out- reach/mar- keting of as- tro-tourism opportunities	Dept. of Arts & Culture, DSTI, NRF, UWC, UCT, CPUT		(Not funded)	Opera- tional	for and showcase national astrotour- ism opportunities.
Astro-Tour- ism Route De- velopment	Upgrading strategic roads and signage along the Ka- roo High- lands Route	NC DEDAT	TOURISM DSTI Dpt. of Road & Transport	TBD (Not funded)	2025- 2035	To improve ac- cessibility to As- tro-Tourism prod- ucts & offerings and improve the lives of local com- munities.
Feasibility study for the establishment of a National Science Museum	This project will assess the feasibility of establish- ing a Na- tional Sci- ence Mu- seum	DSTI	TOURISM	TBD (Not funded)	2024- 2026	Public engage- ment with the lat- est scientific and technological ad- vancements, Provide an invalu- able resource for students and teachers, Hands-on learning and exploration.
Rail Access Astro-Tour- ism	The luxury train service will operate as a unique, high-end travel option	Private Sec- tor	TOURISM	R2 million (Not funded)	TBD	Enhancing acces- sibility to astro- tourism areas, promote the broader develop- ment of the North- ern Cape as a leading sustaina- ble tourism desti- nation.
MeerKAT Na- tional Park Nuwe Begin development - Carnarvon	Farmhouse and farming complex de- veloped into an upmarket lodge with tented ac- commoda- tion, camping facilities, and private Ac- commoda- tion. An observa- tory with a 14-inch fixed telescope in a dome with Dobsonian telescopes and binocu- lars.	NRF-SARAO	TOURISM SANParks NC DEDAT DSTI SKAO Local and dis- trict municipal- ity	R20 million	TBD	Job creation: 40 people Sustainable ru- ral development opportunity for lo- cal communities: storytelling of In- digenous culture and astronomy profiled.

### PILLAR THREE: INCLUSIVE TOURISM GROWTH AND PARTNERSHIPS

Pillar Objectives: To strengthen South Africa's Astro-Tourism competitiveness through

deliberate collaboration efforts and destination development.

**Interventions:** Inclusive tourism value chain, effective marketing, Public Private Partnerships, tourism route development, data and analytics, events and festivals

SUPPORT STAKE-IMPLEMENT-ING YEAR IMPACT PROJECT LEAD STAKE-BUDGET PRO-JECT SCOPE HOLDER HOLDERS NAME Space Provide African Space-DSTI R1 million TBC SMME growth, Shop outlet for significant job shop Astron-(unfunded) creation. richer omyexperience for themed tourists, incrafts creased scientific awareness AstroMu-Promote African Space DSTI R300 000 TBC Growth of the sic and astronomyshop TOURISM astrotourism AstroArt inspired (unfunded) value chain, inmusic and creased scienart tific awareness ASSA DSTI твс Interna-ASSA will R2 million The accreditation tional Dark coordinate of IDAs across Sky Certithe accred-(unfunded) the country fication of itation of Parks /Resuitable serves government Parks for International Dark Sky Certification. Science Cen-DSTI TBC Astron-Installation R4 million Astronomy presomy corof a deditre Network ence in every sciners in cated as-(unfunded) ence centre Science reaching huntronomy Centre corner in dreds of thoueach of the sands of stuover 60 dents a year science centres in the country Astron-A large African Space DSTI R10 million TBC Reach tens of TOURomy Festiweek-long thousands of shop val Astronomy ISM (unfunded) learners, educafestival intors and memcorporating bers of the public public, school and educators' events TBC New As-A world-SAAO DSTI R3 mil-SAAO + apclass pointed experts tronomy lion

Table 8: Implementation Plan- Pillar 3

Planetar- ium Film The Cosmic Savannah Podcast	planetar- ium film highlight- ing the as- tronomy facilities and re- search in the country Improve and ex- pand The Cosmic Savannah Podcast	SAAO	DSTI	(unfunded) R300 000 (unfunded)	ТВС	Reach hundreds of thousands of members of the public globally
Cape Town Ob- servatory Virtual Tour	The crea- tion of a virtual tour for the Cape Town Na- tional Heritage Site	SAAO + appointed ex- perts	DSTI TOURISM	R1 million (unfunded)	TBC	Local and Global public
Dark Sky Certifica- tion of the MeerKAT National Park and Nuwe- begin as Dark Sky Places	Certified dark sky places aligned with inter- national pollution regula- tions to re- duce light pollution	SANParks	SARAO DSTI Dark Skies In- terna- tional DEDAT National Tourism SKAO Local and Dis- trict Mu- nicipality	R4 million	2025- 2030	Regulation on light pollution International dark sky certification
General As- sembly for the Interna- tional As- tronomical Union On 5-14 Au- gust 2024	Global As- tronomy community gathering in Cape Town	Office of As- tronomy for Development	DSTI	10.65 million	2023- 2024	Encourage growth and in- vestment in as- tronomy on the African Continent

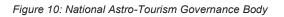
### **IMPLEMENTATION PROCESS**

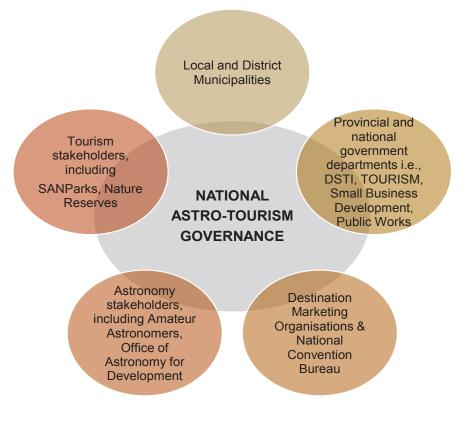
It is proposed that an Astro-Tourism Governance Body should be responsible to roll-out of the Implementation Plan and be led duly by the Department of Tourism and the Department of Science, Technology and Innovation until fully established and in operation. It is proposed that the chairing and secretariat function should be implemented and divided between the leading departments, at a rotational basis with the following proposed for the first three (3) years:

Year 1 (2023/24)	- Department of Science, Technology and Innovation (Chair) &
	Department of Tourism (Secretariat) (Pilot year)
Year 2- (2024/25)	- Department of Tourism (Chair) & DSTI (Secretariat)
Year 3 (2025/26)	- Northern Cape Department of Economic Development and Tourism (Chair) & Department of Tourism (Secretariat)

The roles and responsibilities of the Astro-Tourism Governance Body will include the following, but not limited to:

- to collaborate and coordinate relevant stakeholders, ensuring the objectives of the Implementation Plan are achieved across all the Pillars;
- Assess the list of initiatives and lobby at both private and public investors to provide funding for viable un-funded projects (request for proposals);
- Provide strategic support to the Northern Cape Province, as the identified pilot Astro-Tourism destination.





### **IMPLEMENTATION MILESTONES**

With regards to the proposed milestones to kick-start the Astro-Tourism Governance Body, along with a Terms of Reference is subsequently developed to realise the Astro-Tourism Strategic objectives and implementation. The Governance Body will ensure that the following milestones are achieved for the following MTEF Period.

Table 9: MTEF Period Target

	MTEF Period							
2023/24	2024/25	2025/26						
Implementation of the Astro-Tourism Strategy	Implementation of the Astro- Tourism Strategy	Implementation of the Astro- Tourism Strategy						

The following table illustrate the Annual and Quarterly Targets for the first implementation year (pilot phase) of the National Astro-Tourism Strategy.

Output Indi- cator	Annual Target 2023/24	Quarterly Targets				
Calor	2023/24	Q1	Q 2	Q3	Q4	
Implemen- tation of the Astro-Tour- ism Strat- egy- Pillar 1	Tourist Guide Training in Car- narvon	Quarterly Pro- gress Report on the implementa- tion of the Tourist Guide Training submitted.	Quarterly Pro- gress Report on the imple- mentation of Tourist Guide Training sub- mitted.	Quarterly Pro- gress Report on the implementa- tion of Tourist Guide Training submitted.	Quarterly Pro- gress Report on the implementa- tion of Tourist Guide Training submitted.	
Implemen- tation of the Astro-Tour- ism Strat- egy- Pillar 2	Monitor con- struction of SKA Carnarvon Ex- ploratorium Centre	Quarterly Pro- gress Report on the construction of Interpretation Centre submit- ted.	Quarterly Pro- gress Report on the con- struction of In- terpretation Centre sub- mitted.	Quarterly Pro- gress Report on the construction of Interpretation Centre submit- ted.	Quarterly Pro- gress Report on the consultation of Interpretation Centre submit- ted.	

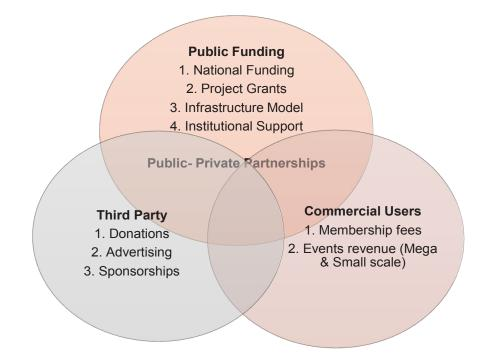
#### Table 10: Annual and Quarterly Milestones

#### STAATSKOERANT, 23 MEI 2025

Output Indi-	Annual Target	Quarterly Targets			
cator	2023/24	Q1	Q 2	Q3	Q4
	Wits Digital Dome	A newly re- furbished Dome and operational offices open to the pub- lic.	Report on the monitoring vis- itors' numbers and impact of the tourism of- fering	Report on the monitoring visi- tors' numbers and impact of the tourism of- fering	Report on the monitoring visi- tors' numbers and impact of the tourism of- fering
	SAAO Visitor Centre	A newly re- furbished CPT Visitor Centre open to the pub- lic.	Report on the monitoring vis- itors' numbers and impact of the tourism of- fering	Report on the monitoring visi- tors' numbers and impact of the tourism of- fering	Report on the monitoring visi- tors' numbers and impact of the tourism of- fering
	Monitor con- struction of Vredefort Dome Interpretation Centre	Quarterly Progress Report on the con- struction of Interpreta- tion Centre submitted.	Quarterly Pro- gress Report on the con- struction of In- terpretation Centre sub- mitted.	Preparations for official opening and operations	Official Launch of the Centre
Implemen- tation of the Astro-Tour- ism Strat- egy- Pillar 3	Establishment of the Astro- Tourism Gov- ernance Body	Existing Working Group initiate the institutional Ar- rangements, i.e. the Terms of Ref- erence, develop members criteria and determine roles and proce- dures for deci- sion-making.	Astro-Tourism Governance Body quarterly meeting and report on im- plementation of Astro-Tour- ism Strategy.	Astro-Tourism Governance Body quarterly meeting and re- port on imple- mentation of As- tro-Tourism Strategy.	Finalise the Terms of Refer- ence for inter- Departmental and stakeholder Governance Body Structure finalised.
	IAU – GA 2024	Conference Preparations and Marketing	Hosting of the IAU-GA Con- ference	Report of the state of Confer- ence and flag- ship projects	Monitoring and Follow-up of Conference and flagship pro- jects

## MODEL FOR MULTIPLE STREAMS OF FUNDING

Figure 11: Funding Model Options



The National Astro-Tourism Governance Body, will be responsible to review which funding models will be best suited for the implementation of the Strategy.

The lead departments, the Department of Science, Technology and Innovation and the Department of Tourism will have to leverage this inimitable niche market as a unique selling point to investors, both private and public and both domestic and international.

Co-funding of this Strategy is proposed for the Implementation Plan and combining investment from a variety of sources, such as related industry institutions, venture capitalists, and many more invest alongside the crowd to support great investors, donors, private funding, and government funding sources businesses.

Co-funding has been sought from other donors, private institutions or with the host government. Co-funding in this way is becoming an increasingly common and powerful model of investment. It gives investors access to a broad range of innovative high growth technology businesses with the added reassurance that they are investing alongside some of the South Africa's best investors.

# MONITORING AND EVALUATION

The successful implementation of the Astro-Tourism Strategy will be possible through proper monitoring and evaluation. The areas of tracking progress for growing the tourism niche market are: supply, economic development and transformation, demand followed by developing a gap analysis.

This could be done through the Astro-Tourism Governance Body to track progress and mitigate risk and challenges. These areas of M & E can also be investigated by the Research units from the Department of Tourism, the Department of Science, Technology and Innovation and the respective DMOs.

M & E OBJECTIVES	ACTIONS
1. Review of existing and potential Astro- Tourism products and related science tourism for planning and implementation purposes (supply).	<ul> <li>Conduct a comprehensive audit of Astro- Tourism products.</li> <li>Documentation and compilation of infor- mation.</li> </ul>
2. Assess the impact of Astro-Tourism products, to inform planning and imple- mentation of initiatives (economic devel- opment & transformation).	<ul> <li>Set appropriate measurable indicators and produce periodic reports on monitoring and evaluation.</li> </ul>
3. Visitor profile and experience, to inform planning regarding the needs and expec- tations of visitors (demand).	<ul> <li>Constant research and provide data supply on visitor profile and experience.</li> </ul>
4. Trends and best practices, for bench- marking and planning purposes (gap analysis).	<ul> <li>Regular research and data supply on current trends and best practices.</li> </ul>
5. Identifying roles and responsibilities from other government departments, enti- ties and provincial departments	<ul> <li>To establish a national oversight body, strengthen legislation and implementation</li> </ul>

Table 11: Monitoring and Evaluation Objectives and Proposed Action

# **ANNEXURES**

### **ANNEXURE A: International Astro-Tourism Products and Offerings**

Country	Facility	Overview	Local Relevance
United States of America There are over 350	JVLA Radio Telescope <sup>34</sup> – New Mexico	Daily visits; Student research support programmes; Summer schools.	Introduce summer school programmes
observatories and over 250 planetaria in the USA	McDonald Observatory <sup>35</sup> – Texas	Offers guided tours of selected research sites; Hosts special evening activity-based programmes; Star Party viewing; Constellation tours; School field trips. Offers 'Dark Sky experiences': 65 % of visitors to the national parks rated dark skies as 'very important or extremely important.' Aggressively markets tourism activities and celestial events through a calendar, tourist maps, brochures, and social me-	Introduce more activ- ities at local observa- tories
	Colorado Plateau Dark Sky Coopera- tive <sup>36</sup>	dia. "The Colorado Plateau Dark Sky Coop- erative empowers landscape-scale dark-sky conservation efforts and leads the way in protecting natural darkness as a precious resource in collaboration with local, state, and federal agencies, tribes, businesses, non-profits, educa- tional institutions, and community part- ners throughout the Colorado Plateau and beyond"	Collaboration be- tween government agencies, cultural or- ganisations, private enterprise, etc.
	Hayden Plan- etarium <sup>37</sup> – New York	Welcomes 5 million visitors per annum at an average \$23 per ticket for a 30-mi- nute show. 7 shows a day, Wednesday to Sunday	Capitalise on astro shows at planetaria
China	Five Hundred Metre Aper- ture Spherical Radio Tele- scope (FAST) <sup>38</sup> – Guizhou Province	FAST attracted nearly 3,8 million tour- ists in the first half of 2017. Hospitality facilities have grown in the neighbouring town, Pingtang, to accom- modate the number of visitors drawn to the telescope. Tourists are encouraged but not forced to store electronic devices such as mo- biles and digital cameras before enter- ing the buffer zone. However, because of the number of visitors, the interfer- ence caused by those devices that were brought into the area poses challenges	An example of in- tense astrotourism that opens hospitality opportunities

<sup>&</sup>lt;sup>34</sup> The Karl G. Jansky Very Large Array <u>https://public.nrao.edu/visit/very-large-array/</u>

scope

<sup>&</sup>lt;sup>35</sup> McDonald Observatory, University of Texas at Austin <u>https://mcdonaldobservatory.org</u>

<sup>&</sup>lt;sup>36</sup> Colorado Plateau Dark Sky Cooperative <u>https://cpdarkskies.org</u>

<sup>&</sup>lt;sup>37</sup> Hayden Planetarium visitor information <u>https://www.amnh.org/research/hayden-planetarium</u>

<sup>&</sup>lt;sup>38</sup> FAST on Wikipedia <u>https://en.wikipedia.org/wiki/Five-hundred-meter\_Aperture\_Spherical\_Tele-</u>

		for the scientists operating the tele- scope. <sup>39</sup>	
United Kingdom	Jodrell Bank Observatory <sup>40</sup> – Macclesfield	Open weekends; Annual festival; Telescope talks.	150,000 visitors per annum
	The Royal Observatory in Green- wich <sup>41</sup> - Lon- don	2.4 million visitors per annum; Observatory open daily 10h00 to 17h00 Planetarium shows, e.g.: Sat & Sun: Ted's Space Adventure School Holidays: Mon – Sat: The Sky Tonight Mon – Sat: Meet the neighbours	Example of the num- ber of visitors a facil- ity can host if it is managed for tourism, and properly mar- keted
European Astro- tourism Routes <sup>42</sup>	Sardinia, It- aly <sup>43</sup>	Stones, Stars and Paths: From Tradi- tion to Big Science. An itinerary that in- cludes visits to archaeology, astronomy & natural attractions. Includes a guided tour of Sardinia Radio Telescope. Also includes Neolithic sites (300-400 B.C.E.), and the Sardinia Miniature Park, which houses exhibits of celestial bodies, artificial satellites and launches, telescopes, etc.	Example of combin- ing archaeology, pal- aeontology, and as- trotourism into routes. Similar itiner- aries and packages can be developed in South Africa
	Italy - Tender, Marche Re- gion <sup>44</sup>	In and Over 7-day Tour - cultural tour including history, art, poetry, nature, and cuisine, as well as the stars and the skies. Includes visits to observatories.	Showcasing of indig- enous astronomy by local communities
	Spain - Va- lencia <sup>45</sup>	Hiking route featuring astronomy, palae- ontology, and archaeology; visit an as- tronomical observatory	Inland and rural tour- ism.
	Greece - Taxiarchis <sup>46</sup>	Thessaloniki Science Centre and the Technology Museum Noesis; the dark skies village of Taxiarchis for a stargaz- ing experience, etc.	Myths and Astron- omy Tour explores the magic and mys- tery of ancient and modern Greece. In- cludes
India:	Astro-stays Project - Him- alayas <sup>47</sup>	The Astro-stays Project in the remote areas of the Himalayas offers stargaz- ing activities combined with accommo- dation. The project has uplifted commu- nities, which were provided with skills training as well as telescopes and solar power panels.	The Astro-stay Pro- ject can be mirrored in South Africa for community upliftment
New Zealand	Aoraki Mac- kenzie Inter- national Dark Sky	Light pollution is strictly controlled, and is therefore limited.	Regulation of light pollution.

<sup>39</sup> Chen, S.: 'How noisy Chinese tourists may be drowning out alien signals at the world's biggest telescope.' South China Morning Post, 24 August, 2017 https://www.scmp.com/news/china/society/article/2107893/how-noisy-chinese-tourists-may-be-drowning-out-alien-signals <sup>40</sup> Jodrell Bank Observatory <u>https://www.jodrellbank.net/visit/</u>

- <sup>42</sup> European Astrotourism Routes http://www.euskyroute.eu
- <sup>43</sup> European Astrotourism Routes Sardinia, Italy <u>http://www.euskyroute.eu/wp-content/up-</u> loads/2015/06/03sardinia.pdf

<sup>&</sup>lt;sup>41</sup> The Royal Observatory in Greenwich <u>https://www.rmg.co.uk/plan-your-visit</u>

<sup>&</sup>lt;sup>44</sup> European Astrotourism Routes: Italy, Tender, Marche Region <u>http://www.euskyroute.eu/wp-con-</u> tent/uploads/2015/06/04tender.pdf

<sup>&</sup>lt;sup>45</sup> European Astrotourism Routes: Spain, Valencia http://www.euskyroute.eu/wp-content/uploads/2015/06/02valencia.pdf

<sup>&</sup>lt;sup>46</sup> European Astrotourism Routes: Greece, Taxiarchis <u>http://www.euskyroute.eu/wp-content/up-</u> loads/2015/06/07grecia.pdf

<sup>&</sup>lt;sup>47</sup> India Himalayas: Astrostays Project, <u>https://www.astrostays.com</u>

	Reserve <sup>48</sup> – South Island	Mount John Observatory <sup>49</sup> is situated within the Dark Sky Reserve, which of- fers magnificent views of the Southern Cross, the Magellanic Clouds, and the Milky Way. Activities include stargazing, astropho- tography, storytelling (mix of history, culture and stargazing). Sir Edmund Hillary Alpine Centre – Digi- tal Dome Planetarium <sup>50</sup> . Overnight facilities vary from hiking huts to backpackers to 5-star accommoda- tion.	
Australia	Western Aus- tralia - Coral Coast <sup>51</sup> and Golden Out- back <sup>52</sup> re- gions	Attractions include dark skies, astrotour- ism towns. astrophotography hotspots, specially chosen observation sites, local communities equipped with telescopes and binoculars for stargazing, etc.	Attractions adapted by region (elevation, landscape features, rainfall, etc.)
	Narrogin <sup>53</sup> Dark Sky town	"People now travel to see a dark night sky just as they travel to see other icons such as the Great Barrier Reef, the Am- azon Rainforest, or Antarctica. A dark night sky has become a rarity and can- not be seen everywhere" ~ Narrogin Tourism Strategy 2019. <sup>54</sup>	Niche tourism devel- opment

<sup>49</sup> New Zealand: Mount John Observatory <u>https://mackenzienz.com/scenic-highlights/mountjohn/</u>

<sup>52</sup> Australia - Golden Outback (Astrotourism WA) <u>https://www.australiasgoldenoutback.com/busi-</u> ness/attractions/astrotourism-wa-stargazing-western-australia

<sup>&</sup>lt;sup>48</sup> New Zealand: Aoraki Mackenzie International Dark Sky Reserve <u>https://mackenzienz.com/sce-</u> nic-highlights/dark-sky-reserve/

<sup>&</sup>lt;sup>50</sup> New Zealand: Sir Edmund Hillary Alpine Centre – Digital Dome Planetarium https://www.myguidechristchurch.com/things-to-do/sir-edmund-hillary-centre-planetarium <sup>51</sup> Australia - Coral Coast (Astrotourism WA) <u>https://www.australiascoralcoast.com/busi-</u> ness/tours/astrotourism-wa

<sup>&</sup>lt;sup>53</sup> Australia - 'Dark night sky an asset for Narrogin' <u>https://www.narrogin.wa.gov.au/news/dark-</u> night-sky-an-asset-for-narrogin/10718

<sup>&</sup>lt;sup>54</sup> Australia - Narrogin Tourism Strategy 2019 <u>https://www.narrogin.wa.gov.au/Profiles/narrogin/As-sets/ClientData/191013\_Narrogin\_Tourism\_Strategy\_Final\_Draft\_SG\_editspdf.pdf</u>

## ANNEXURE B: Astro-Tourism Products and Offerings on the African Continent

Country	Facility	Overview	Local Relevance
Egypt	Sharm El Sheikh⁵⁵	Camel rides to Bedouin tents with guided stargazing experiences	Example of an authentic ex- perience hosted by indige- nous people
Morocco	Fez	University of al-Qarawiyyin <sup>56</sup> - said to be the oldest University in existence. Obser- vatory, museum, library, etc.	
	Fez (rural)	Stargazing Hotel SaharaSky <sup>57</sup> – the first private observatory attached to a hotel and restaurant in North Africa.	Example of a private-sector project built on astrotourism
		The 500m <sup>2</sup> observation area on the roof of the hotel provides 360° views of the sky.	
		Stargazing with professional guides equipped with state-of-the-art GPS tele- scopes of up to 400mm aperture, and with specialised telescopes for astropho- tography.	
		"In our hotel the sky is not limited to night time. In our inventory, we have a special telescope and a special pair of binoculars for safe Sun observation."	
		Marketing of the hotel emphasises that constellations of the southern hemi- sphere that are out of range from central or northern Europe are visible from Fez; and that the area averages 300 days of clear, cloudless skies in total absence of light pollution.	
	Marrakech	Observatoire Astronomie Centre Culturel Atlas Golf Marrakech <sup>58</sup> - one of the world's largest privately-owned observa- tories, offers individuals, groups, compa- nies and schools' access to improving stargazing skills.	
		Public Observations are held on Fridays.	
		Hosts the Marrakesh Astronomy Festival	
	Casablanca, Mar- rakesh, Rabat and Oujda	Universities Offer Graduate Programmes in Space Sciences	
Kenya	Nairobi	Travelling Telescope,59 a social enter-	
		prise led by Susan Murabana, provides	

<sup>&</sup>lt;sup>55</sup> Morocco, Sharm El Sheikh. Stargazing, Bedouin evening <u>https://sharmersexcursions.com/excursions/sharm-el-sheihk/star-gazing/</u>

<sup>&</sup>lt;sup>56</sup> Morocco, Fez: University of al-Qarawiyyin <u>https://en.wikipedia.org/wiki/University\_of\_al-Qarawiy-yin</u>

<sup>&</sup>lt;sup>57</sup> Morocco, Fez: Stargazing Hotel SaharaSky <u>http://www.saharasky.net/hotel/index.php</u>

<sup>&</sup>lt;sup>58</sup> Morocco: Observatoire Astronomie Centre Culturel Atlas Golf Marrakech <u>https://www.atlasgolf-marrakech.com/en/cultural-center/observatory/</u>

<sup>&</sup>lt;sup>59</sup> Kenya: Travelling Telescope <u>https://travellingtelescope.co.uk/about/</u>

		access to astronomy for school goers and tourists. <i>The Bamboo Tree Planetarium</i> <sup>60</sup> in Nai- robi offers 3 different shows appealing to scientists, visitors and children. Funding for the organisation is provided by donors	
Namibia	Range of experi- ences: <sup>61</sup>	Gamsberg Observatory, NamibRand Na- ture Reserve, Sossusvlei Desert Lodge, Hakos Guest Farm, Tivoli Astrofarm, HESS <i>Namibia Tourism: Exploring Namibia's</i> <i>Starry Skies</i> <sup>62</sup> – Dark skies, astrophotog- raphy, stargazing, etc.	Develop tour packages that incorporate astrotourism
	Sossusvlei - &Be- yond Group	High end lodges such as &Beyond Sous- susvlei <sup>63</sup> offer stargazing experiences with knowledgeable astronomers. "&Beyond Sossusvlei Private Desert Re- serve neighbours Africa's only Interna- tional Dark Sky Reserve"	Encourage private lodges to create astrotourism products
Botswana	Central Kalahari Game Reserve, Nxai Pan, Makgadikgadi Pan.	Various lodges and safari operators offer accommodation options under the stars: "One of the highlights of a safari for most visitors is to view our Southern constella- tions free from the light pollution of big cit- ies" "Probably the best locations for star watching are the Kalahari parks – Central Kalahari Game Reserve, Nxai Pan and	Botswana is constrained by shortages of trained guides and appropriate equipment
		Makgadikgadi Pan. The flat horizons here make for an amazing field of view. The best time of year is our dry season, when skies are usually cloudless (May – October)" - Khaki & Dust Safaris <sup>64</sup>	

https://digitalcommons.olivet.edu/pence\_boyce/12

<sup>&</sup>lt;sup>60</sup> Kenya, Nairobi: Bamboo Tree Planetarium <u>https://africanplanetarium.org/bamboo-tree-planetar-</u> ium-2/

<sup>&</sup>lt;sup>61</sup> Stone, Chris, "Prospects of an Astrotourism Site in Namibia" (2019). Pence-Boyce STEM Student Scholarship. 12.

<sup>&</sup>lt;sup>62</sup> Namibia Tourism: Exploring Namibia's Starry Skies <u>https://namibiatourism.com.na/blog/Exploring-</u> Namibia-s-Starry-Skies

<sup>&</sup>lt;sup>63</sup> Namibia: & Beyond Soussusvlei <u>https://www.andbeyond.com/experiences/africa/namibia/sos-</u> susvlei-desert/stargazing/ 64 Botswana: Khaki & Dust Safaris https://khakianddustsafaris.com/activities/star-gazing/

## **ANNEXURE C: Astro-Tourism Offerings & Products in South Africa**

Establishment Name	Town	Province/Country	Attraction Type
Aligeo Hotel	Sterkspruit	Eastern Cape	Hotel
@Nieu-Bethesda	Nieu-Bethesda	Eastern Cape	Info Hub
BON Hotel Bloemfontein Central	Bloemfontein	Free State	Hotel
Central University of Technology	Bloemfontein	Free State	University
University of the Free State	Bloemfontein	Free state	University
Kibiti Tours	Ficksburg	Free state	Tour operator
Boyden Observatory	Bloemfontein	Free state	Planetarium
Naval Hill Planetarium	Bloemfontein	Free state	Planetarium
Deelfontein Observatory	Vredefort Dome	Free state	Observatory
Wits Planetarium	Johannesburg	Gauteng	Planetarium
Firelight Tours & Safaris	Randburg	Gauteng	Tour operator
Aahaah Shuttle & Tours	Soweto	Gauteng	Tour operator
Alpine Attitude Boutique Hotel	Menlo Park, Preto- ria	Gauteng	Boutique Hotel
Hartebeeshoek	Magaliesberg	Gauteng	Radio Telescope
Johannesburg Planetarium	Johannesburg	Gauteng	Planetarium
Museum of Science & Technology	Pretoria	Gauteng	Inflatable planetarium
SAASTA Observatory	Observatory	Gauteng	Observatory
Antbear Lodge	Drakensberg	KwaZulu Natal	Lodge
Berg Adventures	Estcourt	KwaZulu Natal	Tourist guide
ANEW Resort Ingeli Forest	Kokstad	KwaZulu Natal	Resort
Tugela River Lodge	Winterton	KwaZulu Natal	Lodge
Ardmore Guest Farm	Winterton	KwaZulu Natal	Guest farm
ATKV-Natalia	Illovo Beach	KwaZulu Natal	Resort
ATKV- Drakensville	Jagersrust	KwaZulu Natal	Resort
Nongoma CTO For All	Nongoma	KwaZulu Natal	Community tourism
Isizulu Science Centre	Richards Bay	KwaZulu Natal	Inflatable planetarium
Leobo Lodge	Vaalwater	Limpopo	Lodge
Waterberg cottages	Waterberg a	Limpopo	Accommodation
Oliphants camp SANPARKS	KNP	Limpopo	Rest camp
Bateleur Enterprises	Modimolle	Limpopo	Nature reserve
ATKV Klein-Kariba Holiday Resort	Bela-Bela	Limpopo	Resort
Abelana Guest Farm	Phalaborwa	Limpopo	Guest farm
Ants Nest	Waterberg	Limpopo	Game lodge
Vele villa Lodge	Thohoyandou	Limpopo	Guest lodge
Celestial Events SA	Mbombela	Mpumalanga	Events & training
Extreme Adventure Camp	Hazyview	Mpumalanga	Adventure company
Ramandire Bed and Breakfast	Emalahleni	Mpumalanga	B&B
OTJ Pride Guesthouse	Hazyview	Mpumalanga	Guest house
!xaus lodge	!xaus lodge	Northern Cape	Dark sky sanctuary
Tutwa Lodge	Augrabies	Northern Cape	Lodge
Sutherland Planetarium	Sutherland	Northern Cape	Planetarium
Victoria West Tourism	Loxton	Northern Cape	Tourism association
Die Peperboom B&B	Victoria West	Northern Cape	B&B
Blesfontein Guest Farm	Sutherland	Northern Cape	Guest farm
Bushwhacked Outdoor Adventures	Kotzeshoop	Northern Cape	Adventure company
Wickens Guesthouse	Pofadder	Northern Cape	Guest house
Khoisan Karoo Conservancy	Hanover	Northern Cape	Guest farm
Jakhalsdans	Loxton	Northern Cape	Guest farm
Victoria West Tours (Pty) Ltd	Victoria West	Northern Cape	Tourist guide
Siyanda ZF Mcawu Tour Operator (Pty)Ltd	Upington	Northern Cape	Tour operator
Astrotourism Africa	Sutherland	Northern Cape	Accommodation & tours
andbeyond (Namibia)	Sossusvlei	Nambia	Lodge
H.E.S.S.	Windhoek	Nambia	Telescope
Savute Elephant Lodge	Savuti	Botswana	Lodge
	North-West Pretoria	Gauteng	Nature Reserve