

DEPARTMENT OF WATER AND SANITATION

NO. 1097

12 OCTOBER 2018

**NATIONAL WATER ACT, 1998
(ACT NO.36 OF 1998)****RESERVE DETERMINATION OF WATER RESOURCES FOR THE MVOTI TO
UMZIMKULU CATCHMENTS**

I, Deborah Mochotlhi, in my capacity as the Acting Director-General of the Department of Water and Sanitation, having complied with section 13 of the National Water Act, (Act No. 36 of 1998) ("the Act") and Regulation 3 of the Regulations for the establishment of Water Resource Classification System (No. R. 810 Government Gazette No. 33541, 17 September 2010), and duly authorised in terms of sections 16(1) and 63(1)(a) of the Act, after having complied with section 16(2) and (3) of the Act, hereby publish the Reserve determination of water resources for the catchments of the Mvoti to Umzimkhulu Catchments.



MS. DEBORAH MOCHOTLHI
ACTING DIRECTOR-GENERAL
DATE: 02/09/2018

RESERVE DETERMINATION OF WATER RESOURCES FOR THE CATCHMENTS OF THE MVOTI TO UMZIMKULU IN TERMS OF SECTION 16(1) AND (2) OF THE NATIONAL WATER ACT, 1998 (ACT NO. 36 OF 1998)

SCHEDULE

1. DESCRIPTION OF WATER RESOURCE

1.1 The Reserve has been determined for all or part of the water resource within the catchments of the Mvoti to Umzimkulu as set out below:

Water Management Area:	Mvoti to Umzimkulu
Catchment:	U Primary Catchment
Drainage areas:	Secondary drainage areas T40 (Mtamvuna) and T52 (Umzimkulu)
River(s):	Major rivers include the Mvoti, uMngeni, uMkhomazi, Umzimkulu and Mtamvuna river systems
Estuarie(s):	Umkomaas and Mvoti

1.2 The Minister has in terms of section 12 of the National Water Act, 1998 (Act No.36 of 1998) ("the Act"), prescribed a system for classifying water resources by issuing Government Notice No. R. 810, published in *Government Gazette* No. 33541 dated 17 September 2010. In terms of section 16(1) of the Act, the Minister must, as soon as reasonably practicable after the class of all or part of a water resource has been determined, by Notice in the *Gazette*, determine the reserve for all or part of that water resource.

2. The Minister, in terms of section 16(3) of the Act, proposes, for the purpose of section 16(1) of the Act, the following Reserves for the catchments of Mvoti to Umzimkulu.

3. PROPOSED RESERVE DETERMINATION AS REQUIRED IN TERMS OF SECTION 16 (1) AND (2).

A summary of the quantity component for the River which include the EWR and the BHN in terms of section 16 (1) for the Mvoti to Umzimkhulu catchments is set out in Table 1.1-1-118.

A summary of the quality component for the River at EWR sites in terms of section 16 (1) for the Mvoti to Umzimkhulu catchments is set out in Table 2.1-2.12.

A summary of the BHN Reserve is set out in Table 3.2.

A summary of the groundwater contribution to the Reserve for Water Quantity & Quality in terms of section 16 (1) for the Mvoti to Umzimkhulu is set out in Table 4.1-4.3.

A summary of the EWR in terms of section 16 (1) for the Mvoti and uMkomazi estuaries is set out in Table 5.1-5.3.

A summary of wetlands Reserve assessment is set out in Table 6.1-6.4.

The Reserve will apply from the date signed off as determined in terms of Section 16(1) of the National Water Act, 1998, unless otherwise specified by the Minister.

ACRONYMS AND DEFINITIONS

Acronyms

BHN	Basic Human Needs
EcoSpecs	Ecological Specifications
EIS	Ecological Importance and Sensitivity
EWR	Ecological Water Requirement
GRAII	Groundwater Resource Assessment Phase II
GRDM	Groundwater Reserve Determination Methodology
GRUs	Groundwater Resource Units
IUA	Integrated unit of analysis
MAR	Mean Annual Runoff
MCM	Million Cubic Metres
nMAR	Natural Mean Annual Runoff
pMAR	Present Mean Annual Runoff
PES	Present Ecological Status
REC	Recommended Ecological Category
SQ	Sub-quatarnary
TEC	Target Ecological Category
TPCs	Thresholds of Potential Concern

Definitions

Baseflow is a sustained low flow in rivers during dry or fair weather conditions, but not necessarily all contributed by groundwater; includes contribution from delayed interflow and groundwater discharge.

EWR refers to the flow patterns (magnitude, timing and duration) and water quality needed to maintain a riverine ecosystem in a particular condition.

Recharge the addition of water to the zone of saturation, either by downward percolation of precipitation or surface water and/ or the lateral migration of groundwater from adjacent aquifers.

Reserve the quantity and quality of the water required to satisfy the basic human needs by securing a basic water supply and to protect the aquatic ecosystem in order to secure ecologically sustainable development and use of the relevant water resource.

PROPOSED RESERVE FOR WATER RESOURCES AS REQUIRED IN TERMS OF SECTION 16(1) AND (2) OF THE NATIONAL WATER ACT, 1998

The Reserve consists of two parts – the BHN Reserve and the Ecological Reserve (ER). The BHN Reserve provides for the essential needs of individuals served by the water resource in question and includes water for drinking, food preparation and for personal hygiene. The ER relates to the water required to protect the aquatic ecosystems of the water resource. The Reserve refers to both the **quantity** and **quality** of the water in the resource, and will vary depending on the class of the resource (Class I, II and III).

1. SURFACE WATER QUANTITY COMPONENT FOR RIVERS AT SELECTED EWR SITES

Table 1.1: Summary of EWR sites

RU	Biophysical node and EWR site	River	Target EC	nMAR (MCM)	Low EWR flows (%nMAR)	Total EWR flows (%nMAR)	Sept*		Feb*	
							(m ³ /s)		(m ³ /s)	
							90%**	60%**	90%**	60%**
MRU MT B	T40E-05601 Mt_R_EWR1	Mtamvuna	C	79.22	19.1	32.1	0.332	0.525	1.157	1.606
uMKHOMAZI (U1): IUA U1-2										
MRU uMKHOMAZI B.3	U10E-04380 Mk_I_EWR1	uMkhomazi	C	683.17	18.1	27.2	0.890	1.458	4.130	5.542
uMKHOMAZI (U1): IUA U1-3										
MRU uMKHOMAZI C	U10J-04679 Mk_I_EWR2	uMkhomazi	B	890.91	14.2	35.8	1.551	2.869	5.991	10.488
uMKHOMAZI (U1): IUA U1-4										
MRU uMKHOMAZI D	U10M-04746 Mk_I_EWR3	uMkhomazi	C	1068.6	21.2	31.1	1.532	2.203	5.589	7.668
uMNGENI (U2): IUA U2-1										
MRU uMnA	U20A-04253 Mg_R_EWR1	uMngeni	C/D	79.22	10.1	21.7	0.016	0.098	0.179	0.327
uMNGENI (U2): IUA U2-2										
M KAR C	U20E-04170 Mg_R_EWR3	uMngeni	B	70.11	27.3	43.5	0.032	0.245	0.203	0.758
MRU uMnB	U20E-04243 Mg_I_EWR2	uMngeni	C	228.19	14.7	20	0.460	0.810	0.450	0.990
uMNGENI (U2): IUA U2-5										
MRU uMn D	U20L-04435 Mg_I_EWR5	uMngeni	D	583.66	21.2	24.3	0.856	2.017	1.655	2.477
MVOTI (U4): IUA U4-1 & U4-2										
MRU HEYNS A	U40B-03770 Mv_I_EWR1	Mvoti	C	17.36	18.2	27.9	0.030	0.037	0.067	0.093
MVOTI (U4): IUA U4-3										
MRU MVOTI C	U40H-04064 Mv_I_EWR2	Mvoti	C	273.96	14.4	21.2	0.174	0.402	0.622	1.336
LOVU (U7): IUA U7-1										
MRU LOVU D	U40H-04064 Lo_R_EWR1	Lovu	B/C	87.76	22.8	37.9	0.142	0.189	0.359	0.533

*September is also considered as a stress month since the other water users (i.e. irrigators etc.) demand on water increases after winter and is thus in competition for water with the ecology. *February was selected as the month of observation due to it typifying a wet month of the year.

** Percentage points on the monthly flow frequency distribution continuum at the nodes, expressed as the percentage of the months (90% and 60%) that the flow should equal or exceed the indicated minimum values.

MTAMVUNA (T4): IUA T4-1

IUA T4-1 - MTAMVUNA RIVER CATCHMENT



Table 1.2: IUA T4-1

RU	SQ	River	PES	REC	TEC
IUA T4-1					
RU MT1	T40A-05450	Mafadobo	B	B	B
	T40A-05487	Goxe	B/C	B	B
	T40C-05510	Mtamvuna	B/C	B	B
RU MT2	T40C-05530	Mtamvuna	B	B	B
	T40C-05566	Ludeke	B	B	B
	T40C-05589	KuNtiamvukazi	B	B	B
	T40C-05600	Ludeke	B	B	B
MRU MT B	T40C-05520	Mtamvuna	B/C	B/C	B/C
	T40D-05537	Mtamvuna	B	B	B
	T40D-05584	Mtamvuna	B	B	B
	T40D-05707	Mtamvuna	C	C	C
	T40E-05601	Mtamvuna	C	C	C
	Mt_R_EWR1	Mtamvuna	C	C	C
RU MT3	T40B-05337	Weza	C	C	C
	T40D-05615	Tungwana	B	B	B
	T40D-05643	Gwala	B	B	B
	T40D-05683	Ntelekweni	B/C	B/C	B/C
	T40D-05719	Londobezi	B	B	B
	T40E-05767	Hlolweni	B/C	B	B

Table 1.3: RU MT1

REC (EWR)	nMAR (MCM)	pMAR (MCM)	Low EWR flows (MCM)	LowEWR flows (%nMAR)	Total EWR flows (MCM)	Total EWR (%nMAR)	Sep (m ³ /s)		Feb(m ³ /s)	
							90%	60%	90%	60%
T40A-05450										
B	27.6	26.2	7.34	26.60	10.102	36.60	0.124	0.207	0.159	0.268
T40A-05487										
B	30.0	28.4	7.76	25.9	10.76	35.9	0.144	0.303	0.373	1.464
T40C-05510*										
B	65	61.25	n/a	n/a	27.78	43	0.264	0.126	0.052	0.033

*Extrapolated from Mt_R_EWR1 (C REC).

Table 1.4: RU MT2

REC (EWR)	nMAR (MCM)	pMAR (MCM)	LowEWR flows (MCM)	Low EWR flows (%nMAR)	TotalEWR flows (MCM)	Total EWR (%nMAR)	Sep(m ³ /s)		Feb(m ³ /s)	
							90%	60%	90%	60%
T40C-05566										
B	28.7	28.1	7.56	26.3	10.41	36.2	0.094	0.129	0.213	0.259
T40C-05589										
B	12.2	11.9	3.55	29.1	4.78	39.1	0.049	0.054	0.073	0.116
T40C-05600										
B	14.1	13.6	4.181	29.7	5.57	39.5	0.025	0.038	0.078	0.129
T40C-05530*										
B	95.8	91.46	n/a	n/a	40.9	42.65	0.178	0.060	0.043	0.020

*Extrapolated from Mt_R_EWR1 (C REC).

Table 1.5: MRU MT B WITH MT_R_EWR1

EWR	TEC (REC)	nMAR (MCM)	pMAR (MCM)	Low EWR flows (MCM)	Low EWR flows (%nMAR)	Total EWR flows (MCM)	Total EWR (%nMAR)	Sep(m ³ /s)		Feb(m ³ /s)	
								90%	70%	90%	70%
MT_R_EWR1 (T40E-05601)	C	79.22	60.46	44.43	19.1	74.76	32.1	0.33	0.53	1.16	1.61

Table 1.6: RU MT3

REC (EWR)	nMAR (MCM)	pMAR (MCM)	Low EWR flows (MCM)	LowEWR flows (%nMAR)	Total EWR flows (MCM)	Total EWR (%nMAR)	Sep(m ³ /s)		Feb(m ³ /s)	
							90%	60%	90%	60%
T40B-05337										
C	74.40	52.60	13.94	18.70	20.37	27.40	0.1	0.12	0.29	0.5
T40D-05615										
B	2.2	2.0	0.65	29.30	0.90	40.40	0.007	0.011	0.013	0.02
T40D-05643										
B	5.6	5.3	1.55	27.70	2.17	38.70	0.024	0.029	0.027	0.039
T40D-05683										
B/C	8.9	8.6	2.04	22.90	2.94	33.00	0.035	0.040	0.031	0.048
T40D-05719										
B	4.6	4.5	1.23	26.70	1.75	37.90	0.020	0.025	0.031	0.041
T40E-05767										
B	22.5	22.3	5.306	23.5	8.117	36	0.055	0.115	0.095	0.148

MTAMVUNA (T4): IUA T4 SC

IUA T4-SC - SOUTHERN COASTAL ZONE IN T4



Table 1.7: IUA T4 SC

RU	SQ	River	PES	REC	TEC
RU SC1	T40F-05666	Mbizana	B	B	B
RU SC2	T40G-05616	Vungu	B/C	B	B

Table 1.8: RU SC2 (T40G-05616)

REC (EWR)	nMAR (MCM)	pMAR (MCM)	Low EWR flows (MCM)	Low EWR flows (%nMAR)	Total EWR flows (MCM)	Total EWR (%nMAR)	Sep(m ³ /s)		Feb(m ³ /s)	
							90%	60%	90%	60%
T40G-05616										
B	23.2	23.1	5.046	21.8	7.92	34.2	0.37	0.79	0.37	1.46

UMZIMKULU (T5): IUA T5-1

IUA T5-1 - UPPER UMZIMKULU MOUNTAIN ZONE



Table 1.9: IUA T5-1

RU	SQ	River	PES	REC	TEC
RU Mz1	T51A-04431	Mzimkhulu	B	B	B
	T51B-04421	Mzimkhulu	B	B	B
RU Mz2	T51A-04522	Mzimude	B	B	B
	T51A-04608		B	B	B
	T51A-04551	Mzimude	B/C	B	B
Ru Mz7	T51G-04669	Ndawana	B	B	B
	T51G-04751		B	B	B
RU Mz3	T51D-04404	Pholela	B	B	B
RU Mz5	T51F-04566	Boesmans	A	A	A
	T51F-04611	Ngwangwane	A	A	A

Table 1.10: RU Mz1

REC (EWR)	nMAR (MCM)	pMAR (MCM)	Low EWR flows (MCM)	Low EWR flows (%nMAR)	Total EWR flows (MCM)	Total EWR (%nMAR)	Sep(m ³ /s)		Feb(m ³ /s)		
							90%	60%	90%	60%	
T51B-04421											
B	246.2	224.3	37.34	15.2	65.33	26.5	0.051	0.091	1.233	2.176	
T51A-04522											
B	43.2	40.8	6.09	14.4	11.2	25.9	0.018	0.022	0.248	0.409	
T51A-04608											
B	1.6	1.5	0.24	15.5	0.41	26.0	0.0	0.0	0.003	0.007	
T51A-04551											
B	58.8	54.3	10.08	17.1	17.07	29	0.014	0.033	0.284	0.588	
T51G-04751											
B	3.0	2.5	0.48	15.9	0.8	26.6	0.0	0.0	0.007	0.014	

UMZIMKULU (T5): IUA T5-2

IUA T5-2 - Middle Umzimkulu and Mzimkulwana Tributary

Table 1.11: IUA T5-2



Table 1.12

RU	SQ	River	PES	REC	TEC
MRU MzA	T51C-04606		C	C	C
	MzEWR2i	Mzimkhulu	B	B	B
	T51C-04760	Mzimkhulu	MzEWRi		
RU Mz4	T51D-04460	Pholelana	D/E	D	D/E
	T51E-04536		C	C	C
	T51E-04478	Pholela	MzEWR9r		
	MzEWR9r	Pholela	B/C	B/C	B/C
RU Mz5	T51F-04566	Boesmans	A	A	A
	T51F-04611	Ngwangwan	A	A	A

RU	SQ	River	PES	REC	TEC	
Ru Mz6	T51F-04674		C	C	C	
	T51F-04605	Ngwangwane	MzEWR8r			
	MzEWR8r	Ngwangwane	C	C	C	
	T51G-04722	Ndawana	C	C	C	
	T51J-04747	Ngwangwane	MzEWR8r			
	T51J-04844	Ngwangwane	MzEWR8r			
Ru Mz8	T51H-04828	Gungununu	A/B	A/B	A/B	
	T51H-04846	Lubhukwini	A	A	A	
	T51H-04808	Gungununu	B	B	B	
Ru Mz9	T51H-04913	Nonginqa	B/C	B/C	B/C	
	T51H-04923	Malenge	B/C	B	B	
	T51H-04884	Gungununu	B/C	B/C	B/C	
	T51H-04908	Gungununu	B/C	B/C	B/C	
MRU MzB	MzEWR3i	Mzimkhulu	C	B	B	
	T52C-04960	Mzimkhulu	B	B	B	
	T52D-04948	Mzimkhulu	C	B	B	
	T52D-05137	Mzimkhulu	B	B	B	
Ru Mz10	T52B-04947	Cabane	B	B	B	
Ru Mz11	T52C-04880		C	C	C	
	T52D-05024	Ncalu	B/C	B	B	
	T52D-05061	Mgodi	B/C	B	B	
Ru Mz12	T52E-05053	Upper Bisi	B/C	B	B	
	T52F-05104	Little Bisi	C	C	C	
	T52F-05190	Mbumba	B/C	B/C	B/C	
	T52F-05139	Little Bisi	B	B	B	
	T52G-05226	uMbumbane	B/C	B/C	B/C	
	T52G-05171	Bisi	B	B	B	
	T52H-05244	Mahobe	B/C	B/C	B/C	
	MzEWR14r	Bisi	B/C	B/C	B/C	
	MRU Mz D	T52K-05353	Mzimkhulwana	MzEWR17i		
		T52K-05475	Nkondwana	B/C	B/C	B/C
MzEWR17i		Mzimkhulwana	B	B	B	

Table 1.13: MRU MzA WITH MZEWR2i

EWR	TEC (REC)	nMAR (MCM)	pMAR (MCM)	Low EWR flows (MCM)	Low EWR flows (%nMAR)	Total EWR flows (MCM)	Total EWR (%nMAR)	Sep(m ³ /s)		Feb(m ³ /s)	
								90%	70%	90%	70%
MRU MzA MZEWR2i	B	260.8	190.5	32.6	21.5	64.1	24.6	0.329	0.84	1.911	5.317

Table 1.14: RU Mz4

EWR	nMAR (MCM)	pMAR (MCM)	Low EWR flows (MCM)	Low EWR flows (%nMAR)	Total EWR flows (MCM)	Total EWR (%nMAR)	Sep(m ³ /s)		Feb(m ³ /s)	
							90%	60%	90%	60%
T51E-04536										
C	8.6	6.8	1.31	15.1	1.98	22.9	0.003	0.010	0.014	0.045
MzEWR9r										
B/C	110.3	90	20.7	18.7	31.3	28.4	0.289	0.706	1.1	3.052

Table 1.15: Mz6

REC (EWR)	nMAR (MCM)	pMAR (MCM)	Low EWR flows (MCM)	Low EWR flows (%nMAR)	Total EWR flows (MCM)	Total EWR (%nMAR)	Sep(m ³ /s)		Feb(m ³ /s)	
							90%	60%	90%	60%
T51F-04674										
C	2.8	1.7	0.23	8.1	0.49	17.1	0.0	0.0	0.004	0.008
T51F-04621(MzEWR8r)										
C	116.7	102.3	13.6	11.7	25	21.4	0.16	0.371	1.052	2.206
T40G-04722										
C	91.1	81.3	11.27	12.4	20.66	22.7	0.008	0.008	0.248	0.54

Table 1.16: RU Mz9

REC (EWR)	nMAR (MCM)	pMAR (MCM)	Low EWR flows (MCM)	Low EWR flows (%nMAR)	Total EWR flows (MCM)	Total EWR (%nMAR)	Sep(m ³ /s)		Feb(m ³ /s)	
							90%	60%	90%	60%
T51H-04913										
B/C	16.7	13.3	2.4	14.6	4.06	24.3	0.008	0.019	0.043	0.090
T51H-04923 and MRU MzB MZEWR3i										
B	27.2	24.3	30.13	11.5	5.72	21.1	0.000	0.009	0.106	0.174
B	870.5	777.8	172.9	19.9	199.8	23	0.633	1.69	3.308	9.747

Table 1.17: RU Mz11

REC (EWR)	nMAR (MCM)	pMAR (MCM)	Low EWR flows (MCM)	Low EWR flows (%nMAR)	Total EWR flows (MCM)	Total EWR (%nMAR)	Sep(m ³ /s)		Feb(m ³ /s)	
							90%	60%	90%	60%
T52C-04880										
C	12.6	7.0	1.46	11.5	2.65	20.9	0.008	0.017	0.023	0.054
T52D-05024										
B	4.4	2.7	0.52	11.7	1.09	24.4	0.004	0.011	0.008	0.014
T52C-05061										
B	5.4	3.4	0.61	11.2	1.3	23.9	0.007	0.014	0.011	0.016

Table 1.18: RU Mz12

EWR	TEC (REC)	nMAR (MCM)	pMAR (MCM)	Low EWR flows (MCM)	Low EWR flows (%nMAR)	Total EWR flows (MCM)	Total EWR (%nMAR)	Sep(m ³ /s)		Feb(m ³ /s)	
								90%	70%	90%	70%
RU Mz12 MZEWR14i	PES B/C	194.6	160.9	60.7	31.2	83.3	42.8	Not available			
T52E-05053	B/C	55.5	43.71	9.33	16.8	14.2	25.6	0.035	0.096	0.137	0.259
T52F-05104	C	34.3	22.8	5.41	15.8	8.46	24.7	0.033	0.062	0.117	0.197
T52F-05190	B/C	47.3	35.2	9.38	19.8	13.9	29.4	0.041	0.092	0.152	0.259
T52F-05139	B	96.1	71.8	21.98	22.9	31.72	33	0.144	0.164	0.497	0.898
T52G-05226	B/C	19.2	16.9	3.32	17.3	5.16	26.9	0.026	0.036	0.077	0.129
T52G-05171	B	171.2	131.4	36.47	21.3	53.63	31.3	0.372	0.504	0.995	1.395
T52H-05244	B/C	9.4	8.9	1.05	11.2	2.17	23	0.008	0.016	0.011	0.025

Table 1.19: MRU MZ D

EWR	TEC	nMAR (MCM)	pMAR (MCM)	Low EWR flows (MCM)	Low EWR flows (%nMAR)	Total EWR flows (MCM)	Total EWR (%nMAR)	Sep(m ³ /s)		Feb(m ³ /s)	
								90%	70%	90%	70%
MRU MZ D MZEWR17i	B (REC)	42.5	30	10.13	23.8	12.6	29.6	0.143	0.441	0.295	0.803

UMZIMKULU (T5): IUA T5

IUA T5-3-UMZIMKULU



Table 1.20: IUA T5

RU	SQ	River	PES	REC	TEC
MRU MzC	MzEWR5i	Mzimkhulu	MzEWR6i	B	B
	MzEWR6i T52J-05276	Mzimkhulu			
Ru Mz13	T52H-05295	Magogo	B	B	B
	T52H-05178	Bisi	MzEWR14r		
	T52H-05189	Bisi	MzEWR14r		

Table 1.21: MRU MzC WITH MzEWR6i

EWR	TEC (REC)	nMAR (MCM)	pMAR (MCM)	Low flows (MCM)	Low flows (%nMAR)	Total EWR flows (MCM)	Total (%nMAR)	Sep(m ³ /s)		Feb(m ³ /s)	
								90%	60%	90%	60%
MRU MzC MZEWR6i	A/B	1384	1184	352.9	25.5	417.7	30.2	3.294	13.704	10.514	48.582

Table 1.22: RU Mz13

REC	Sep(m ³ /s)	Feb(m ³ /s)

(EWR)	nMAR (MCM)	pMAR (MCM)	Low EWR flows (MCM)	Low EWR (%nMAR)	Total EWR flows (MCM)	Total EWR (%nMAR)	90%	60%	90%	60%
T52H-05295										
B	5.8	4.8	0.95	16.2	1.56	26.7	0.0	0.0	0.011	0.020

uMKHOMAZI (U1): IUA U1-1

IUA U1-1 - uMKHOMAZI MOUNTAIN ZONE

Table 1.23: IUA U1-1



RU	SQ	River	PES	REC	TEC
RU Mk4	U10A-04115	Lotheni	A/B	A/B	A/B
	U10A-04202	Nhlathimbe	B	B	B
	U10A-04301	Lotheni	B	B	B
MRU uMkhomazi A	U10B-04239	uMkhomazi	B	B	B
	U10B-04337	uMkhomazi	B	B	B
RU Mk1	U10B-04274	Nhlangeni	A	A	A
	U10B-04251	uMkhomazi	A	A	A
RU Mk2	U10B-04343	Mqatsheni	B	B	B
RU Mk3	U10C-04347	Mkhomazana	B	B	B
RU MK5	U10D-04199	Nzinga	A	A	A
	U10D-04222	Rooidraai	B	B	B
	U10D-04298	Nzinga	B/C	B	B
MRU uMkhomazi B.1	U10D-04349	uMkhomazi	MK_I_EWR1US		
	U10D-04434	uMkhomazi			

Table 1.24: RU MK4

REC (EWR)	nMAR (MCM)	pMAR (MCM)	Low EWR flows (MCM)	Low EWR flows (%nMAR)	Total EWR flows (MCM)	Total EWR (%nMAR)	Sep(m ³ /s)		Feb(m ³ /s)	
							90%	60%	90%	60%
U10A-04202										
B	43.5	43.5	8.33	19.1	12.73	29.3	0.026	0.066	0.22	0.372
U10A-04301										
B	208.9	208.2	41.22	19.7	62.34	29.8	0.135	0.439	0.93	1.977

Table 1.25: RU MK2

REC (EWR)	nMAR (MCM)	pMAR (MCM)	Low EWR flows (MCM)	Low EWR flows (%nMAR)	Total EWR flows (MCM)	Total EWR (%nMAR)	Sep(m ³ /s)		Feb(m ³ /s)	
							90%	60%	90%	60%
U10B-04343										
B	37.3	36.3	7.57	20.3	11.34	30.4	0.022	0.061	0.186	0.353

Table 1.26: RU MK3

REC (EWR)	nMAR (MCM)	pMAR (MCM)	Low EWR flows (MCM)	Low EWR flows (%nMAR)	Total EWR flows (MCM)	Total EWR (%nMAR)	Sep(m ³ /s)		Feb(m ³ /s)	
							90%	60%	90%	60%
U10C-04347										
B	96.1	91.7	18.79	19.6	28.51	29.7	0.086	0.117	0.444	0.793

Table 1.27: MRU U10D

REC (EWR)	nMAR (MCM)	pMAR (MCM)	Low flows (MCM)	Low flows (%nMAR)	Total EWR flows (MCM)	Total (%nMAR)	Sep(m ³ /s)		Feb(m ³ /s)	
							90%	60%	90%	60%
U10D-04222										
B	13.4	12.9	2.70	20.2	4.05	30.4	0.013	0.023	0.061	0.136
U10D-04298										
B	82.4	80.4	15.91	19.3	24.3	29.4	0.076	0.182	0.388	0.711

uMKHOMAZI (U1): IUA U1-2

IUA U1-2 - MIDDLE UMKHOMAZI



Table 1.28: IUA U1-2

RU	SQ	River	PES	REC	TEC
MRU uMkhomazi B.2	U10E-04380 Mk_I_EWR1US	uMkhomazi	C	C	C
	U10F-04528US	uMkhomazi	MK_I_EWR1US		
MRU uMkhomazi B.3	U10F-04528DS Mk_I_EWR1DS	uMkhomazi	C	C	C
RU6	U10F-04560	Luhane	B/C	B/C	B/C
RU7	U10G-04388	Elands	C	B	B
	U10G-04405		C	C	C
	U10G-04473	Elands	C	B	B

Table 1.29: MRU uMKHOMAZI MK_I_EWR1 US (U10E-04380) (INCLUDING U10F-04528US) B.3 WITH MK_I_EWR1DS (U10F-04528DS)

EWR	TEC	nMAR (MCM)	pMAR (MCM)	Low EWR flows	Low EWR flows (%nMAR)	Total EWR flows (MCM)	Total EWR (%nMAR)	Sep(m ³ /s)		Feb(m ³ /s)	
								90%	60%	90%	60%
MK_I_EWR1	REC: C	683.17	660.72	123.707	18.1	186.07	27.2	0.89	1.42	4.13	5.54
MK_I_EWR1 (DS of dam)	REC: C	683.17	660.72	206.9	30.2	540.5	79.1	2.339	2.82	16.12	35.22

Table 1.30: RU MK

REC (EWR)	nMAR (MCM)	pMAR (MCM)	Low EWR flows (MCM)	Low EWR flows (%nMAR)	Total EWR flows (MCM)	Total EWR (%nMAR)	Sep(m ³ /s)		Feb(m ³ /s)	
							90%	60%	90%	60%
U10F-04560										
C	36.3	33.1	4.86	13.4	8.28	22.8	0.02	0.053	0.034	0.157

Table 1.31: RU MK7

REC (EWR)	nMAR (MCM)	pMAR (MCM)	Low EWR flows (MCM)	Low EWR flows (%nMAR)	Total EWR flows (MCM)	Total EWR (%nMAR)	Sep(m ³ /s)		Feb(m ³ /s)	
							90%	60%	90%	60%
U10G-04388										
B	18.9	16.6	3.95	20.9	6.01	31.8	0.016	0.031	0.029	0.136
U10G-04405										
C	8.7	6.9	1.52	17.5	2.32	26.8	0.005	0.015	0.01	0.05
U10D-04473										
B	67.1	59.5	12.88	19.2	20.51	30.5	0.048	0.111	0.089	0.272

uMKHOMAZI (U1): IUA U1-3

IUA U1-3 - UMKHOMAZI GORGE ZONE



Table 1.32: IUA U1-3

RU	SQ	River	PES	REC	TEC
RU8	U10H-04576	Tholeni	B	B	B
RU9	U10H-04666	Ngudwini	B/C	B	B
	U10H-04708	Ngudwini	B	B	B
	U10H-04729	Mzalanyoni	C	C	C
MRU uMkhomazi B.4	U10H-04638	uMkhomazi	Mk_I_EWR2		
	U10H-04675	uMkhomazi			
MRU uMkhomazi C	U10J-04679 Mk_I_EWR2	uMkhomazi	B	B	B
RU10	U10J-04721	Pateni	B	B	B

Table 1.33: RU MK 8

REC (EWR)	nMAR (MCM)	pMAR (MCM)	Low EWR flows (MCM)	Low EWR flows (%nMAR)	Total EWR flows (MCM)	Total EWR (%nMAR)	Sep(m ³ /s)		Feb(m ³ /s)	
							90%	60%	90%	60%
U10H-04567										
B	14.1	10.7	2.57	18.3	4.15	29.5	0.012	0.019	0.036	0.061

Table 1.34: RU MK9

REC (EWR)	nMAR (MCM)	pMAR (MCM)	Low EWR flows (MCM)	Low EWR flows (%nMAR)	Total EWR flows (MCM)	Total EWR (%nMAR)	Sep(m ³ /s)		Feb(m ³ /s)	
							90%	60%	90%	60%
U10H-04666										
B	20.4	13.2	2.48	12.2	4.57	22.5	0.002	0.002	0.045	0.073
U10H- 04708										

C	47.2	35.6	7.02	14.9	12.4	26.3	0.007	0.012	0.122	0.204
U10H-04729										
B	23.0	19.6	4.4	19.1	7.01	30.5	0.016	0.038	0.031	0.093

Table 1.35: MRU uMKHOMAZI C WITH MK_I_EWR2

EWR	TEC	nMAR (MCM)	pMAR (MCM)	Low EWR flows (MCM)	Low EWR flows (%nMAR)	Total EWR flows (MCM)	Total EWR (%nMAR)	Sep(m ³ /s)		Feb(m ³ /s)	
								90%	60%	90%	60%
MK_I_EWR2	REC: B	890.91	838.35	151.2	14.2	241.5	35.8	1.551	2.869	5.991	10.488
	B	890.91	838.35	262.1	29.4	677	76	2.743	2.37	18.125	46.35

Table 1.36: RU MK 10

REC (EWR)	nMAR (MCM)	pMAR (MCM)	Low EWR flows (MCM)	Low EWR flows (%nMAR)	Total EWR flows (MCM)	Total EWR (%nMAR)	Sep(m ³ /s)		Feb(m ³ /s)	
							90%	60%	90%	60%
U10J-04721										
B	6.2	4.0	1.43	22.9	2.13	34.3	0.008	0.017	0.014	0.045

uMKHOMAZI (U1): IUA U1-4

IUA U1-4 - LOWER uMKHOMAZI

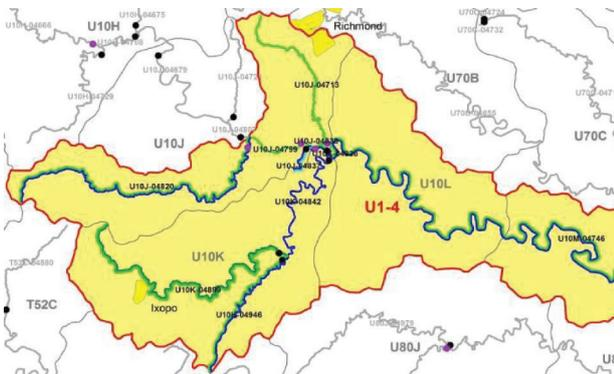


Table 1.37

RU	SQ	River	PES	REC	TEC
RU11	U10J-04820	Lufafa	B/C	B	B
MRU uMkhomazi D	U10J-04807	uMkhomazi	Mk_I_EWR3		
	U10J-04799	uMkhomazi			
	U10J-04833	uMkhomazi			
	U10K-04838	uMkhomazi			
	U10M-04746	uMkhomazi	C	C	
RU12	U10J-04713	Mkobeni	C	B	B
	U10K-04842	Nhlavini	B	B	B
	U10K-04899	Xobho	C/D	C/D	C/D
	U10K-04946	Nhlavini	B/C	B/C	B/C

Table 1.38: RU MK 11

REC (EWR)	nMAR (MCM)	pMAR (MCM)	Low EWR flows (MCM)	Low EWR flows (%nMAR)	Total EWR flows (MCM)	Total EWR (%nMAR)	Sep(m ³ /s)		Feb(m ³ /s)	
							90%	60%	90%	60%
U10J-04820										
B	26.1	21.5	4.26	16.3	6.94	26.6	0.023	0.04	0.057	0.094

Table 1.39: MRU uMKHOMAZI D WITH MK_I_EWR3

EWR	TEC	nMAR (MCM)	pMAR (MCM)	Low EWR flows (MCM)	Low EWR flows (%nMAR)	Total EWR flows (MCM)	Total EWR (%nMAR)	Sep(m ³ /s)		Feb(m ³ /s)	
								90%	60%	90%	60%
MK_I_EWR3	REC: C	1068.6	983.23	223.42	21.2	332.8	31.1	1.532	2.203	5.589	7.668
	C	1068.6	983.23	308.6	28.9	813.5	76.1	2.743	3.383	19.944	48.722

Table 1.40: RU MK12

REC (EWR)	nMAR (MCM)	pMAR (MCM)	Low EWR flows (MCM)	Low EWR flows (%nMAR)	Total EWR flows (MCM)	Total EWR (%nMAR)	Sep(m ³ /s)		Feb(m ³ /s)	
							90%	60%	90%	60%
U10J-04713										
B	13.9	11.7	2.86	20.6	4.34	31.5	0.012	0.022	0.024	0.102
U10K-04842										
B	40.2	29.0	6.19	15.4	10.48	26.1	0.012	0.045	0.086	0.286
U10K-04899										
C/D	19.1	11.8	2.05	10.7	3.61	18.9	0.0	0.0	0.014	0.08
U10K-04946										
B/C	6.7	4.5	0.99	14.8	1.65	24.8	0.0	0.0	0.012	0.034

uMNGENI(U2): IUA U2-1

IUA U2-1 - uMNGENI: UPSTREAM OF MIDMAR DAM

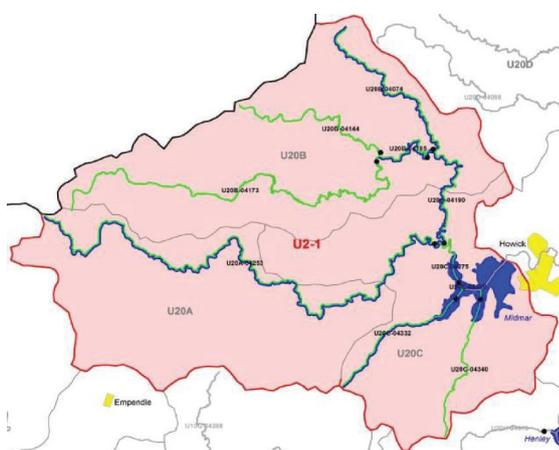


Table 1. 41: IUA U2-1

RU	SQ	River	PES	REC	TEC
MRU uMnA	U20A-04253 Mg_R_EWR1	uMngeni	C/D	C/D	C/D
	U20C-04275	uMngeni	Linked to Mg_R_EWR1		
RU uMn1	U20B-04074	Ndiza	B/C	B	B
	U20B-04144 us IBT	Mpofana	C	C	C
	U20B-04173	Lions	C	B	B
RU uMn2	U20B-04144 ds IBT	Mpofana	C	C	C
	U20B-04185	Lions	B/C	B	B/C
	U20C-04190	Lions	B/C	B	B
RU uMn3	U20C-04332	Gqishi	B/C	B	B
	U20C-04340	Nguklu	C	C	C

Table 1.42: MRU uMnA WITH Mg_R_EWR1

EWR	TEC	nMAR (MCM)	pMAR (MCM)	Low EWR flows (MCM)	Low EWR flows (%nMAR)	Total EWR flows (MCM)	Total EWR (%nMAR)	Sep(m ³ /s)		Feb(m ³ /s)	
								90%	60%	90%	60%
Mg_R_EWR1	REC: C/D	79.22	60.46	8.013	10.1	17.221	21.7	0.016	0.098	0.179	0.327

Table 1.43: RU uMn1

REC (EWR)	nMAR (MCM)	pMAR (MCM)	Low EWR flows (MCM)	Low EWR flows (%nMAR)	Total EWR flows (MCM)	Total EWR (%nMAR)	Sep(m ³ /s)		Feb(m ³ /s)	
							90%	60%	90%	60%
U20B-04074										
B	12.3	10.9	2.73	22.2	3.89	31.7	0.011	0.035	0.016	0.068
U20B-04173										
B	39.8	34.3	6.64	16.6	10.11	25.4	0.029	0.142	0.036	0.235

Table 1.44: RU uMn3

REC (EWR)	nMAR (MCM)	pMAR (MCM)	Low EWR flows (MCM)	Low EWR flows (%nMAR)	Total EWR flows (MCM)	Total EWR (%nMAR)	Sep(m ³ /s)		Feb(m ³ /s)	
							90%	60%	90%	60%
U20C-04332										
B	15.9	12.9	3.48	21.9	4.91	30.9	0.004	0.023	0.019	0.113
U20C-04340										
C	7.0	5.9	1.35	19.3	1.94	27.7	0.004	0.012	0.011	0.039

uMNGENI(U2): IUA U2-2

MIDMAR DAM TO ALBERT FALLS DAM

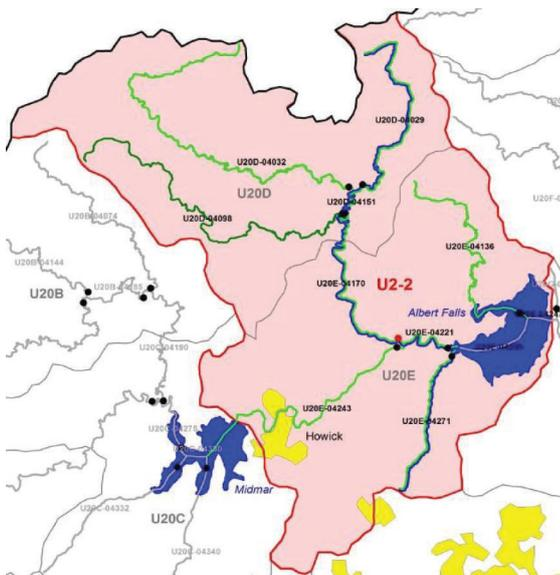


Table 1.45: IUA U2-2

RU	SQ	River	PES	REC	TEC
RU uMn4	U20D-04029	Yarrow	B/C	B	B
	U20D-04098	Kusane	D	D	D
MRU KarA	U20D-04032	Karkloof	C	C	C
MRU KarB	U20D-04151	Karkloof	B/C	B	B
MRU KarC	U20E-04170	Karkloof	B	B	B
	Mg_R_EWR 3				
MRU uMnB	U20E-04221	uMngeni	B/C	B/C	B/C
	U20E-04243	uMngeni	C	C	C
RU uMn5	U20E-04136	Nculwane	C	C	C
	U20E-04271	Doring Spruit	B/C	B/C	B/C
RU uMn6	U20F-04011	Sterkspruit	C/D	C/D	C/D
	U20F-04095 in IUA U2-3	Mpolweni	C/D	C/D	C/D

Table 1.46: RU uMn4 (U20D-04029, 04098)

REC (EWR)	nMAR (MCM)	pMAR (MCM)	Low EWR flows (MCM)	Low EWR flows (%nMAR)	Total EWR flows (MCM)	Total (%nMAR)	Sep(m ³ /s)		Feb(m ³ /s)	
							90%	60%	90%	60%
U20D-04029										
B	11.6	7.8	2.02	17.5	3.18	27.5	0.006	0.021	0.018	0.063
U20D-04098										
D	16.9	12.5	2.28	13.5	3.48	20.7	0.003	0.012	0.011	0.065

Table 1.47: MRU KarA (U20D-04032)

REC (EWR)	nMAR (MCM)	pMAR (MCM)	Low EWR flows (MCM)	Low EWR flows (%nMAR)	Total EWR flows (MCM)	Total (%nMAR)	Sep(m ³ /s)		Feb(m ³ /s)	
							90%	60%	90%	60%
U20D-04032										
C	29.72	26.54	n/a	n/a	13.10	44	0.056	0.009	0.010	0.001

*Extrapolated from Mn_R_EWR3 (Karkloof River, B EcoStatus).

Table 1.48: MRU KarB (U20D-04151)

REC (EWR)	nMAR (MCM)	pMAR (MCM)	Low EWR flows (MCM)	Low EWR flows (%nMAR)	Total EWR flows (MCM)	Total (%nMAR)	Sep(m ³ /s)		Feb(m ³ /s)	
							90%	60%	90%	60%
U20D-04151										
B	42.22	35.19	n/a	n/a	18.61	44	0.079	0.012	0.015	0.002

*Extrapolated from Mn_R_EWR3 (Karkloof River, B EcoStatus).

Table 1.49: KarC WITH Mg_R_EWR3

EWR	TEC	nMAR (MCM)	pMAR (MCM)	Low EWR flows (MCM)	Low EWR flows (%nMAR)	Total EWR flows (MCM)	Total (%nMAR)	Sep(m ³ /s)		Feb(m ³ /s)	
								90%	60%	90%	60%
Mg_R_EWR3	REC: B	70.11	56.5	19.111	27.3	30.489	43.5	0.032	0.245	0.203	0.758

Table 1.50: MRU uMnB WITH Mg_I_EWR2

EWR	TEC	nMAR (MCM)	pMAR (MCM)	Low EWR flows (MCM)	Low EWR flows (%nMAR)	Total EWR flows (MCM)	Total (%nMAR)	Sep(m ³ /s)		Feb(m ³ /s)	
								90%	60%	90%	60%
Mg_I_EWR2	REC: C	228.19	105.4	33.5	14.7	45.61	20.0	0.46	0.81	0.45	0.99

Table 1.51: RU uMn5

REC (EWR)	nMAR (MCM)	pMAR (MCM)	Low EWR flows (MCM)	Low EWR flows (%nMAR)	Total EWR flows (MCM)	Total (%nMAR)	Sep(m ³ /s)		Feb(m ³ /s)	
							90%	60%	90%	60%
U20E-04136										
C	14.2	10.7	1.88	13.3	3.19	22.5	0.004	0.016	0.016	0.064
U20E- 04271										
B/C	8.1	6.5	1.60	19.7	2.36	29.1	0.006	0.022	0.014	0.041

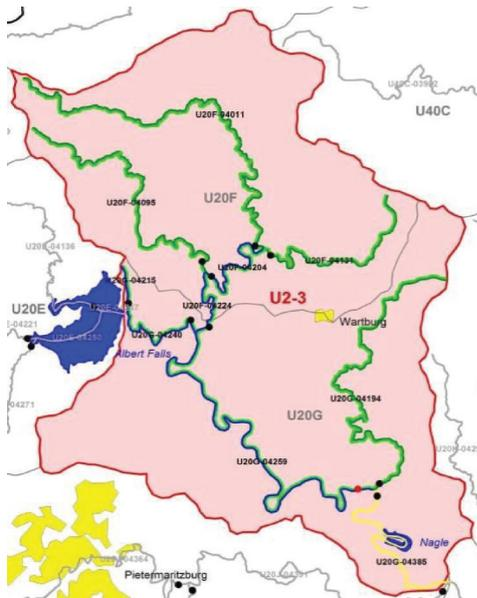
Table 1.52: RU uMn6

REC (EWR)	nMAR (MCM)	pMAR (MCM)	Low EWR flows (MCM)	Low EWR flows (%nMAR)	Total EWR flows (MCM)	Total (%nMAR)	Sep(m ³ /s)		Feb(m ³ /s)	
							90%	60%	90%	60%
U20F-04011										
C/D	30.3	13.4	3.33	11.0	5.61	18.5	0.004	0.036	0.017	0.096
U20F-04095										
C/D	17.6	7.8	1.44	8.2	2.83	16.1	0.004	0.017	0.011	0.074

uMNGENI (U2): IUA U2-3

IUA U2-3: uMNGENI DOWNSTREAM OF ALBERT FALLS DAM TO uMNSUNDUZE CONFLUENCE

Table 1.53: IUA U2-3



RU	SQ	River	PES	REC	TEC
RU uMn7	U20F-04131	Mhlalane	C/D	C/D	C/D
	U20F-04204	Sterkspruit	B/C	B/C	B/C
	U20F-04224	Mpolweni	B/C	B/C	B/C
	U20G-04194	Mkabela	C/D	C/D	C/D
	U20G-04215	Cramond Stream	B/C	B/C	B/C
MRU uMnC	U20G-04240	uMngeni	B/C	B/C	B/C
	U20G-04259	uMngeni	B/C	B	B/C
	U20G-04385	uMngeni	B/C	B/C	B/C

Table 1.54: Ecospecs FOR RU uMn7

REC (EWR)	nMAR (MCM)	pMAR (MCM)	Low EWR flows (MCM)	Low EWR flows (%nMAR)	Total EWR flows (MCM)	Total (%nMAR)	Sep(m ³ /s)		Feb(m ³ /s)	
							90%	60%	90%	60%
U20F-041131										
C/D	14.5	6.3	1.52	10.5	2.59	17.9	0.004	0.015	0.011	0.06
U20F-04204										
B/C	48.8	22.4	5.67	11.6	9.61	19.7	0.012	0.065	0.053	0.185
U20F-04224										
B/C	70.7	33.6	9.85	13.9	15.43	21.8	0.015	0.101	0.073	0.336
U20G-04194										
C/D	19.9	16.8	1.6	8.0	3.4	17.1	0.005	0.016	0.013	0.081

U20G-04215										
B/C	0.8	0.7	0.09	11.2	0.17	21.0	0.0	0.0	0.0	0.002

Table 1.55: MRU uMnC

SQ	River	PES	REC	Requirement	TEC
U20G-04259	uMngeni	B/C	B	No change in operation possible.	B/C

uMNGENI (U2): IUA U2-4

IUA U2-4: uMNSUNDUZE

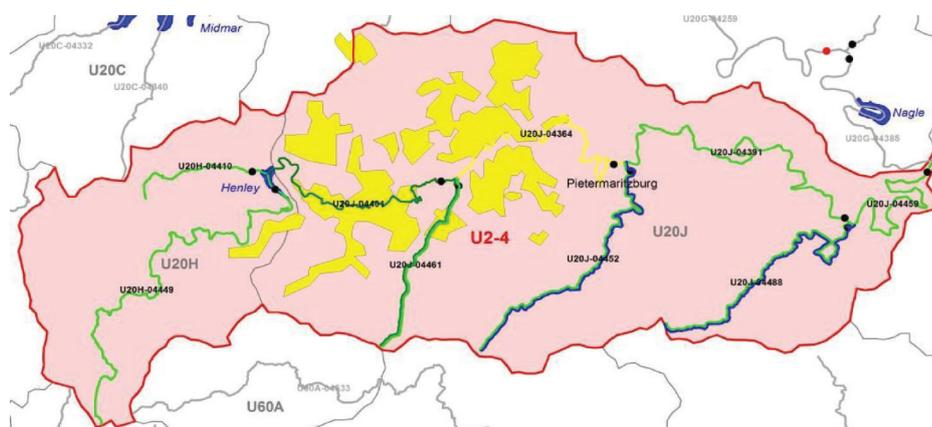


Table 1.56: IUA U2-4

RU	SQ	River	PES	REC	TEC
RU uMn8	U20H-04410	Nqabeni	C	C	C
	U20J-04452	Mpushini	B/C	B	B
	U20J-04461	Slang Spruit	C/D	C/D	C/D
	U20J-04488	Mshwati	B/C	B	B
MRU Duze A	U20H-04449	uMnsunduze	C	C	C
MRU Duze B	U20J-04364	uMnsunduze	D/E	D	D
	Mg_R_EWR4	uMnsunduze	D	D	D
MRU Duze C	U20J-04391	uMnsunduze	C	C	C
MRU Duze D	U20J-04459	uMnsunduze	C	B	C

Table 1.57: RU uMn8

REC (EWR)	nMAR (MCM)	pMAR (MCM)	Low EWR flows (MCM)	Low EWR flows (%nMAR)	Total EWR flows (MCM)	Total (%nMAR)	Sep(m³/s)		Feb(m³/s)	
							90%	60%	90%	60%
U20H-04410										
C	5.5	5.5	0.93	16.8	1.39	25.1	0.007	0.014	0.011	0.023
U20J-04452										
B	6.8	5.4	1.43	21.2	2.08	30.7	0.017	0.020	0.013	0.030
U20J-04461										
C/D	4	3.8	0.58	14.5	0.91	22.8	0.003	0.013	0.004	0.016
U20J-04488										
B	7.3	5.9	1.58	21.8	2.27	31.3	0.017	0.026	0.016	0.034

* Flows generated for a B/C rule

Table 1.58: MRU DUZE A

REC (EWR)	nMAR (MCM)	pMAR (MCM)	Low EWR flows (MCM)	Low EWR flows (%nMAR)	Total EWR flows (MCM)	Total (%nMAR)	Sep(m ³ /s)		Feb(m ³ /s)	
							90%	60%	90%	60%
U20H-04449										
C	32	32	4.85	15.0	7.51	23.3	0.022	0.056	0.097	0.172

MRU DUZE B WITH Mg_R_EWR4 (U20J-0364) (including U20J-04401)**Table 1.59: MRU Duze C (U20J-04391)**

REC (EWR)	nMAR (MCM)	pMAR (MCM)	Low EWR flows (MCM)	Low EWR flows (%nMAR)	Total EWR flows (MCM)	Total (%nMAR)	Sep(m ³ /s)		Feb(m ³ /s)	
							90%	60%	90%	60%
U20J-04391										
C	85.3	101.4	14.78	17.3	22.52	26.4	0.162	0.306	0.307	0.438

Table 1.60: MRU Duze D (U20J-04459)

REC (EWR)	nMAR (MCM)	pMAR (MCM)	Low EWR flows (MCM)	Low EWR flows (%nMAR)	Total EWR flows (MCM)	Total (%nMAR)	Sep(m ³ /s)		Feb(m ³ /s)	
							90%	60%	90%	60%
U20J-04459										
C	94.7	109.4	16.51	17.4	25.26	26.7	0.167	0.309	0.321	0.483

uMNGENI (U2): IUA U2-5

IUA U2-5: uMNGENI DOWNSTREAM OF THE uMNSUNDUZE CONFLUENCE TO INANDA DAM

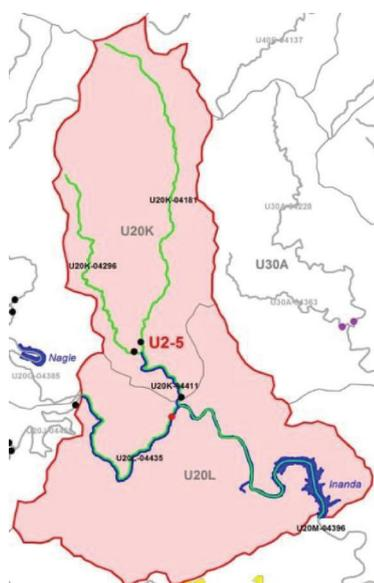


Table 1.61: IUA U2-5

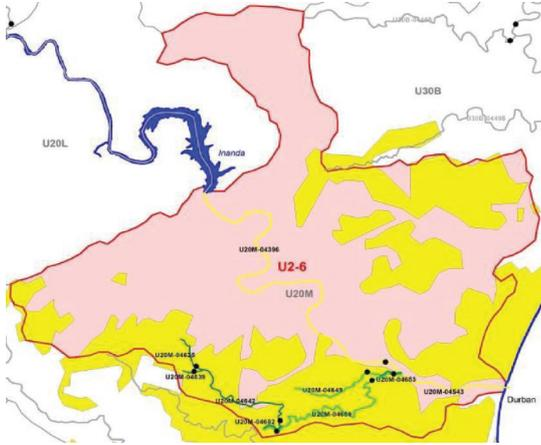
RU	SQ	River	PES	REC	TEC	PR
MRU uMn D	U20L-04435 Mg_I_EWR 5	uMngeni	D	D	D	3
	U20M-04396	uMngeni (upstream of Inanda dam)				
RU uMn9	U20K-04181	Mqeku	C	C	C	2
	U20K-04296	Tholeni	C	B/C	B/C	
	U20K-04411	Mqeku	B/C	B	B	

Table 1.62: MRU uMn D WITH Mg_I_EWR5 (U20L-04435) (INCLUDING U20M-04396)

EWR	TEC	nMAR (MCM)	pMAR (MCM)	Low EWR flows (MCM)	Low EWR flows (%nMAR)	Total EWR flows (MCM)	Total (%nMAR)	Sep(m ³ /s)		Feb(m ³ /s)	
								90%	60%	90%	60%
Mg_I_EWR5	REC: D	583.7	245.3	123.47	21.20	141.81	24.3	0.856	2.017	1.655	2.477

Table 1.63: RU uMn9 (U20K-04181, 04296, 04411)

REC (EWR)	nMAR (MCM)	pMAR (MCM)	Low EWR flows (MCM)	Low EWR flows (%nMAR)	Total EWR flows (MCM)	Total (%nMAR)	Sep(m ³ /s)		Feb(m ³ /s)		
							90%	60%	90%	60%	
U20K-04181											
C	19.5	17.7	4.03	20.7	5.76	29.5	0.022	0.069	0.016	0.083	
U20K-04296											
B/C*	4.2	3.8	0.59	14.1	0.93	22.4	0.003	0.007	0.001	0.009	
U20K-04411											
B*	26.2	23.8	5.29	20.1	7.78	29.6	0.034	0.11	0.029	0.133	

uMNGENI (U2): IUA U2-6**IUA U2-6: DOWNSTREAM OF INANDA DAM TO ESTUARY****Table 1.64: IUA U2-6**

RU	SQ	River	PES	REC	TEC
RU uMn10	U20M-04625		D	D	D
	U20M-04639	Palmiet	D	D	D
	U20M-04642	Palmiet	D	D	D
	U20M-04649	Mbongokazi	C	C	C
	U20M-04653	Palmiet	C/D	C/D	C/D
	U20M-04659	Palmiet	C	C	C
	U20M-04682		C/D	C/D	C/D

Table 1.65: RU uMn 10

REC (EWR)	nMAR (MCM)	pMAR (MCM)	Low EWR flows (MCM)	Low flows (%nMAR)	Total EWR flows (MCM)	Total (%nMAR)	Sep(m ³ /s)		Feb(m ³ /s)		
							90%	60%	90%	60%	
U20M-04642											
D	1.6	1.6	0.24	15.1	0.39	24.2	0.005	0.005	0.001	0.006	
U20M-04649											
C	0.5	0.8	0.08	10.5	0.15	19.5	0.000	0.001	0.001	0.002	
U20M-04653											
C/D	3.9	3.9	0.49	12.8	0.87	22.4	0.003	0.012	0.004	0.012	
U20M-04659											
C	2.9	2.9	0.57	19.6	0.88	30.1	0.003	0.009	0.004	0.015	

UMDLOTI (U3) and NORTHERN COAST (U3 and U5)

IUA 3-1 (RU U3.1): uMDLOTI

IUA U3-1 - uMDLOTI UPSTREAM OF HAZELMERE DAM

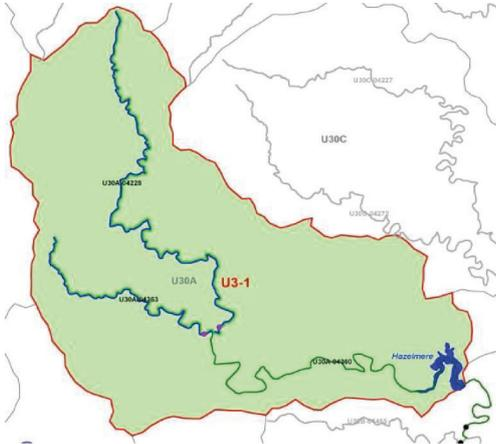


Table 1.66: IUA 3-1

RU	SQ	River	PES	REC	TEC	PR
RU U3.1	U30A-04228	uMdloti	B/C	B	B	3WQ
	U30A-04363	Mwangala	B/C	B	B	
	U30A-04360	uMdloti	D	D	D	

Table 1.67: U30A

REC (EWR)	nMAR (MCM)	pMAR (MCM)	Low EWR flows (MCM)	Low EWR flows (%nMAR)	Total EWR flows (MCM)	Total (%nMAR)	Sep(m ³ /s)		Feb(m ³ /s)		
							90%	60%	90%	60%	
U30A-04228											
B*	29.8	29	4.97	16.7	8.42	28.3	0.03	0.075	0.067	0.133	
U30A-04363											
B	10.6	10.3	1.87	17.6	3.10	29.2	0.024	0.027	0.025	0.049	
U30A-04360											
D	73.9	61.4	6.4	8.7	12.66	17.1	0.031	0.126	0.064	0.2	

IUA 3-2 (RU U3.2):

IUA U3-2 - BLACK MHLASHINI

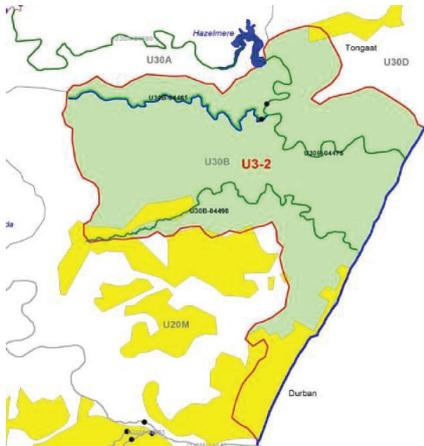


Table 1.68: IUA U3-2

RU	SQ	River	PES	REC	TEC
RU U3.2	U30B-04465	Black Mhlashini	B/C	B/C	B/C

Table 1.69: U30B

REC (EWR)	nMAR (MCM)	pMAR (MCM)	Low EWR flows (MCM)	Low EWR flows (%nMAR)	Total EWR flows (MCM)	Total (%nMAR)	Sep(m ³ /s)		Feb(m ³ /s)	
							90%	60%	90%	60%
U30B-04465										
B/C	5.5	5.4	1.01	18.5	1.63	29.7	0.005	0.014	0.012	0.031

IUA 3-3 (RU U3.3): uTHONGATI

IUA U3-3 –UTHONGATI

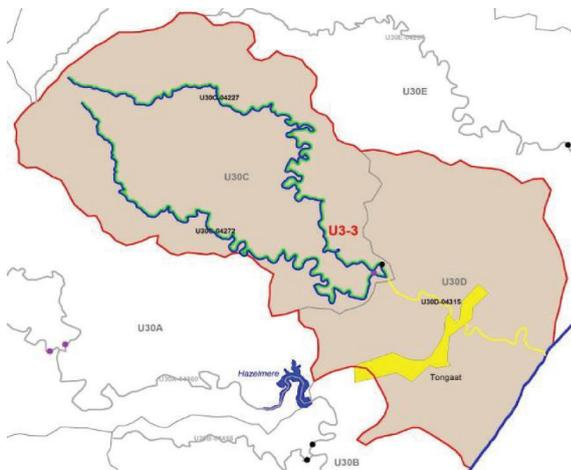


Table 1.70: RU U3.3

RU	SQ	River	PES	REC	TEC	PR
RU U3.3	U30C-04227	uThongathi	B/C	B/C	B/C	2
	U30C-04272	Mona	B/C	B	B/C	

Table 1.71: U30C

REC (EWR)	nMAR (MCM)	pMAR (MCM)	Low EWR flows (MCM)	Low EWR flows (%nMAR)	Total EWR flows (MCM)	Total (%nMAR)	Sep		Feb	
							90%	60%	90%	60%
U30C-04227										
B/C	23.8	23.3	2.72	11.4	5.36	22.6	0.008	0.027	0.013	0.05
U30C-04272										
B	17.1	16.8	1.95	11.4	3.88	22.6	0.009	0.017	0.012	0.041

IU NCC

IUA NCC - NORTHERN COASTAL CLUSTER

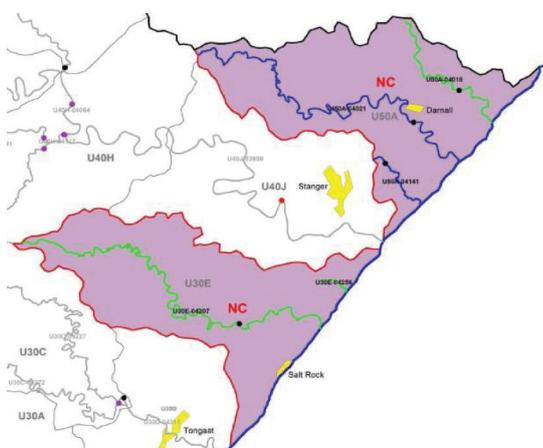


Table 1.72: RU NC

RU	SQ	River	PES	REC	TEC
RU NC.1	U30E-04207	Mhlali	C	C	C
RU NC.2	U50A-04018	Zinkwazi	B/C	B/C	B/C
	U50A-04021	Nonoti	B/C	B/C	B/C
	U50A-04141	Mdlotane	B/C	B/C	B/C

Table 1.73: U30E

REC (EWR)	nMAR (MCM)	pMAR (MCM)	Low EWR flows (MCM)	Low EWR flows (%nMAR)	Total EWR flows (MCM)	Total (%nMAR)	Sept(m ³ /s)		Feb(m ³ /s)	
							90%	60%	90%	60%
U30E-04207										
C	33.2	32.0	4.58	13.8	8.52	25.6	0.01	0.028	0.027	0.152
U50A-04018										
B/C	11	10.7	2.62	23.8	3.95	35.9	0.015	0.035	0.022	0.063
U50A-04021										
B/C	30.5	26.0	3.66	12	7.31	23.9	0.018	0.033	0.028	0.083

MVOTI (U4): IUA U4-1 AND U4-2 (MVOTI RIVER SECTION)

IUA U4-1 and U4-2 (MVOTI ONLY)

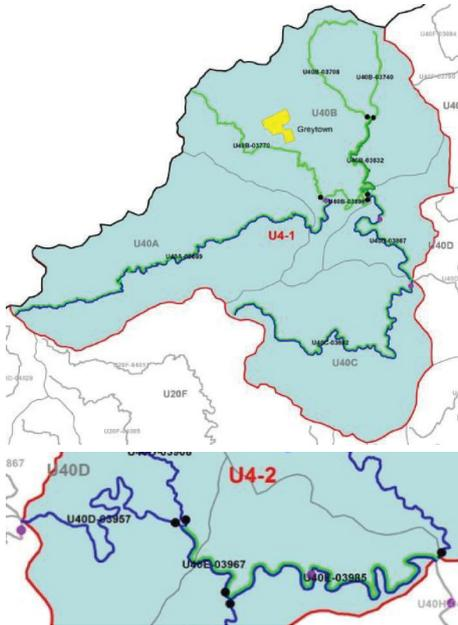


Table 1.74: IUA U4-1 and U4-2

RU	SQ	River	PES	REC	TEC
MRU Heyns A	U40B-03770 Mv_I_EWR1	Heinespruit	C	C	C
MRU Mvoti A	U40A-03869	Mvoti	B/C	B	B
RU Mv 1	U40B-03708	Intinda	C	C	C
	U40B-03740	Mvozana	C	C	C
	U40B-03832	Mvozana	C/D	C/D	C/D
RU MV 2	U40C-03982	Khamanzi	B/C	B	B
MRU Mvoti B	U40B-03896	Mvoti	Mv_I_EWR2		
	U40D-03867	Mvoti			
	U40D-03957	Mvoti			
	U40E-03967	Mvoti			
	U40E-03985	Mvoti			

Table 1.75: MRU HEYNS A WITH MV_I_EWR1

EWR	TEC (REC)	nMAR (MCM)	pMAR (MCM)	Low EWR flows (MCM)	Low EWR flows (%nMAR)	Total EWR flows (MCM)	Total (%nMAR)	Sep(m ³ /s)		Feb(m ³ /s)	
								90%	60%	90%	60%
U40B-03770 Mv_I_EWR1	C	17.36	7.08	3.164	18.2	4.847	27.9	0.030	0.037	0.067	0.093

Table 1.76: MRU MVOTI A

REC (EWR)	nMAR (MCM)	pMAR (MCM)	Low EWR flows (MCM)	Low EWR flows (%nMAR)	Total EWR flows (MCM)	Total (%nMAR)	Sep(m ³ /s)		Feb(m ³ /s)	
							90%	60%	90%	60%
U40A-03869										
B	52.1	26.6	10.06	19.3	13.75	26.4	0.054	0.083	0.179	0.727

Table 1.77: RU Mv1

REC (EWR)	nMAR (MCM)	pMAR (MCM)	Low EWR flows (MCM)	Low EWR flows (%nMAR)	Total EWR flows (MCM)	Total (%nMAR)	Sep(m ³ /s)		Feb(m ³ /s)	
							90%	60%	90%	60%
U40B-03708										
C	8.2	2.3	0.54	6.6	1.24	15.2	0.003	0.003	0.014	0.018
U40B-03740										
C	4.7	1.2	0.27	5.8	0.68	14.5	0.003	0.003	0.005	0.007
U40B-03832										
C/D	22.4	6.1	1.74	7.8	2.62	11.7	0.004	0.008	0.037	0.095

Table 1.78: RU Mv2

REC (EWR)	nMAR (MCM)	pMAR (MCM)	Low EWR flows (MCM)	Low EWR flows (%nMAR)	Total EWR flows (MCM)	Total (%nMAR)	Sep		Feb	
							90%	60%	90%	60%
U40C-03982										
B	32.0	15.7	5.02	15.7	7.59	23.7	0.029	0.068	0.079	0.147

Table 1.79: MRU Mvoti B (U40B-03896, U40D-03867, 03957, U40E-03967, 03985)

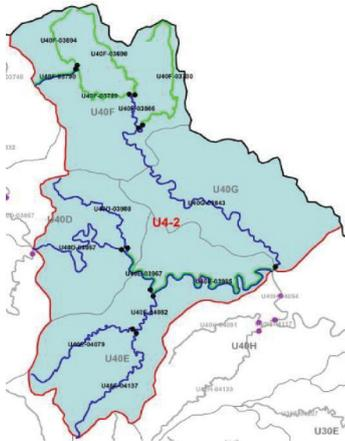
REC (EWR)	nMAR (MCM)	pMAR (MCM)	Low EWR flows (MCM)	Low EWR flows (%nMAR)	Total EWR flows (MCM)	Total (%nMAR)	Sep		Feb	
							90%	60%	90%	60%
U40B-03896										
C	70.93	34.75	n/a	n/a	17.86	25	0.081	0.031	0.013	0.007
U40D-03867										
B	96.60	41.79	n/a	n/a	24.36	25	0.110	0.042	0.019	0.010
U40D-03957										
B	146.04	72.67	n/a	n/a	36.53	25	0.169	0.061	0.029	0.015
U40E-03967										
B/C	161.62	87.66	n/a	n/a	40.25	24.9	0.189	0.064	0.034	0.017
U40E-03985										
B	199.90	119.39	n/a	n/a	49.53	24.8	0.230	0.072	0.043	0.020

All nodes extrapolated from Mv_I_EWR2 (C EcoStatus). Note that rather than incorporating these nodes with Mv_I_EWR2, they have been kept separate as they are situated upstream of the proposed dam and under Sc 42 they cannot be linked.

MVOTI (U4): IUA U4-2 (MVOTI RIVER TRIBUTARIES)

IUA U4-2 (TRIBUTARIES ONLY): MVOTI MIDDLE REACHES

Table 1.80: IUA U4-2



RU	SQ	River	PES	REC	TEC
RU MV3	U40D-03908	Mtize	B	B	B
RU MV 4	U40E-04079	Faye	B	B	B
	U40E-04082	Sikoto	B	B	B
	U40E-04137	Sikoto	B	B	B
RU Mv 5	U40F-03690	Potspruit	C	C	C
	U40F-03694	Hlimbitwa	C	C	C
	U40F-03730	Cubhu	C	C	C
	U40F-03769	Hlimbitwa	C	C	C
	U40F-03790	Nseleni	B/C	B/C	B/C
	U40F-03806	Hlimbitwa	B	B	B
RU Mv 6	U40G-03843	Hlimbitwa	B	B	B

Table 1. 81: RU Mv3 (U40D-03908)

REC (EWR)	nMAR (MCM)	pMAR (MCM)	Low EWR flows (MCM)	Low EWR flows (%nMAR)	Total EWR flows (MCM)	Total (%nMAR)	Sep(m ³ /s)		Feb(m ³ /s)	
							90%	60%	90%	60%
U40D-03908										
B	7.6	7.3	1.57	20.5	2.46	32.2	0.012	0.021	0.017	0.040

Table 1.82: RU Mv4

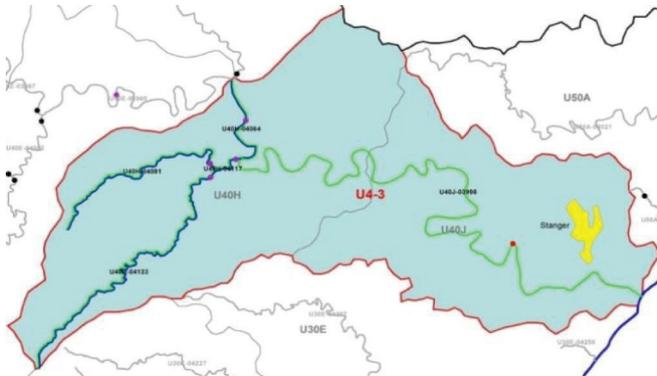
REC (EWR)	nMAR (MCM)	pMAR (MCM)	Low EWR flows (MCM)	Low EWR flows (%nMAR)	Total EWR flows (MCM)	Total (%nMAR)	Sep(m ³ /s)		Feb(m ³ /s)	
							90%	60%	90%	60%
U40E-04079										
B	13.4	10.7	2.25	16.9	3.81	28.5	0.014	0.020	0.039	0.077
U40E-04082										
B	32.2	25.9	5.84	18.2	9.57	29.8	0.019	0.041	0.093	0.218
U40E-04137										
B	15.4	12.4	2.89	18.8	4.66	30.3	0.008	0.017	0.042	0.098

Table 1.83: RU Mv5

REC (EWR)	nMAR (MCM)	pMAR (MCM)	Low EWR flows (MCM)	Low EWR flows (%nMAR)	Total EWR flows (MCM)	Total (%nMAR)	Sep(m ³ /s)		Feb(m ³ /s)	
							90%	60%	90%	60%
U40F-03690										
C	4.7	1.5	0.85	18.3	1.04	22.3	0.004	0.008	0.008	0.020
U40F-03694										
C	5.1	1.7	0.75	14.5	0.99	19.2	0.006	0.008	0.012	0.021
U40F-03730										
C	4.9	1.6	0.70	14.3	0.95	19.5	0.004	0.008	0.007	0.018
U40F-03769										
C	11.0	3.9	1.82	16.6	2.41	21.9	0.015	0.023	0.02	0.057
U40F-03790										
B/C	1.3	0.7	0.21	16.8	0.33	25.7	0.001	0.001	0.002	0.004
U40F-03806										
B	17.9	6.6	3.71	20.7	4.44	24.8	0.023	0.039	0.052	0.135

Table 1.84: RU Mv6 (U40G-03843)

REC (EWR)	nMAR (MCM)	pMAR (MCM)	Low EWR flows (MCM)	Low EWR flows (%nMAR)	Total EWR flows (MCM)	Total (%nMAR)	Sep(m ³ /s)		Feb(m ³ /s)	
							90%	60%	90%	60%
U40G-03843										
B	64.6	51.3	13.3	20.6	20.34	31.5	0.118	0.196	0.214	0.414

MVOTI (U4): IUA U4-3**IUA U4-3 - MVOTI LOWER REACHES****Table 1.85: IUA U4-3**

RU	SQ	River	PES	REC	TEC
MRU Mvoti C	U40H-04064 Mv_I_EWR2	Mvoti	C	C	C
MRU Mvoti C MRU Mvoti D	U40J-03998	Mvoti	Mvoti_I_EWR2		
RU MV 7	U40H-04091	Pambela	B/C	B	B
	U40H-04117	Nsuze	B/C	B	B
	U40H-04133	Nsuze	B/C	B	B

Table 1.86: MRU MVOTI C WITH MV_I_EWR2 (U40H-04064)

EWR	TEC	nMAR (MCM)	pMAR (MCM)	Low EWR flows (MCM)	Low EWR flows (%nMAR)	Total EWR flows (MCM)	Total (%nMAR)	Sep(m ³ /s)		Feb(m ³ /s)	
								90%	60%	90%	60%
U40H-04064 Mv_I_EWR2	C	273.96	168.84	39.525	14.4	58.056	21.2	0.174	0.402	0.622	1.336
U40H-04064 Mv_I_EWR2	C (Sc 42)	273.96	156.1	63.3	24.1	156.1	57	0.724	0.869	1.169	1.189

Table 1.87: MRU MVOTI C AND D (U40J-03998)

REC (EWR)	nMAR (MCM)	pMAR (MCM)	Low EWR flows (MCM)	Low EWR flows (%nMAR)	Total EWR flows (MCM)	Total (%nMAR)	Sep(m ³ /s)		Feb(m ³ /s)	
							90%	60%	90%	60%
U40H-04091										
B	13.2	13.2	2.05	15.6	3.43	26	0.012	0.021	0.017	0.04
U40H-04117										
B	29.8	29.8	5.0	16.9	8.22	27.6	0.014	0.020	0.039	0.077
U40H-04133										
B	15.7	15.7	2.66	17	4.34	27.6	0.019	0.041	0.093	0.218

uMLAZI (U6)**IUA U6-1 UPPER uMLAZI****Table 1.88: IUA U6-1**

RU	SQ	River	PES	REC	TEC
RU U6.1	U60A-04533	uMlazi	C	C	C
	U60B-04614	MkuZane	C/D	C/D	C/D
	U60C-04555	uMlazi	C/D	C/D	C/D
RU U6.2	U60C-04556	Sterkspruit	D	D	D
RU U6.3	U60C-04613	Wekeweke	C	C	C

Table 1.89: RU U6.1 (U60A-04533, 04614, 04555)

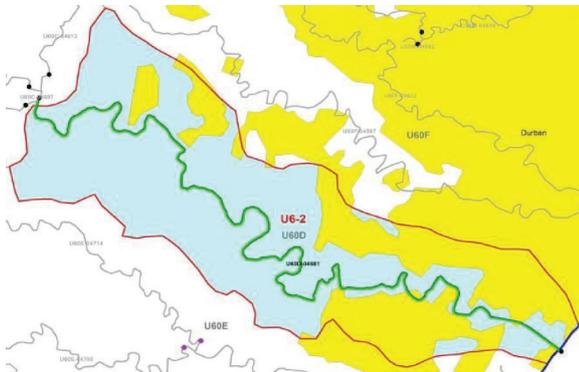
REC (EWR)	nMAR (MCM)	pMAR (MCM)	Low EWR flows (MCM)	Low EWR flows (%nMAR)	Total EWR flows (MCM)	Total (%nMAR)	Sep(m ³ /s)		Feb(m ³ /s)	
							90%	60%	90%	60%
U60A-04533										
C	33.2	19.4	5.44	16.4	7.95	23.9	0.015	0.023	0.033	0.191
U60B-04614										
C/D	8.5	3.1	1.54	18.1	1.86	21.9	0.012	0.019	0.02	0.039
U60C-04555										
C/D	76.1	38.8	12.29	16.2	17.32	22.8	0.019	0.019	0.02	0.303

Table 1.90: RU U6.2 (U60C-04556)

REC (EWR)	nMAR (MCM)	pMAR (MCM)	Low EWR flows (MCM)	Low EWR flows (%nMAR)	Total EWR flows (MCM)	Total (%nMAR)	Sep(m ³ /s)		Feb(m ³ /s)	
							90%	60%	90%	60%
U60C-04556										
D	9.3	8.7	1.50	16.1	2.25	24.2	0.005	0.015	0.007	0.023

Table 1.91: RU U6.3 (U60C-04613)

REC (EWR)	nMAR (MCM)	pMAR (MCM)	Low EWR flows (MCM)	Low EWR flows (%nMAR)	Total EWR flows (MCM)	Total (%nMAR)	Sep(m ³ /s)		Feb(m ³ /s)	
							90%	60%	90%	60%
U60C-04613										
C	1.8	1.1	0.2	11.1	0.38	21.1	0.002	0.002	0.002	0.003

IUA U6-2**IUA U6-2 LOWER uMLAZI****Table 1.92: IUA U6**

RU	SQ	River	PES	REC	TEC
RU U6.4	U60D-04661	uMlazi	C/D	C/D	C/D

Table 1.93: RU U6.4 (U60D-04661)

REC (EWR)	nMAR (MCM)	pMAR (MCM)	Low EWR flows (MCM)	Low EWR flows (%nMAR)	Total EWR flows (MCM)	Total (%nMAR)	Sep(m ³ /s)		Feb(m ³ /s)	
							90%	60%	90%	60%
U60D-04661										
C/D	101.6	65.2	17.19	16.9	25.13	24.7	0.097	0.293	0.137	0.461

IUA U6-3**IUA U6-3 MBOKODWENI****Table 1.94: IUA U6-3**

RU	SQ	River	PES	REC	TEC
RU U6.5	U60E-04714	Mbokodweni	B	B	B
	U60E-04795	Bivane	B/C	B	B
RU U6.6	U60E-04792	Mbokodweni	C	C	C

Table 1.95: U60E-04714/U60E-04795

REC (EWR)	nMAR (MCM)	pMAR (MCM)	Low EWR flows (MCM)	Low EWR flows (%nMAR)	Total EWR flows (MCM)	Total (%nMAR)	Sep(m ³ /s)		Feb(m ³ /s)	
							90%	60%	90%	60%
U60E-04714										
B	16.8	15.7	2.97	17.6	4.81	28.6	0.02	0.046	0.041	0.082
U60E-04795										
B	6.6	6.1	1.17	17.8	1.89	28.8	0.009	0.017	0.014	0.038

Table 1.96: Ecospecs for RU U6.6 (U60E-04792)

REC (EWR)	nMAR (MCM)	pMAR (MCM)	Low EWR flows (MCM)	Low EWR flows (%nMAR)	Total EWR flows (MCM)	Total (%nMAR)	Sep(m ³ /s)		Feb(m ³ /s)	
							90%	60%	90%	60%
U60E-04792										
C	26.1	24.3	4.4	16.8	7.04	26.9	0.015	0.059	0.028	0.102

LOVU (U7): IUA U7-1**IUA U7-1 LOVU RIVER**

Table 1.97: IUA U7-1

RU	SQ	River	PES	REC	TEC
MRU Lovu A	U70A-04609	Lovu	B/C	B/C	B/C
	U70A-04685	Lovu	C	C	C
RU L1	U70A-04599	Serpentine	C	C	C
	U70A-04618		C	C	C
MRU Lovu B	U70B-04655	Lovu	C/D	C/D	C/D
RU L2	U70C-04710	Mgwahumbe	C	C	C
	U70C-04724		C	C	C
	U70C-04732		C	C	C
MRU Lovu D	U70C-04859 Lo_R_EWR1	Lovu	B/C	B/C	B/C
RU L3	U70D-04800	Nungwane	B/C	B/C	B/C

Table 1.98: MRU LOVU A (U70A-04609, 04685)

REC (EWR)	nMAR (MCM)	pMAR (MCM)	Low EWR flows (MCM)	Low EWR flows (%nMAR)	Total EWR flows (MCM)	Total (%nMAR)	Sep(m ³ /s)		Feb(m ³ /s)	
							90%	60%	90%	60%
U70A-04609										
B/C	17.81	10.51	n/a	n/a	6.36	36	0.027	0.009	0.005	0.002
U70A-04685										
C	1.66	1.01	n/a	n/a	0.59	36	0.003	0.001	0.000	0.000

Table 1.99: RU L1 (U70A-04599, 04618)

REC (EWR)	nMAR (MCM)	pMAR (MCM)	Low EWR flows (MCM)	Low EWR flows (%nMAR)	Total EWR flows (MCM)	Total (%nMAR)	Sep(m ³ /s)		Feb(m ³ /s)	
							90%	60%	90%	60%
U70A-04599										
C	10.4	6.0	1.68	16.1	2.57	24.6	0.012	0.023	0.024	0.048
U70A-04618										
C	3.5	2.2	0.59	17.1	0.89	25.8	0.002	0.009	0.009	0.014

Table 1.100: MRU LOVU B (U70B-04655)

REC (EWR)	nMAR (MCM)	pMAR (MCM)	Low EWR flows (MCM)	Low EWR flows (%nMAR)	Total EWR flows (MCM)	Total (%nMAR)	Sep(m ³ /s)		Feb(m ³ /s)	
							90%	60%	90%	60%
U70B-04655										
C/D	61.24	37.21	n/a	n/a	21.11	34.5	0.094	0.028	0.021	0.009

Table 1.101: L2 (U70C-04710, 04724, 04732)

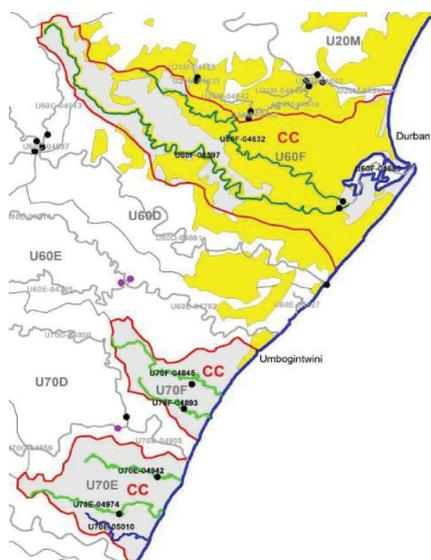
REC (EWR)	nMAR (MCM)	pMAR (MCM)	Low EWR flows (MCM)	Low EWR flows (%nMAR)	Total EWR flows (MCM)	Total (%nMAR)	Sep(m ³ /s)		Feb(m ³ /s)	
							90%	60%	90%	60%
U70C-04710										
C	22.2	20.2	5.28	23.8	7.35	33.1	0.04	0.106	0.06	0.115
U70C-04724										
C	0.1	0.1	Catchment too small for Desktop modelling.							
U70C-04732										
C	0.0	0.0	Catchment too small for Desktop modelling.							

Table 1.102: U70C-EWR 2

EWR	TEC	nMAR (MCM)	pMAR (MCM)	Low EWR flows (MCM)	Low EWR flows (%nMAR)	Total EWR flows (MCM)	Total (%nMAR)	Sep(m ³ /s)		Feb(m ³ /s)	
								90%	60%	90%	60%
U70C-04859 Lo_R_EWR2	B/C	87.76	73.42	20.044	22.8	33.231	37.9	0.142	0.189	0.359	0.533

Table 1.103: RU L3 (U70D-04800)

REC (EWR)	nMAR (MCM)	pMAR (MCM)	Low EWR flows (MCM)	Low EWR flows (%nMAR)	Total EWR flows (MCM)	Total (%nMAR)	Sep(m ³ /s)		Feb(m ³ /s)	
							90%	60%	90%	60%
U70D-04800										
B/C	15.2	9.3	3.28	21.6	4.34	28.6	0.021	0.048	0.027	0.07

CENTRAL CLUSTER (CC)**IUA CC (COASTAL CLUSTER)****Table1. 104: IUA CC**

RU	SQ	River	PES	REC	TEC
RU CC	U60F-04597	Mhlatuzana	D/E	D	D/E
	U60F-04632	Umbilo	D	D	D
RU CC 1	U70E-04942	Umsimbazi	C	C	C
	U70E-04974	uMgababa	C	C	C
RU CC 2	U70F-04845	aManzimtoti	C	C	C
	U70F-04893	Little aManzimtoti River	C	C	C

Table 1.105: RU U6 CC (U60F-04597, 04632)

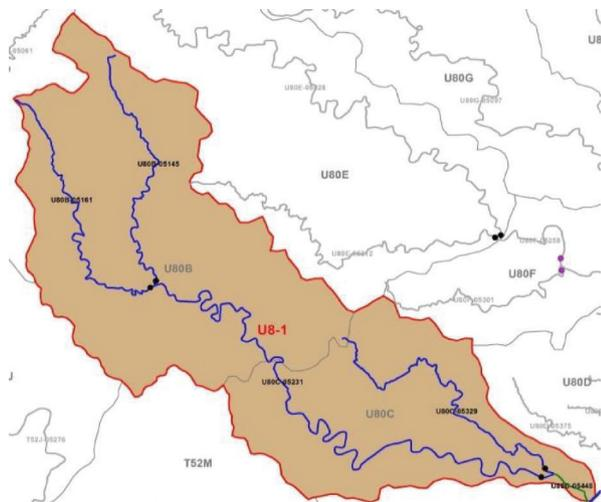
REC (EWR)	nMAR (MCM)	pMAR (MCM)	Low EWR flows (MCM)	Low EWR flows (%nMAR)	Total EWR flows (MCM)	Total (%nMAR)	Sep(m ³ /s)		Feb(m ³ /s)	
							90%	60%	90%	60%
U60F-04597										
D/E	Water quality issues only									
U70F-04632										
D	12.7	19.4	1.82	14.4	2.9	22.9	0.006	0.014	0.007	0.03

Table 1.106: RU U7 CC.1 (U70E-04942, 04974)

REC (EWR)	nMAR (MCM)	pMAR (MCM)	Low EWR flows (MCM)	Low EWR flows (%nMAR)	Total EWR flows (MCM)	Total (%nMAR)	Sep(m ³ /s)		Feb(m ³ /s)	
							90%	60%	90%	60%
U70E-04942										
C	7.9	7.7	1.38	17.5	2.10	26.7	0.009	0.018	0.016	0.033
U70E-04974										
C	5.0	4.9	1.03	20.7	1.49	29.9	0.004	0.015	0.011	0.025

Table 1.107: RU U7 CC.2 (U70F-04845, 04893)

REC (EWR)	nMAR (MCM)	pMAR (MCM)	Low EWR flows (MCM)	Low EWR flows (%nMAR)	Total EWR flows (MCM)	Total (%nMAR)	Sep(m ³ /s)		Feb(m ³ /s)	
							90%	60%	90%	60%
U70F-04845										
C	4.7	4.6	0.69	14.5	1.2	25.3	0.003	0.01	0.006	0.018
U70F-04893										
C	1.4	2.4	0.16	11.3	0.29	20.5	0.001	0.001	0.001	0.003

IUA U8-1**IUA 8-1 MZUMBE****Table 1.108: IUA 8-1**

RU	SQ	River	PES	REC	TEC
RU U8 1	U80B-05145	Mzumbe	B	B	B
	U80B-05161	Mhlabatshane	B	B	B
	U80C-05231	Mzumbe	B	B	B
	U80C-05329	Kwa-Malukaka	B	B	B

Table 1.109: RU 8.1 (U80B-05145, 05161, U80C-05231, 05329)

REC (EWR)	nMAR (MCM)	pMAR (MCM)	Low EWR flows (MCM)	Low EWR flows (%nMAR)	Total EWR flows (MCM)	Total (%nMAR)	Sep(m ³ /s)		Feb(m ³ /s)	
							90%	60%	90%	60%
U80B-05145										
B	7.9	6.4	1.86	23.6	2.74	34.9	0.013	0.022	0.024	0.059
U80B-05161										
B	8.8	8.1	2.12	24.1	3.11	35.4	0.02	0.031	0.021	0.054
U80C-05231										
B	47.9	44.7	10.70	22.4	16.59	34.7	0.071	0.21	0.159	0.329
U80C-05329										
B	9.4	9.1	2.19	23.3	3.33	35.4	0.014	0.02	0.021	0.051

U8-2

IUA 8-2 MTWALUME



Table 1.110: IUA 8-2

RU	SQ	River	PES	REC	TEC	PR
RU U8 2	U80E-05028	Mtwalume	C	B	C	2
	U80E-05212	Quha	B	B	B	
RU U8 3	U80F-05258	Mtwalume	B/C	B	B	2
	U80F-05301	uMngeni	B/C	B	B	

Table 1.111: U80E

REC (EWR)	nMAR (MCM)	pMAR (MCM)	Low EWR flows (MCM)	Low EWR flows (%nMAR)	Total EWR flows (MCM)	Total (%nMAR)	Sep(m ³ /s)		Feb		
							90%	60%	90%	60%	
U80E-05028											
C	27.8	18.1	3.91	14.1	6.08	21.9	0.024	0.058	0.058	0.108	

Table 1.112: U8.3 (U80E-05212, U80F-05258, 05301)

REC (EWR)	nMAR (MCM)	pMAR (MCM)	Low EWR flows (MCM)	Low EWR flows (%nMAR)	Total EWR flows (MCM)	Total (%nMAR)	Sep(m ³ /s)		Feb(m ³ /s)		
							90%	60%	90%	60%	
U80E-05212											
B	11.2	10.6	3.01	26.8	4.3	38.4	0.014	0.034	0.022	0.054	
U80F-05258											
B*	42.6	32.2	5.88	13.8	10.27	24.1	0.082	0.165	0.132	0.182	
U80F-05301											
B	7.2	7.1	1.30	18	2.11	29.1	0.011	0.017	0.012	0.029	

IUA U8 SC

IUA SC SOUTHERN COASTAL

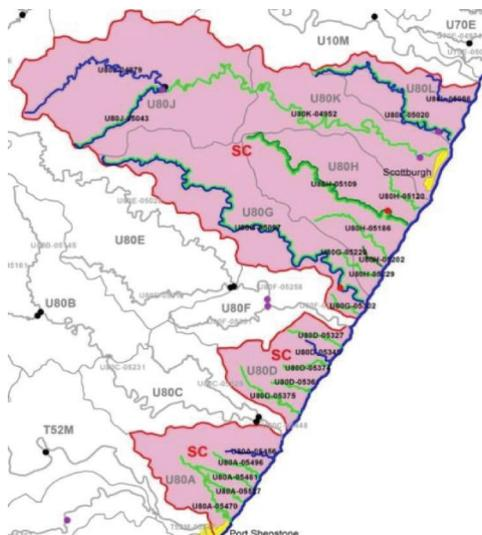


Table 1.113: IUA U8

RU	SQ	River	PES	REC	TEC	PR
RU SC 3	U80G-05097	Fafa	B/C	B	B	2
RU SC 4	U80H-05109	Mzinto	C/D	C	C	2
RU SC 5	U80J-04979	Mpambanyoni	B	B	B	2
	U80J-05043	Ndonyane	B/C	B	B/C	
RU SC 6	U80K-04952	Mpambanyoni	C	B	C	2
RU SC 7	U80L-05020	aMahlongwa	B/C	B	B/C	2

Table 1.114: RU SC 3

REC (EWR)	nMAR (MCM)	pMAR (MCM)	Low EWR flows (MCM)	Low EWR flows (%nMAR)	Total EWR flows (MCM)	Total (%nMAR)	Sep(m ³ /s)		Feb(m ³ /s)	
							90%	60%	90%	60%
U80G-05097										
B	46.4	38.6	8.76	18.9	14.02	30.2	0.038	0.113	0.134	0.216

Table 1.115: RU SC 4

REC (EWR)	nMAR (MCM)	pMAR (MCM)	Low EWR flows (MCM)	Low EWR flows (%nMAR)	Total EWR flows (MCM)	Total (%nMAR)	Sep(m ³ /s)		Feb(m ³ /s)	
							90%	60%	90%	60%
U80H-05109										
C/D	22.9	19.9	3.17	13.9	5.75	25.1	0.01	0.031	0.019	0.05

Table 1.116: RU SC 5 (U80J-0497, 05043)

REC (EWR)	nMAR (MCM)	pMAR (MCM)	Low EWR flows (MCM)	Low EWR flows (%nMAR)	Total EWR flows (MCM)	Total (%nMAR)	Sep(m ³ /s)		Feb(m ³ /s)	
							90%	60%	90%	60%
U80J-0497										
B	12.6	10.2	3.09	24.5	4.55	36.1	0.015	0.034	0.023	0.057
U80J-05043										
B/C	6.5	5.7	1.29	19.7	2.04	31.3	0.012	0.017	0.011	0.022

Table 1.117: SC 6 (U80K-04952)

REC (EWR)	nMAR (MCM)	pMAR (MCM)	Low EWR flows (MCM)	Low EWR flows (%nMAR)	Total EWR flows (MCM)	Total (%nMAR)	Sep(m ³ /s)		Feb	
							90%	60%	90%	60%
U80K-04952										
C	58.0	53.1	5.79	10	11.72	20.2	0.084	0.164	0.148	0.178

Table 1.118: RU SC 7 (U80L-05020)

REC (EWR)	nMAR (MCM)	pMAR (MCM)	Low EWR flows (MCM)	Low EWR flows (%nMAR)	Total EWR flows (MCM)	Total (%nMAR)	Sep(m ³ /s)		Feb(m ³ /s)	
							90%	60%	90%	60%
U80L-05020										
B/C	10.5	10.1	2.55	24.3	3.73	35.6	0.014	0.04	0.019	0.058

2. SURFACE WATER QUALITY COMPONENT FOR RIVERS AT EWR SITES

MTAMVUNA (T4): RIVER CATCHMENT

Table 2.1: EWR Mt_R_EWR1: Water quality EcoSpecs and TPCs (PES and TEC: A/B)

River: Mtamvuna		PES: A/B Category
Monitoring site: T4H001Q01		
Water quality metrics	EcoSpecs	TPC
Inorganic salts^(a)		
MgSO ₄	The 95 th percentile of the data must be ≤ 16 mg/L.	The 95 th percentile of the data must be 13 – 16 mg/L.
Na ₂ SO ₄	The 95 th percentile of the data must be ≤ 20 mg/L.	The 95 th percentile of the data must be 16 – 20 mg/L.
MgCl ₂	The 95 th percentile of the data must be ≤ 15 mg/L.	The 95 th percentile of the data must be 12 – 15 mg/L.
CaCl ₂	The 95 th percentile of the data must be ≤ 21 mg/L.	The 95 th percentile of the data must be 17 – 21 mg/L.
NaCl	The 95 th percentile of the data must be ≤ 45 mg/L.	The 95 th percentile of the data must be 36 – 45 mg/L.
CaSO ₄	The 95 th percentile of the data must be ≤ 351 mg/L.	The 95 th percentile of the data must be 280 – 351 mg/L.
Physical variables		
Electrical Conductivity	The 95 th percentile of the data must be ≤ 30 mS/m.	The 95 th percentile of the data must be 24 – 30 mS/m.
pH	The 5 th percentile of the data must be 5.9 – 6.5, and the 95 th percentile 7.6 – 8.0.	The 5 th percentile of the data must be < 6.1 and > 6.3, and the 95 th percentile must be < 7.8 and > 8.2
Temperature ^(b)	Small deviation from the natural temperature range.	Initiate baseline monitoring for this variable.
Dissolved oxygen ^(b)	The 5 th percentile of the data must be ≥ 7.5 mg/L.	The 5 th percentile of the data must be 7.8 – 7.5 mg/L. Initiate baseline monitoring for this variable.

River: Mtamvuna		PES: A/B Category
Monitoring site: T4H001Q01		
Water quality metrics	EcoSpecs	TPC
Turbidity ^(b)	Moderate changes to the catchment land-use resulting in <u>temporary</u> unnaturally high sediment loads and high turbidities.	Initiate baseline monitoring for this variable.
Nutrients		
Total Inorganic Nitrogen (TIN-N)	The 50 th percentile of the data must be ≤ 0.7 mg/L.	The 50 th percentile of the data must be 0.55 – 0.7 mg/L.
PO ₄ -P	The 50 th percentile of the data must be ≤ 0.020 mg/L.	The 50 th percentile of the data must be 0.016 – 0.020 mg/L.
Response variables		
Chl-a phytoplankton ^(b)	The 50 th percentile of the data must be <15 µg/L.	The 50 th percentile of the data must be 12 – 15 µg/L.
Chl-a periphyton ^(b)	The 50 th percentile of the data must be ≤ 21 mg/m ² .	The 50 th percentile of the data must be 17 – 21 mg/m ² .
Toxics^(b)		
Toxics	The 95 th percentile of the data must be within the TWQR as stated in DWAF (1996c) or the A category boundary as stated in DWAF (2008b).	An impact is expected if the 95 th percentile of the data exceeds the Target Water Quality Range (TWQR) as stated in DWAF (1996c) or the upper limit of the A category boundary as stated in DWAF (2008b).

(a) To be generated using Tool for TEACHA (if available) when the TPC for Electrical Conductivity is exceeded or salt pollution expected.

(b) No data were available for this assessment. All EcoSpecs and TPCs need verification as based on expert judgement.

UMZIMKULU (T4): RIVER CATCHMENT

Source: Water quality assessment was conducted as part of the Mzimkhulu River Catchment Water Resources Study: Riverine Ecological Requirements study (DWA, 2011c). EcoSpecs and TPCs are taken from DWA (2011c).

Model: PAI model (DWAF, 2008b).

Users: Irrigation; erosion.

Water quality issue: Nutrients, salts, turbidity.

Table 2.2: MZEWR2i: Water quality EcoSpecs and TPCs (PES and TEC: A)

River: Umzimkulu		PES: A Category
Monitoring site: T5H004Q01		
Water quality metrics	EcoSpecs	TPC
Physical variables		
Electrical Conductivity	30 mS/m at 95 th percentile.	95 th percentile should not exceed 24 mS/m.
pH	pH 6.5 – 8.8: 5 th and 95 th percentiles must not fall outside of this range.	5 th percentile should not be less than 6.7 and the 95 th percentile should not be greater than 8.6.
Turbidity	Turbidity should not display more than a small change from natural conditions (i.e. should not exceed rating category 1 of default DWS categories).	As no data is currently available, initiate baseline monitoring of this parameter to establish TPC.
Nutrients		
Total Inorganic Nitrogen (TIN-N)	0.25 mg/L at 50 th percentile.	50 th percentile value should not exceed 0.2 mg/L

River: Umzimkulu		PES: A Category
Monitoring site: T5H004Q01		
Water quality metrics	EcoSpecs	TPC
PO ₄ -P	0.027 mg/L at 50th percentile.	50 th percentile value should not exceed 0.022 mg/ L

Note – Due to insufficient data, EcoSpecs and TPCs could not be determined for toxics and response variables. Concerns over the utilisation of DWS data with TEACHA software have also resulted in Electrical Conductivity being used as a surrogate for inorganic salts. Salts are however not anticipated to be a problem in this catchment. No Temperature data is available, though no significant thermal impacts are currently noted in the catchment.

Table 2.3: MzEWR17i: Water quality EcoSpecs and TPCs (PES and TEC: A/B - B)

River: Umzimkulu		PES: A/B – B Category
Monitoring site: T5H0124Q01		
Water quality metrics	EcoSpecs	TPC
Physical variables		
Electrical Conductivity	No baseline data exists for this section of the river. Values should however not exceeds the default threshold for a small to moderate change from natural – i.e. 55 mS/m at 95 th percentile	TPC calculated based on default tables – 44 mS/m. Initiate baseline monitoring for this variable.
pH	No baseline data exists for this section of the river. Values should however not exceeds the default threshold for a small to moderate change from natural, i.e. pH 5.9 at 5 th percentile and 8.8 at 95 th percentile.	TPC calculated based on default tables – 6.25 at 5 th percentile and 8.36 at 95 th percentile. Initiate baseline monitoring for this variable.
Turbidity	No baseline data exists for this section of the river. Values should however not exceeds the default threshold for a small to moderate change from natural (as assessed in the default tables).	No quantitative classes exist for this variable – TPC is meaningless to assess. Initiate baseline monitoring for this variable.
Nutrients		
Total Inorganic Nitrogen (TIN-N)	No baseline data exists for this section of the river. Values should however not exceeds the default threshold for a small to moderate change from natural – i.e. 0.7 mg/L at 50 th percentile	TPC calculated based on default tables – 0.56 mg/L. Initiate baseline monitoring for this variable.
PO ₄ -P	No baseline data exists for this section of the river. Values should however not exceeds the default threshold for a moderate change from natural – i.e. 0.015 mg/L at 50 th percentile	TPC calculated based on default tables – 0.012 mg/L. Initiate baseline monitoring for this variable.

Note – Due to an absence of data for this section of the river, baseline conditions at this site could not be assessed and thus EcoSpecs and TPCs could not be determined. Values have been calculated based on the default rating table according to the overall assessed PES rating at this site.

Table 2.4: MRU MzC (MzEWR6i): Water quality EcoSpecs and TPCs (PES and TEC: A/B)

River: Umzimkulu		PES: A/B Category
Monitoring site: none		
Water quality metrics	EcoSpecs	TPC
Physical variables		
Electrical Conductivity	No baseline data exists for this section of the river. Values should however not exceeds the default threshold for a small to moderate change from natural – i.e. 55 mS/m at 95 th percentile	TPC calculated based on default tables – 44 mS/m. Initiate baseline monitoring for this variable.
pH	No baseline data exists for this section of the river. Values should however not exceeds the default threshold for a small to moderate change from natural, i.e. pH 5.9 at 5 th percentile and 8.8 at 95 th percentile.	TPC calculated based on default tables – 6.25 at 5 th percentile and 8.36 at 95 th percentile. Initiate baseline monitoring for this variable.

River: Umzimkulu		PES: A/B Category
Monitoring site: none		
Water quality metrics	EcoSpecs	TPC
Turbidity	No baseline data exists for this section of the river. Values should however not exceed the default threshold for a small to moderate change from natural (as assessed in the default tables).	No quantitative classes exist for this variable – TPC is meaningless to assess. Initiate baseline monitoring for this variable.
Nutrients		
Total Inorganic Nitrogen (TIN-N)	No baseline data exists for this section of the river. Values should however not exceed the default threshold for a small to moderate change from natural – i.e. 0.7 mg/L at 50 th percentile	TPC calculated based on default tables – 0.56 mg/L. Initiate baseline monitoring for this variable.
PO ₄ -P	No baseline data exists for this section of the river. Values should however not exceed the default threshold for a moderate change from natural – i.e. 0.015 mg/L at 50 th percentile	TPC calculated based on default tables – 0.012 mg/L. Initiate baseline monitoring for this variable.

Note – Due to an absence of data for this section of the river, baseline conditions at this site could not be assessed and thus EcoSpecs and TPCs could not be determined. Values have been calculated based on the default rating table according to the overall assessed PES rating at this site.

uMKHOMAZI (U1): RIVER CATCHMENT

Source: Water quality assessment was conducted as part of the 2012-2015 Mvoti to Umzimkulu WMA Comprehensive Reserve study (DWS, 2014b). Source data includes a GE layer of land use information from Umgeni Water. **Model:** PAI model (DWAf, 2008b). **Users:** Some agriculture; extensive erosion. **Water quality issue:** Turbidity.

Table 2.5: MRU uMkhomazi B.2: Water quality EcoSpecs and TPCs (PES and TEC: A/B)

River: uMkhomazi		PES: A/B Category
Monitoring site: RMK002 or U1H005Q01		
Water quality metrics	EcoSpecs	TPC
Inorganic salts^(a)		
MgSO ₄	The 95 th percentile of the data must be ≤ 16 mg/L.	The 95 th percentile of the data must be 13 – 16 mg/L.
Na ₂ SO ₄	The 95 th percentile of the data must be ≤ 20 mg/L.	The 95 th percentile of the data must be 16 – 20 mg/L.
MgCl ₂	The 95 th percentile of the data must be ≤ 15 mg/L.	The 95 th percentile of the data must be 12 – 15 mg/L.
CaCl ₂	The 95 th percentile of the data must be ≤ 21 mg/L.	The 95 th percentile of the data must be 17 – 21 mg/L.
NaCl	The 95 th percentile of the data must be ≤ 45 mg/L.	The 95 th percentile of the data must be 36 – 45 mg/L.
CaSO ₄	The 95 th percentile of the data must be ≤ 351 mg/L.	The 95 th percentile of the data must be 280 – 351 mg/L.
Physical variables		
Electrical Conductivity	The 95 th percentile of the data must be ≤ 30 mS/m.	The 95 th percentile of the data must be 24 – 30 mS/m.
pH	The 5 th percentile of the data must be 5.9 – 6.5, and the 95 th percentile 8.0 – 8.8.	The 5 th percentile of the data must be < 6.1 and > 6.3, and the 95 th percentile must be < 8.2 and > 8.6.
Temperature ^(b)	Natural temperature range.	Initiate baseline monitoring for this variable.
Dissolved oxygen ^(b)	The 5 th percentile of the data must be ≥ 7.5 mg/L.	The 5 th percentile of the data must be 7.8 – 7.5 mg/L. Initiate baseline monitoring for this variable.

River: uMkhomazi		PES: A/B Category
Monitoring site: RMK002 or U1H005Q01		
Water quality metrics	EcoSpecs	TPC
Turbidity ^(b)	Changes in turbidity are related to minor man-made modifications. Some silting of habitats is expected.	Initiate baseline monitoring for this variable.
Nutrients		
Total Inorganic Nitrogen (TIN-N)	The 50 th percentile of the data must be ≤ 0.25 mg/L.	The 50 th percentile of the data must be 0.2 – 0.25 mg/L.
PO ₄ -P	The 50 th percentile of the data must be ≤ 0.015 mg/L.	The 50 th percentile of the data must be 0.012 – 0.015 mg/L.
Response variables		
Chl-a phytoplankton ^(b)	The 50 th percentile of the data must be < 15 µg/L.	The 50 th percentile of the data must be 12 – 15 µg/L.
Chl-a periphyton ^(b)	The 50 th percentile of the data must be ≤ 12 mg/m ² .	The 50 th percentile of the data must be 10 – 12 mg/m ² .
Toxics		
Ammonia (NH ₃ -N)	The 95 th percentile of the data must be ≤ 0.044 mg/L.	The 50 th percentile of the data must be 0.035 – 0.044 mg/L.
Mercury	The 95 th percentile of the data must be ≤ 0.001 mg/L.	The 95 th percentile of the data must be 0.000 8 – 0.001 mg/L.
Other toxics	The 95 th percentile of the data must be within the TWQR as stated in DWAF (1996c) or the A category boundary as stated in DWAF (2008b).	An impact is expected if the 95 th percentile of the data exceeds the TWQR as stated in DWAF (1996c) or the upper limit of the A category boundary as stated in DWAF (2008b).

(a) To be generated using Tool for TEACHA (if available) when the TPC for Electrical Conductivity is exceeded or salt pollution expected.

(b) No data were available for this assessment. All EcoSpecs and TPCs need verification as based on expert judgement.

Table 2.6: MRU uMkhomazi C: Water quality EcoSpecs and TPCs (PES and TEC: A/B)

River: uMkhomazi		PES: A/B Category
Monitoring site: RMK004		
Water quality metrics	EcoSpecs	TPC
Inorganic salts^(a)		
MgSO ₄	The 95 th percentile of the data must be ≤ 16 mg/L.	The 95 th percentile of the data must be 13 – 16 mg/L.
Na ₂ SO ₄	The 95 th percentile of the data must be ≤ 20 mg/L.	The 95 th percentile of the data must be 16 – 20 mg/L.
MgCl ₂	The 95 th percentile of the data must be ≤ 15 mg/L.	The 95 th percentile of the data must be 12 – 15 mg/L.
CaCl ₂	The 95 th percentile of the data must be ≤ 21 mg/L.	The 95 th percentile of the data must be 17 – 21 mg/L.
NaCl	The 95 th percentile of the data must be ≤ 45 mg/L.	The 95 th percentile of the data must be 36 – 45 mg/L.
CaSO ₄	The 95 th percentile of the data must be ≤ 351 mg/L.	The 95 th percentile of the data must be 280 – 351 mg/L.
Physical variables		
Electrical Conductivity	The 95 th percentile of the data must be ≤ 30 mS/m.	The 95 th percentile of the data must be 24 – 30 mS/m.
pH	The 5 th and 95 th percentiles of the data must range from 6.5 to 8.0.	The 5 th and 95 th percentiles of the data must be < 6.7 and > 7.8.
Temperature ^(b)	Natural temperature range.	Initiate baseline monitoring for this variable.

River: uMkhomazi		PES: A/B Category
Monitoring site: RMK004		
Water quality metrics	EcoSpecs	TPC
Dissolved oxygen ^(b)	The 5 th percentile of the data must be ≥ 7.5 mg/L.	The 5 th percentile of the data must be 7.8 – 7.5 mg/L. Initiate baseline monitoring for this variable.
Turbidity ^(b)	Changes in turbidity are related to minor man-made modifications. Some silting of habitats are expected.	Initiate baseline monitoring for this variable.
Nutrients		
Total Inorganic Nitrogen (TIN-N)	The 50 th percentile of the data must be ≤ 0.25 mg/L.	The 50 th percentile of the data must be 0.2 – 0.25 mg/L.
PO ₄ -P	The 50 th percentile of the data must be ≤ 0.015 mg/L.	The 50 th percentile of the data must be 0.012 – 0.015 mg/L.
Response variables		
Chl- <i>a</i> phytoplankton ^(b)	The 50 th percentile of the data must be < 15 μ g/L.	The 50 th percentile of the data must be 12 – 15 μ g/L.
Chl- <i>a</i> periphyton ^(b)	The 50 th percentile of the data must be ≤ 12 mg/m ² .	The 50 th percentile of the data must be 10 – 12 mg/m ² .
Toxics		
Ammonia (NH ₃ -N)	The 95 th percentile of the data must be ≤ 0.073 mg/L.	The 50 th percentile of the data must be 0.058 – 0.073 mg/L.
Lead (moderate / hard water)	The 95 th percentile of the data must be ≤ 0.005 mg/L.	The 95 th percentile of the data must be 0.004 – 0.005 mg/L.
Other toxics	The 95 th percentile of the data must be within the TWQR as stated in DWAF (1996c) or the A category boundary as stated in DWAF (2008b).	An impact is expected if the 95 th percentile of the data exceeds the TWQR as stated in DWAF (1996c) or the upper limit of the A category boundary as stated in DWAF (2008b).

(a) To be generated using Tool for TEACHA (if available) when the TPC for Electrical Conductivity is exceeded or salt pollution expected.

(b) No data were available for this assessment. All EcoSpecs and TPCs need verification as based on expert judgement.

Table 2.7: MRU uMkhomazi D: Mk_I_EWR2: Water quality EcoSpecs and TPCs (PES and TEC: A/B)

River: uMkhomazi		PES: A/B Category
Monitoring site: U1H009Q01 or U1H006Q01		
Water quality metrics	EcoSpecs	TPC
Inorganic salts^(a)		
MgSO ₄	The 95 th percentile of the data must be ≤ 16 mg/L.	The 95 th percentile of the data must be 13 – 16 mg/L.
Na ₂ SO ₄	The 95 th percentile of the data must be ≤ 20 mg/L.	The 95 th percentile of the data must be 16 – 20 mg/L.
MgCl ₂	The 95 th percentile of the data must be ≤ 15 mg/L.	The 95 th percentile of the data must be 12 – 15 mg/L.
CaCl ₂	The 95 th percentile of the data must be ≤ 21 mg/L.	The 95 th percentile of the data must be 17 – 21 mg/L.
NaCl	The 95 th percentile of the data must be ≤ 45 mg/L.	The 95 th percentile of the data must be 36 – 45 mg/L.
CaSO ₄	The 95 th percentile of the data must be ≤ 351 mg/L.	The 95 th percentile of the data must be 280 – 351 mg/L.
Physical variables		

River: uMkhomazi		PES: A/B Category
Monitoring site: U1H009Q01 or U1H006Q01		
Water quality metrics	EcoSpecs	TPC
Electrical Conductivity	The 95 th percentile of the data must be ≤ 55 mS/m.	The 95 th percentile of the data must be 44 – 55 mS/m.
pH	The 5 th percentile of the data must be 5.9 – 6.5, and the 95 th percentile 7.6 – 8.8.	The 5 th percentile of the data must be < 6.1 and > 6.3 , and the 95 th percentile must be < 7.8 and > 8.6 .
Temperature ^(b)	Natural temperature range.	Initiate baseline monitoring for this variable.
Dissolved oxygen ^(b)	The 5 th percentile of the data must be ≥ 7.5 mg/L.	The 5 th percentile of the data must be 7.8 – 7.5 mg/L. Initiate baseline monitoring for this variable.
Turbidity ^(b)	Changes in turbidity are related to minor man-made modifications. Some silting of habitats are expected.	Initiate baseline monitoring for this variable.
Total Inorganic Nitrogen (TIN-N)	The 50 th percentile of the data must be ≤ 0.25 mg/L.	The 50 th percentile of the data must be 0.2 – 0.25 mg/L.
PO ₄ -P	The 50 th percentile of the data must be ≤ 0.015 mg/L.	The 50 th percentile of the data must be 0.012 – 0.015 mg/L.
Response variables		
Chl-a phytoplankton ^(b)	The 50 th percentile of the data must be < 15 $\mu\text{g/L}$.	The 50 th percentile of the data must be 12 – 15 $\mu\text{g/L}$.
Chl-a periphyton ^(b)	The 50 th percentile of the data must be ≤ 12 mg/m ² .	The 50 th percentile of the data must be 10 – 12 mg/m ² .
Toxics		
Other toxics	The 95 th percentile of the data must be within the TWQR as stated in DWAF (1996c) or the A category boundary as stated in DWAF (2008b).	An impact is expected if the 95 th percentile of the data exceeds the TWQR as stated in DWAF (1996c) or the upper limit of the A category boundary as stated in DWAF (2008b).

(a) To be generated using Tool for TEACHA (if available) when the TPC for Electrical Conductivity is exceeded or salt pollution expected.

(b) No data were available for this assessment. All EcoSpecs and TPCs need verification as based on expert judgement.

uMGENI (U2): RIVER CATCHMENT

Source: Water quality assessment was conducted as part of the 2012-2015Mvoti to Umzimkulu WMA Comprehensive Reserve study (DWS, 2014b). Source data includes a GE layer of land use information from Umgeni Water.

Model: PAI model (DWAf, 2008b).

Users: Agriculture; chicken farms; dairy; piggeries; hiking, camping, climbing and fishing in upper reaches.

Water quality issue: Nutrients, faecal coliforms/*E. coli*.

Table 2.8: MRU uMnA: Mg_R_EWR1 Water quality EcoSpecs and TPCs (PES and TEC: A/B)

River: uMngeni		PES: A/B Category
Monitoring site: RMG001		
Water quality metrics	EcoSpecs	TPC
Inorganic salts^(a)		
MgSO ₄	The 95 th percentile of the data must be ≤ 16 mg/L.	The 95 th percentile of the data must be 13 – 16 mg/L.
Na ₂ SO ₄	The 95 th percentile of the data must be ≤ 20 mg/L.	The 95 th percentile of the data must be 16 – 20 mg/L.
MgCl ₂	The 95 th percentile of the data must be ≤ 15 mg/L.	The 95 th percentile of the data must be 12 – 15 mg/L.
CaCl ₂	The 95 th percentile of the data must be ≤ 21 mg/L.	The 95 th percentile of the data must be 17 – 21 mg/L.
NaCl	The 95 th percentile of the data must be ≤ 45 mg/L.	The 95 th percentile of the data must be 36 – 45 mg/L.
CaSO ₄	The 95 th percentile of the data must be ≤ 351 mg/L.	The 95 th percentile of the data must be 280 – 351 mg/L.
Physical variables		
Electrical Conductivity	The 95 th percentile of the data must be ≤ 30 mS/m.	The 95 th percentile of the data must be 24 – 30 mS/m.
pH	The 5 th percentile of the data must be 6.5 – 8.0, and the 95 th percentile 8.0 – 8.8.	The 5 th percentile of the data must be < 6.3 and > 7.8, and the 95 th percentile must be < 8.2 and > 8.6.
Temperature ^(b)	Small deviation from the natural temperature range.	Initiate baseline monitoring for this variable.
Dissolved oxygen ^(b)	The 5 th percentile of the data must be ≥ 7.0 mg/L.	The 5 th percentile of the data must be 7.2 – 7.0 mg/L. Initiate baseline monitoring for this variable.
Turbidity ^(b)	Vary by a small amount from the natural turbidity range; minor silting of instream habitats acceptable.	Initiate baseline monitoring for this variable.
Nutrients		
Total Inorganic Nitrogen (TIN-N)	The 50 th percentile of the data must be ≤ 0.7 mg/L.	The 50 th percentile of the data must be 0.55 – 0.7 mg/L.
PO ₄ -P	The 50 th percentile of the data must be ≤ 0.015 mg/L.	The 50 th percentile of the data must be 0.012 – 0.015 mg/L.
Response variables		
Chl-a phytoplankton ^(b)	The 50 th percentile of the data must be <10 µg/L.	The 50 th percentile of the data must be 8 – 10 µg/L.
Chl-a periphyton ^(b)	The 50 th percentile of the data must be ≤ 12 mg/m ² .	The 50 th percentile of the data must be 10 – 12 mg/m ² .
Toxics		

River: uMngeni		PES: A/B Category
Monitoring site: RMG001		
Water quality metrics	EcoSpecs	TPC
Ammonia (NH ₃ -N)	The 95 th percentile of the data must be ≤ 0.1 mg/L.	The 95 th percentile of the data must be 0.08 – 0.1 mg/L.
Ammonia (NH ₃ -N)	The 95 th percentile of the data must be ≤ 0.1 mg/L.	The 95 th percentile of the data must be 0.08 – 0.1 mg/L.
Other toxics ^(b)	The 95 th percentile of the data must be within the TWQR as stated in DWAF (1996c) or the A category boundary as stated in DWAF (2008b).	An impact is expected if the 95 th percentile of the data exceeds the TWQR as stated in DWAF (1996c) or the upper limit of the A category boundary as stated in DWAF (2008b).

- (a) To be generated using Tool for TEACHA (if available) when the TPC for Electrical Conductivity is exceeded or salt pollution expected.
- (b) No data were available for this assessment. All EcoSpecs and TPCs need verification as based on expert judgement

Table 2.9: Mg_R_EWR3: Water quality EcoSpecs and TPCs (PES and TEC: B)

River: uMngeni		PES: B Category
Monitoring site: U2H006Q01		
Water quality metrics	EcoSpecs	TPC
Inorganic salts^(a)		
MgSO ₄	The 95 th percentile of the data must be ≤ 16 mg/L.	The 95 th percentile of the data must be 13 – 16 mg/L.
Na ₂ SO ₄	The 95 th percentile of the data must be ≤ 20 mg/L.	The 95 th percentile of the data must be 16 – 20 mg/L.
MgCl ₂	The 95 th percentile of the data must be ≤ 15 mg/L.	The 95 th percentile of the data must be 12 – 15 mg/L.
CaCl ₂	The 95 th percentile of the data must be ≤ 21 mg/L.	The 95 th percentile of the data must be 17 – 21 mg/L.
NaCl	The 95 th percentile of the data must be ≤ 45 mg/L.	The 95 th percentile of the data must be 36 – 45 mg/L.
CaSO ₄	The 95 th percentile of the data must be ≤ 351 mg/L.	The 95 th percentile of the data must be 280 – 351 mg/L.
Physical variables		
Electrical Conductivity	The 95 th percentile of the data must be ≤ 30 mS/m.	The 95 th percentile of the data must be 24 – 30 mS/m.
pH	The 5 th and 95 th percentiles of the data must be 6.5 – 8.0	The 5 th and 95 th percentile of the data must be < 6.7 and > 7.8
Temperature ^(b)	Small deviation from the natural temperature range.	Initiate baseline monitoring for this variable.
Dissolved oxygen ^(b)	The 5 th percentile of the data must be ≥ 7.0 mg/L.	The 5 th percentile of the data must be 7.2 – 7.0 mg/L. Initiate baseline monitoring for this variable.
Turbidity ^(b)	Vary by a small amount from the natural turbidity range; minor silting of instream habitats acceptable	Initiate baseline monitoring for this variable.
Nutrients		
Total Inorganic Nitrogen (TIN-N)	The 50 th percentile of the data must be ≤ 0.7 mg/L.	The 50 th percentile of the data must be 0.55 – 0.7 mg/L.
PO ₄ -P	The 50 th percentile of the data must be ≤ 0.015 mg/L.	The 50 th percentile of the data must be 0.012 – 0.015 mg/L.
Response variables		
Chl-a phytoplankton ^(b)	The 50 th percentile of the data must be <10 µg/L.	The 50 th percentile of the data must be 8 – 10 µg/L.
Chl-a periphyton ^(b)	The 50 th percentile of the data must be ≤ 21 mg/m ² .	The 50 th percentile of the data must be 17 – 21 mg/m ² .
Toxics		
Toxics ^(b)	The 95 th percentile of the data must be within the TWQR as stated in DWAF (1996c) or the A category boundary as stated in DWAF (2008b).	An impact is expected if the 95 th percentile of the data exceeds the as stated in DWAF (1996c) or the upper limit of the A category boundary as stated in DWAF (2008b).

(a) To be generated using Tool for TEACHA (if available) when the TPC for Electrical Conductivity is exceeded or salt pollution expected.

(b) No data were available for this assessment. All EcoSpecs and TPCs need verification as based on expert judgement.

Table 2.10: Mg_I_EWR2: Water quality EcoSpecs and TPCs (C/D Category PES and TEC)

River: uMngeni		PES: C/D Category
Monitoring site: RMG008		
Water quality metrics	EcoSpecs	TPC
Inorganic salts^(a)		
MgSO ₄	The 95 th percentile of the data must be ≤ 16 mg/L.	The 95 th percentile of the data must be 13 – 16 mg/L.
Na ₂ SO ₄	The 95 th percentile of the data must be ≤ 20 mg/L.	The 95 th percentile of the data must be 16 – 20 mg/L.
MgCl ₂	The 95 th percentile of the data must be ≤ 15 mg/L.	The 95 th percentile of the data must be 12 – 15 mg/L.
CaCl ₂	The 95 th percentile of the data must be ≤ 21 mg/L.	The 95 th percentile of the data must be 17 – 21 mg/L.
NaCl	The 95 th percentile of the data must be ≤ 45 mg/L.	The 95 th percentile of the data must be 36 – 45 mg/L.
CaSO ₄	The 95 th percentile of the data must be ≤ 351 mg/L.	The 95 th percentile of the data must be 280 – 351 mg/L.
Physical variables		
Electrical Conductivity	The 95 th percentile of the data must be ≤ 30 mS/m.	The 95 th percentile of the data must be 24 – 30 mS/m.
pH	The 5 th percentile of the data must be 6.5 – 8.0, and the 95 th percentile 8.0 – 8.8	The 5 th percentile of the data must be < 6.3 and > 7.8, and the 95 th percentile must be < 8.2 and > 8.6
Temperature ^(b)	Small deviation from the natural temperature range.	Initiate baseline monitoring for this variable.
Dissolved oxygen ^(b)	The 5 th percentile of the data must be ≥ 7.0 mg/L.	The 5 th percentile of the data must be 7.2 – 7.0 mg/L. Initiate baseline monitoring for this variable.
Turbidity ^(b)	Vary by a small amount from the natural turbidity range; minor silting of instream habitats acceptable	Initiate baseline monitoring for this variable.
Nutrients		
Total Inorganic Nitrogen (TIN-N)	The 50 th percentile of the data must be ≤ 0.85 mg/L.	The 50 th percentile of the data must be 0.68 – 0.85 mg/L.
PO ₄ -P	The 50 th percentile of the data must be ≤ 0.075 mg/L.	The 50 th percentile of the data must be 0.06 – 0.075 mg/L.
Response variables		
Chl-a phytoplankton ^(b)	The 50 th percentile of the data must be <20 µg/L.	The 50 th percentile of the data must be 16 – 20 µg/L.
Chl-a periphyton ^(b)	The 50 th percentile of the data must be ≤ 52.5 mg/m ² .	The 50 th percentile of the data must be 42 – 52.5 mg/m ² .
Toxics		
Ammonia (NH ₃ -N)	The 95 th percentile of the data must be ≤ 0.1 mg/L.	The 95 th percentile of the data must be 0.08 – 0.1 mg/L.
Aluminium	The 95 th percentile of the data must be ≤ 0.02 mg/L (Chronic Effects Value (CEV) value for pH > 6.5).	The 95 th percentile of the data must be 0.016 – 0.020 mg/L.
Mercury	The 95 th percentile of the data must be ≤ 0.000 525 mg/L.	The 95 th percentile of the data must be 0.000 42 – 0.000 525 mg/L.
Other toxics ^(b)	The 95 th percentile of the data must be within the TWQR as stated in DWAF (1996c) or the A category boundary as stated in DWAF (2008b).	An impact is expected if the 95 th percentile of the data exceeds the TWQR as stated in DWAF (1996c) or the upper limit of the A category boundary as stated in DWAF (2008b).

(a) To be generated using Tool for TEACHA (if available) when the TPC for Electrical Conductivity is exceeded or salt pollution expected.

Table 2.11: Mg_R_EWR4: Water quality EcoSpecs and TPCs (PES and TEC: E/F)

River: uMnsunduze		PES: E/F Category
Monitoring site: RMD019		
Water quality metrics	EcoSpecs	TPC
Inorganic salts^(a)		
MgSO ₄	The 95 th percentile of the data must be ≤ 16 mg/L.	The 95 th percentile of the data must be 13 – 16 mg/L.
Na ₂ SO ₄	The 95 th percentile of the data must be ≤ 20 mg/L.	The 95 th percentile of the data must be 16 – 20 mg/L.
MgCl ₂	The 95 th percentile of the data must be ≤ 15 mg/L.	The 95 th percentile of the data must be 12 – 15 mg/L.
CaCl ₂	The 95 th percentile of the data must be ≤ 21 mg/L.	The 95 th percentile of the data must be 17 – 21 mg/L.
NaCl	The 95 th percentile of the data must be ≤ 45 mg/L.	The 95 th percentile of the data must be 36 – 45 mg/L.
CaSO ₄	The 95 th percentile of the data must be ≤ 351 mg/L.	The 95 th percentile of the data must be 280 – 351 mg/L.
Physical variables		
Electrical Conductivity	The 95 th percentile of the data must be ≤ 55 mS/m.	The 95 th percentile of the data must be 44 – 55 mS/m.
pH	The 5 th percentile of the data must be 6.5 – 8.0, and the 95 th percentile 8.0 – 8.8	The 5 th percentile of the data must be < 6.3 and > 7.8, and the 95 th percentile must be < 8.2 and > 8.6
Temperature ^(b)	Minor to moderate changes in temperature experienced.	Initiate baseline monitoring for this variable.
Dissolved oxygen ^(b)	The 5 th percentile of the data must be ≥ 5.0 mg/L.	The 5 th percentile of the data must be 5.2 – 5.0 mg/L. Initiate baseline monitoring for this variable.
Turbidity ^(b)	Increased turbidity levels experienced.	Initiate baseline monitoring for this variable.
Nutrients		
Total Inorganic Nitrogen (TIN-N)	The 50 th percentile of the data must be ≤ 2.5 mg/L.	The 50 th percentile of the data must be 2.0 – 2.5 mg/L.
PO ₄ -P	The 50 th percentile of the data must be ≤ 0.075 mg/L.	The 50 th percentile of the data must be 0.06 – 0.075 mg/L.
Response variables		
Chl-a phytoplankton ^(b)	The 50 th percentile of the data must be < 20 µg/L.	The 50 th percentile of the data must be 16 – 20 µg/L.
Chl-a periphyton ^(b)	The 50 th percentile of the data must be ≤ 52.5 mg/m ² .	The 50 th percentile of the data must be 42 – 52.5 mg/m ² .
Toxics		
Ammonia (NH ₃ -N)	The 95 th percentile of the data must be ≤ 0.1 mg/L.	The 95 th percentile of the data must be 0.08 – 0.1 mg/L.
Aluminium	The 95 th percentile of the data must be ≤ 0.15 mg/L.	The 95 th percentile of the data must be 0.012 – 0.15 mg/L.
Copper ^(c)	The 95 th percentile of the data must be ≤ 0.004 6 mg/L.	The 95 th percentile of the data must be 0.0037 – 0.004 6 mg/L.
Cadmium ^(c)	The 95 th percentile of the data must be ≤ 0.000 95 mg/L.	The 95 th percentile of the data must be 0.00076 – 0.000 95 mg/L.
Lead ^(c)	The 95 th percentile of the data must be ≤ 0.005 mg/L.	The 95 th percentile of the data must be 0.004 – 0.005 mg/L.
Other toxics ^(b)	The 95 th percentile of the data must be within the TWQR as stated in DWAF (1996c) or the A category boundary as stated in DWAF (2008b).	An impact is expected if the 95 th percentile of the data exceeds the TWQR as stated in DWAF (1996c) or the upper limit of the A category boundary as stated in DWAF (2008b).

- (a) To be generated using Tool for TEACHA (if available) when the TPC for Electrical Conductivity is exceeded or salt pollution expected.
 (b) No data were available for this assessment. All EcoSpecs and TPCs need verification as based on expert judgement.
 (c) Moderate hardness (i.e. 60 – 119 mg/L CaCO₃) (DWAF, 2008).

Table 2.12: Mg_I_EWR5: Water quality EcoSpecs and TPCs (PES and TEC: C/D)

River: uMngeni		PES: C/D Category
Monitoring site: U2H055Q01		
Water quality metrics	EcoSpecs	TPC
Inorganic salts^(a)		
MgSO ₄	The 95 th percentile of the data must be ≤ 16 mg/L.	The 95 th percentile of the data must be 13 – 16 mg/L.
Na ₂ SO ₄	The 95 th percentile of the data must be ≤ 20 mg/L.	The 95 th percentile of the data must be 16 – 20 mg/L.
MgCl ₂	The 95 th percentile of the data must be ≤ 15 mg/L.	The 95 th percentile of the data must be 12 – 15 mg/L.
CaCl ₂	The 95 th percentile of the data must be ≤ 21 mg/L.	The 95 th percentile of the data must be 17 – 21 mg/L.
NaCl	The 95 th percentile of the data must be ≤ 45 mg/L.	The 95 th percentile of the data must be 36 – 45 mg/L.
CaSO ₄	The 95 th percentile of the data must be ≤ 351 mg/L.	The 95 th percentile of the data must be 280 – 351 mg/L.
Physical variables		
Electrical Conductivity	The 95 th percentile of the data must be ≤ 55 mS/m.	The 95 th percentile of the data must be 44 – 55 mS/m.
pH	The 5 th percentile of the data must be 6.5 – 8.0, and the 95 th percentile 8.0 – 8.8	The 5 th percentile of the data must be < 6.3 and > 7.8, and the 95 th percentile must be < 8.2 and > 8.6
Temperature ^(b)	A natural temperature range expected.	Initiate baseline monitoring for this variable.
Dissolved oxygen ^(b)	The 5 th percentile of the data must be ≥ 7.0 mg/L.	The 5 th percentile of the data must be 7.2 – 7.0 mg/L. Initiate baseline monitoring for this variable.
Turbidity ^(b)	A small change from present with minor silting of habitats and turbidity loads.	Initiate baseline monitoring for this variable.
Nutrients		
Total Inorganic Nitrogen (TIN-N)	The 50 th percentile of the data must be ≤ 4.0 mg/L.	The 50 th percentile of the data must be 3.2 – 4.0 mg/L.
PO ₄ -P	The 50 th percentile of the data must be ≤ 0.075 mg/L.	The 50 th percentile of the data must be 0.06 – 0.075 mg/L.
Response variables		
Chl-a phytoplankton ^(b)	The 50 th percentile of the data must be <15 µg/L.	The 50 th percentile of the data must be 12 – 15 µg/L.
Chl-a periphyton ^(b)	The 50 th percentile of the data must be ≤ 21 mg/m ² .	The 50 th percentile of the data must be 16.8 – 21 mg/m ² .
Toxics		
Ammonia (NH ₃ -N)	The 95 th percentile of the data must be ≤ 0.1 mg/L.	The 95 th percentile of the data must be 0.08 – 0.1 mg/L.
Other toxics ^(b)	The 95 th percentile of the data must be within the TWQR as stated in DWAF (1996c) or the A category boundary as stated in DWAF (2008b).	An impact is expected if the 95 th percentile of the data exceeds the Target Water Quality Range (TWQR) as stated in DWAF (1996c) or the upper limit of the A category boundary as stated in DWAF (2008b).

- (a) To be generated using Tool for TEACHA (if available) when the TPC for Electrical Conductivity is exceeded or salt pollution expected.
 (b) No data were available for this assessment. All EcoSpecs and TPCs need verification as based on expert judgement.

3. BASIC HUMAN NEEDS

Summary

In total, the BHN Requirements for the entire WMA 11 (for the year of the study - 2013) is estimated at 12,972,388 m³/per annum for the 25 litre limit. The table below provides an estimation of the BHN projection for the future.

Table 3.1 BHN for 25 litre provision limits for selected years

BHNR category	Year (2018) (m ³ per annum)	Year (2023) (m ³ per annum)
25 litre	14,043,924	15,203,970

The above projections assume that there is no additional investment in formal water infrastructure, which is unlikely to be the case. In reality, one should expect that investment in infrastructure will occur and outpace the natural population growth. If this does occur then dependency on natural sources will be reduced.

The above findings are best applied as guidelines values in operational planning. Specifically they should be treated as the minimum river flow volumes, to be guaranteed in any future plans, for each individual catchment or the WMA as a whole. This will ensure that communities, whom are dependent on informal sources, are provided with sufficient supply to ensure their Schedule 1 rights.

Table 3.2: Projected Basic Human Resources Needs including 25 litre criteria

Quaternary catchment	BHNR (25 litres) m ³ per annum	Quaternary catchment	BHNR (25 litres) m ³ per annum	Quaternary catchment	BHNR (25 litres) m ³ per annum
	2018*		2018*		2018*
T40A	124 590	U10A	32 851	U40A	52 027
T40B	105 465	U10B	32 571	U40B	86 641
T40C	228 913	U10C	25 323	U40C	53 540
T40D	425 533	U10D	58 169	U40D	136 577
T40E	434 063	U10E	111 270	U40E	255 915
T40F	187 713	U10F	114 571	U40F	89 954
T40G	189 503	U10G	52 459	U40G	152 177
T51A	7 336	U10H	134 730	U40H	389 703
T51B	5 547	U10J	112 079	U40J	156 768
T51C	100 577	U10K	47 060	U50A	150 681
T51D	7 502	U10L	76 902	U60A	28 961
T51E	23 259	U10M	198 668	U60B	61 536
T51F	6 867	U20A	51 402	U60C	220 885
T51G	9 299	U20B	54 392	U60D	451 796
T51H	204 433	U20C	54 740	U60E	324 617
T51J	165 085	U20D	55 369	U60F	375 569
T52A	165 220	U20E	69 568	U70A	18 690
T52B	172 365	U20F	86 329	U70B	69 539

Quaternary catchment	BHNR (25 litres) m ³ per annum	Quaternary catchment	BHNR (25 litres) m ³ per annum	Quaternary catchment	BHNR (25 litres) m ³ per annum
	2018*		2018*		2018*
T52C	124 559	U20G	148 179	U70C	146 369
T52D	343 696	U20H	176 801	U70D	146 649
T52E	98 370	U20J	574 807	U70E	73 300
T52F	186 338	U20K	123 468	U70F	115 940
T52G	180 183	U20L	335 301	U80A	59 662
T52H	237 293	U20M	961 118	U80B	154 860
T52J	186 208	U30A	397 934	U80C	136 318
T52K	120 202	U30B	429 049	U80D	127 928
T52L	49 340	U30C	164 810	U80E	197 370
T52M	135 672	U30D	116 556	U80F	105 843
		U30E	151 304	U80G	135 871
				U80H	88 675
				U80J	133 242
				U80K	89 814
				U80L	83 598

*2018 was selected, which is a 5 year projection from the initial year of calculation of BHN (2013)

4. GROUNDWATER COMPONENT OF THE RESERVE DETERMINATION — QUANTITY COMPONENT

Table 4.1: Summary of the Reserve (Mvoti to UMzimkhulu Water Management Area)

Groundwater Resource Unit	Catchment	Area(km ²)	Recharge ¹ (Mm ³ /a)	Population ² (Census 2011)	Baseflow ³ (Mm ³ /a)	EWR_MLF ⁴ (Mm ³ /a)	BHN Reserve ⁵ (Mm ³ /a)	Total Reserve (Mm ³ /a)	Reserve % of Recharge
GRU 1	T40A	208	16.03	12218	11.01	18.22	0.15	18.37	114.6
	T40B	278	26.67	10342	14.90	9.78	0.26	10.04	37.65
	T40C	237	17.40	22448	9.07	35.78	0.24	36.02	207.01
GRU 2	T40D	372	19.25	41730	10.27	8.59	0.51	9.10	47.27
	T40E	485	24.96	42566	14.50	72.03	0.54	72.57	290.75
	T40F	335	25.67	18408	17.83	9.33	0.37	9.70	37.79
	T40G	300	18.15	18583	15.46	8.05	0.57	8.62	47.49
	T51A	327	10.16	719	20.71	48.92	0.00	48.92	481.5
	T51B	210	12.55	544	12.02	28.11	0.00	28.11	223.98
GRU 3	T51C	461	33.61	9863	20.92	71.96	0.15	72.11	214.55
	T51D	141	8.67	736	8.69	13.76	0.02	13.78	158.94
	T51E	255	16.19	2281	11.61	25.14	0.12	25.26	156.02
	T51F	306	13.64	673	16.21	21.55	0.00	21.55	158
	T51G	255	23.38	912	12.55	10.61	0.01	10.62	45.42
	T51H	519	27.63	20048	23.25	15.25	0.50	15.75	57
GRU 4	T51J	265	14.55	16189	11.19	7.21	0.19	7.40	50.86
	T52A	382	20.60	16202	16.63	10.65	0.30	10.95	53.2
	T52B	255	14.71	16903	10.49	13.5	0.37	13.87	94.29
GRU 5	T52C	260	11.07	12215	9.69	5.69	0.28	5.97	53.93
	T52D	530	21.60	33704	13.75	131.7	0.41	132.11	611.62
GRU 4	T52E	233	13.99	9647	9.95	5.84	0.28	6.12	43.75
	T52F	417	25.04	18273	17.89	25.69	0.25	25.94	103.59
	T52G	221	14.47	17670	9.59	72.75	0.20	72.95	504.15

Groundwater Resource Unit	Catchment	Area(km ²)	Recharge ¹ (Mm ³ /a)	Population ² (Census 2011)	Baseflow ³ (Mm ³ /a)	EWR_MLF ⁴ (Mm ³ /a)	BHN Reserve ⁵ (Mm ³ /a)	Total Reserve (Mm ³ /a)	Reserve % of Recharge
GRU 5	T52H	344	14.99	23270	8.38	3.5	0.63	4.13	27.55
	T52J	367	19.88	18260	10.77	8.47	0.23	8.70	43.76
	T52K	425	19.61	11787	11.64	2.47	0.28	2.75	14.02
	T52L	178	10.28	4838	7.14	6.65	0.06	6.71	65.27
	T52M	313	15.05	13305	11.55	308.93	0.16	309.09	2053.75
GRU 6	U10A	418	16.20	3221	34.57	74.1	0.03	74.13	457.59
	U10B	392	14.70	3194	28.20	58.81	0.13	58.94	400.95
	U10C	267	14.79	2483	17.04	21.67	0.03	21.70	146.72
	U10D	337	26.92	5704	19.07	15.96	0.13	16.09	59.77
	U10E	327	17.59	10912	19.54	142.5	0.64	143.14	813.76
	U10F	379	21.12	11235	17.29	28.06	0.50	28.56	135.23
	U10G	353	18.79	5144	17.16	14.94	0.03	14.97	79.67
	U10H	458	23.17	13212	20.26	187.83	0.17	188.00	811.39
	U10J	505	22.87	10991	15.71	216.12	0.17	216.29	945.74
	U10K	364	14.82	4615	8.93	9.51	0.03	9.54	64.37
GRU 7	U10L	307	10.05	7541	7.77	7.09	0.09	7.18	71.44
	U10M	280	10.74	19482	9.58	228.94	0.13	229.07	2132.87
	U20A	293	19.24	5041	21.65	8.79	0.02	8.81	45.79
	U20B	353	19.02	5334	19.60	29.17	0.01	29.18	153.42
GRU 8	U20C	279	22.00	5368	14.50	20.83	0.43	21.26	96.64
	U20D	338	18.34	5430	18.07	28.22	0.00	28.22	153.87
	U20E	390	21.84	6822	14.72	69.53	0.07	69.60	318.68
	U20F	435	21.42	8466	17.13	16.03	0.29	16.32	76.19
GRU 9	U20G	494	23.72	14531	16.29	21.93	0.30	22.23	93.71

Groundwater Resource Unit	Catchment	Area(km ²)	Recharge ¹ (Mm ³ /a)	Population ² (Census 2011)	Baseflow ³ (Mm ³ /a)	EWR_MLF ⁴ (Mm ³ /a)	BHN Reserve ⁵ (Mm ³ /a)	Total Reserve (Mm ³ /a)	Reserve % of Recharge
GRU 8	U20H	220	14.62	17338	12.20	10.7	1.41	12.11	82.83
	U20J	678	24.29	56368	21.52	15.42	6.33	21.75	89.54
GRU 9	U20K	271	13.50	12108	10.15	12.51	0.24	12.75	94.44
	U20L	328	12.13	32881	9.73	3.25	0.80	4.05	33.39
	U20M	360	21.60	94251	14.17	97.45	23.65	121.10	560.65
GRU 10	U30A	376	20.03	39023	16.03	11.87	0.26	12.13	60.56
	U30B	222	12.98	42074	9.36	6.47	0.00	6.47	49.85
	U30C	242	13.14	16162	10.38	4.85	0.18	5.03	38.28
	U30D	181	9.36	11430	7.61	3.5	0.09	3.59	38.35
	U30E	291	16.33	14838	12.60	8.24	0.08	8.32	50.95
	U40A	317	22.82	5102	14.70	6.41	0.00	6.41	28.09
	U40B	388	19.74	8496	11.64	10.39	0.23	10.62	53.8
GRU 11	U40C	264	12.85	5250	8.46	9.64	0.02	9.66	75.18
	U40D	267	12.85	13393	8.33	9.19	0.21	9.40	73.15
	U40E	318	13.88	25096	10.04	37.29	0.15	37.44	269.74
	U40F	290	14.61	8821	7.95	2.9	0.09	2.99	20.47
	U40G	253	12.02	14923	8.71	14.44	0.02	14.46	120.3
	U40H	361	15.70	38216	13.86	59.31	0.33	59.64	379.87
	U40J	279	15.25	15373	11.56	39.89	0.10	39.99	262.23
GRU 12	U50A	302	14.38	14776	13.00	6.7	0.05	6.75	46.94
	U60A	105	7.61	2840	4.57	3.93	0.08	4.01	52.69
GRU 13	U60B	316	15.33	6034	9.11	5.92	0.03	5.95	38.81
	U60C	365	14.78	21661	9.86	9.2	1.24	10.44	70.64
	U60D	185	9.70	44305	6.88	1.17	1.06	2.23	22.99
	U60E	280	14.54	31833	10.62	7.02	0.47	7.49	51.51
	U60F	264	17.59	36830	10.78	3.49	11.01	14.50	82.43

Groundwater Resource Unit	Catchment	Area(km ²)	Recharge ¹ (Mm3/a)	Population ² (Census 2011)	Baseflow ³ (Mm3/a)	EWR_MLF ⁴ (Mm3/a)	BHN Reserve ⁵ (Mm3/a)	Total Reserve (Mm3/a)	Reserve % of Recharge
GRU 14	U70A	114	12.43	1833	5.20	5.12	0.00	5.12	41.2
	U70B	272	14.24	6819	8.57	6.09	0.31	6.40	44.94
	U70C	350	14.82	14354	11.74	9.48	0.17	9.65	65.11
	U70D	208	17.58	14381	8.42	5.87	0.12	5.99	34.07
	U70E	87	4.77	7188	3.94	2.88	0.34	3.22	67.51
	U70F	60	3.54	11370	2.68	1.94	0.35	2.29	64.69
	U80A	159	9.90	5851	7.73	3.38	0.15	3.53	35.66
	U80B	339	16.48	15186	9.97	5.74	0.40	6.14	37.26
	U80C	202	9.65	13368	8.63	5.94	0.14	6.08	63
	U80D	121	7.64	12545	5.97	2.64	0.31	2.95	38.61
GRU 15	U80E	415	28.00	19355	13.30	7.9	0.30	8.20	29.29
	U80F	137	7.68	10379	5.59	3.71	0.20	3.91	50.91
	U80G	261	12.51	13324	10.78	10.89	0.13	11.02	88.09
	U80H	244	14.94	8696	11.50	12.63	0.23	12.86	86.08
	U80J	371	14.67	13066	12.05	7.25	0.20	7.45	50.78
	U80K	184	8.72	8808	7.69	5.25	0.31	5.56	63.76
	U80L	108	5.46	8198	4.78	3.24	0.36	3.60	65.93

1) Mvoti to uMzimkhulu Water Management Area: Intermediate Groundwater Reserve study (March 2014).

2) Where not verified, assume that entire catchment population is served with groundwater.

3) Mvoti to uMzimkhulu Water Management Area: Intermediate Groundwater Reserve study (March 2014).

4) Hughes, D. A., January 2010. RESDSS Software, Version 2.

5) Based on a consumption of 25 litres per person per day.

Determination of the Reserve for Water Quality in terms of section 16(1)

Groundwater quality per quaternary catchment was determined from the data sets obtained from the Water Management System of the Department of Water and Sanitation. Groundwater quality was defined by the water quality specifications in Table 4.2 below.

Table 4.2: Water Quality Specifications

Chemical Parameter	Target Water Quality Ranges ⁽¹⁾			
	Class 0	Class I	Class II	Class III
pH	6 – 9	5 – 6 & 9 – 9.5	4 – 5 & 9.5 – 10	<4 & >10
Electrical Conductivity	< 70	70 - 150	150 - 370	> 370
Calcium as Ca	< 80	80 - 150	150 - 300	> 300
Magnesium as Mg	< 70	70 - 100	100 - 200	> 200
Sodium as Na	< 100	100 - 200	200 - 400	> 400
Chloride as Cl	< 100	100 - 200	200 - 600	> 600
Sulphate as SO ₄	< 200	200 - 400	400 - 600	> 600
Nitrate as NO _x -N	< 6	6 - 10	10 - 20	> 20
Fluoride as F	< 0.7	0.7 - 1.0	1.5	> 1.5

¹⁾ Ref: Quality of Domestic Water Supplies, Volume 1: Assessment Guide, 2nd Ed.1998. Water Research Commission Report No: TT/98. Pretoria.

- Class 0:** Water is categorised as ideal drinking water, suitable for lifetime use. The values are essentially the same as the target water quality ranges in the South African water quality Guideline for Domestic Use. Water under class 0 complies with the standard limits of SANS 241:2011.
- Class I:** Water is categorised as acceptable drinking water which is still safe for lifetime use; however some mild health effects may, in rare cases, occur. They may also be some aesthetic effects. Water under class I complies with the standard limits of SANS 241:2011.
- Class II:** Water is categorised as tolerable drinking water and which is allowable for limited short term or emergency use. Health effects may be felt more commonly, as compared to Class I, especially by those who are long term users of the water. Water under class II does not comply with the standard limits of SANS 241:2011. Therefore it is not recommended that the water be used continuously for life. This is the only class in the guideline which is not specific in terms of the exact duration that the water can be used for. It states that it can be for short term use, but does not define what length of time 'short term' refers to.
- Class III:** Water is categorised as unacceptable drinking water that will cause serious health effects, particularly in infants and elderly people. Water under class III does not comply with the standard limits of SANS 241:2011. Use of this water is not recommended for drinking purposes.

Table 4.3: Summary of the groundwater quality Classes (Mvoti to UMzimkhulu Water Management Area

Catchment	Area (km ²)	Population (Census, 2011)	Water Quality Class (WRC, 1998 & SANS)	Water Quality parameters of concern
T40A	208	12218	0	None
T40B	278	10342	0	None
T40C	237	22448	0	None
T40D	372	41730	0	None
T40E	485	42566	0	None
T40F	335	18408	0	None
T40G	300	18583	I	Elevated concentrations of Cl; EC & Na
T51A	327	719	0	None
T51B	210	544	0	None
T51C	461	9863	0	None
T51D	141	736	0	None
T51E	255	2281	II	F
T51F	306	673	0	None
T51G	255	912	0	None
T51H	519	20048	0	None
T51J	265	16189	0	None
T52A	382	16202	0	None
T52B	255	16903	0	None
T52C	260	12215	III	Elevated concentrations of F; Cl; EC &
T52D	530	33704	0	None
T52E	233	9647	I	Elevated concentration of F
T52F	417	18273	I	Elevated concentration of F
T52G	221	17670	0	None
T52H	344	23270	0	None
T52J	367	18260	0	None
T52K	425	11787	I	Elevated concentration of F
T52L	178	4838	0	None
T52M	313	13305	II	Elevated concentration of Cl
U10A	418	3221	I	F
U10B	392	3194	I	F
U10C	267	2483	I	F
U10D	337	5704	0	None
U10E	327	10912	0	None
U10F	379	11235	0	None
U10G	353	5144	0	None
U10H	458	13212	0	None

Catchment	Area (km ²)	Population (Census, 2011)	Water Quality Class (WRC, 1998 & SANS 241:2006)	Water Quality parameters of concern
U40E	318	25096	0	None
U40F	290	8821	0	None
U40G	253	14923	0	None
U40H	361	38216	I	Elevated concentration of F
U40J	279	15373	I	Elevated concentrations of Cl & EC
U50A	302	14776	II	Elevated concentration of Cl
U60A	105	2840	0	None
U60B	316	6034	0	None
U60C	365	21661	II	Elevated concentration of NO ₃
U60D	185	44305	I	Elevated concentration of Cl
U60E	280	31833	I	Elevated concentrations of Ca & EC
U60F	264	36830	I	Elevated concentrations of Cl; EC & NO ₃
U70A	114	1833	0	None
U70B	272	6819	II	Elevated concentration of NO ₃
U70C	350	14354	II	Elevated concentration of NO ₃
U70D	208	14381	0	None
U70E	87	7188	I	Elevated concentrations of Cl; EC; F & Na
U70F	60	11370	I	Elevated concentrations of Cl; EC; F & Na
U80A	159	5851	II	Elevated concentration of F
U80B	339	15186	0	None
U80C	202	13368	0	None
U80D	121	12545	0	None
U80E	415	19355	III	Elevated concentrations of Cl; EC & Na
U80F	137	10379	0	None
U80G	261	13324	0	None
U80H	244	8696	I	Elevated concentration of F
U80J	371	13066	0	None
U80K	184	8808	I	Elevated concentrations of Cl; EC; F & Na
U80L	108	8198	I	Elevated concentrations of Cl; EC; F &

5. ESTUARIES

High confidence Reserve studies were conducted for the Mvoti and uMkomazi estuaries. The EWR in the associated rivers upstream from the said estuaries are indicated below (Table 5.1). This flow is required as a minimum to support the TEC selected for the estuaries (Table 5.1 and 5.2). The Table below provides details of generic ecospecs

Table 5.1: Generic numerical and narrative Ecospecs associated with Ecological Categories for estuaries

ECOLOGICAL CATEGORY	GENERIC NARRATIVE ECOSPECS	ABIOTIC NARRATIVE ECOSPECS (Flow, hydrodynamics, water quality and physical habitat)	BIOTIC NARRATIVE ECOSPECS (microalgae, macrophytes, invertebrates, fish and birds)	NUMERICAL LIMITS FOR ECOSPECS
A	Unmodified, near natural.	Very similar to natural reference conditions	Very similar to natural reference conditions	≥ A (≥ 93%)
A/B	Largely natural with few modifications.	Largely natural with few modifications. The flow regime has been only slightly modified and pollution is limited to sediment. A small change in physical habitats may have taken place.	Largely natural with few modifications. A small change in natural species richness, abundance and/or community composition may have taken place. Limited resource utilization may be present. However, the ecosystem functions and processes are essentially unchanged.	≥ A/B (≥ 88%)
B				≥ B (≥ 78%)
B/C				≥ B/C (≥ 73%)
C	Moderately modified.	Moderately modified. Some loss and change in flow, hydrodynamics, water quality and habitat have occurred, but the basic ecosystem processes are still predominantly unchanged.	Moderately modified. Loss and change of natural species richness, abundance and/or community composition have occurred, but the basic ecosystem functions and processes are still predominantly unchanged.	≥ C (≥ 63%)
C/D				≥ C/D (≥ 58%)
D	Largely modified.	Largely modified. A large change (or loss) of natural abiotic processes has occurred.	Largely modified. A large loss of natural species richness, abundance and/or community composition have occurred, with ecosystem processes and functions significantly disrupted.	≥ D (≥ 43%)
D/E				≥ D/E (≥ 38%)
E	Seriously modified.	Seriously modified. The loss of abiotic processes and functions is extensive.	Seriously modified. Extensive loss of natural species richness, abundance and/or community composition have occurred, with ecosystem functions severely disrupted.	≥ E (≥ 23%)
E/F				≥ D/E (≥ 18%)
F	Critically / Extremely modified.	Critically / Extremely modified. Modifications have reached a critical level and the system has been modified completely with an almost complete loss of natural abiotic processes and functions. In the worst instances changes are irreversible.	Critically / Extremely modified. Almost complete loss of natural species richness, abundance and/or community composition have occurred. In the worst instances changes are irreversible.	≥ F (0-17%)

Table 5.2: River flow contribution to the UMKomazi and Mvoti estuaries

RU	Biophysical node and EWR site	River	Target EC	nMAR (MCM)	Low EWR flows (%nMAR)	Total EWR flows (%nMAR)	Sep		Feb	
							(m ² /s)		(m ² /s)	
							90%	60%	90%	60%
uMKHOMAZI (U1): IUA U1-4										
MRU uMKHOMAZI D	U10M-04746 Mk_I_EWR3	uMkhomazi	C	1068.6	21.2	31.1	1.532	2.203	5.589	7.668
MRU MVOTI C	U40H-04064 Mv_I_EWR2	Mvoti	C	273.96	14.4	21.2	0.174	0.402	0.622	1.336

Table 5.3: ESTUARIES: Eco specs for water quality, geomorphology, riparian vegetation, macro-invertebrates and fish in HIGH priority RUs

Component/ Indicator	TEC	Eco specification
uMKHOMAZI ESTUARY		
Hydrology	C/D	<ul style="list-style-type: none"> Maintain the target EC (>57%). Monthly river inflow > 1.0 m³/s Monthly river inflow > 2.0 m³/s persists for longer than three months in a row. Monthly river inflow > 5.0 m³/s for more than 30% of the time.
Hydrodynamics	A	<ul style="list-style-type: none"> Maintain the target EC (>93%). Mouth closure occurs less than 2 - 3 weeks in a year. Mouth closure occurs for less than two years out of ten. Mouth closure do not occur between September and April.
Water quality	C	<p>Maintain the target EC (>63%). ROQs for water quality in river inflow to protect estuarine ecosystem quality:</p> <ul style="list-style-type: none"> pH: 7.5 - 8.5. DO > 6 mg/L. Turbidity (low flow < 5m³/s): <15 NTU. Turbidity (low flow > 5m³/s): Naturally turbid. Dissolved nutrients (low flow < 5m³/s): NO_x-N <150 µg/L; NH₃-N < 20 µg/L; PO₄-P < 10 µg/L. Dissolved nutrients (high flow > 5m³/s): NO_x-N <200 µg/L; NH₃-N < 20 µg/L; PO₄-P < 20 µg/L. <p>Minimum requirement for recreational use (DEA, 2012):</p> <ul style="list-style-type: none"> <i>Enterococci</i>: Ninety percentile (90%ile) over a 12 month running period ≤ 185 counts per 100 ml. <i>E. coli</i>: Ninety percentile (90%ile) over a 12 month running period ≤ 500 counts per 100 ml. <p>ROQs for water quality in estuary to protect estuarine ecosystem quality::</p> <ul style="list-style-type: none"> Salinity: 0 in the upper reaches; > 20 middle reaches during the low flow season; freshwater dominated for 70% of the time. Turbidity (low flow < 5m³/s): Average <10 NTU in any sampling survey. pH: Average 7.0 - 8.5 in any sampling survey.

Component/ Indicator	TEC	Eco specification
		<ul style="list-style-type: none"> Dissolved oxygen: Average >6 mg/L in any sampling survey. Dissolved nutrients (low flow < 5m³/s): Average NO_x-N < 150 µg/L, NH₃-N < 20 µg/L and PO₄-P < 10 µg/L in any sampling survey. Dissolved nutrients (high flow > 5m³/s): Average NO_x-N < 300 µg/L, NH₃-N < 20 µg/L and PO₄-P < 20 µg/L in any sampling survey. Total metal concentrations in water not to exceed target values as per SA Water Quality Guidelines for coastal marine waters (DWAf, 1995). Total metal concentration in sediment not to exceed target values as per WIO Region guidelines (UNEP/Nairobi Convention Secretariat and CSIR, 2009).
Sediment dynamics	B	Maintain the target EC (>78)
Microalgae	B	Maintain the target EC (>78%).
Macrophytes	D	Maintain the target EC (>43%).
Invertebrates	B	Maintain the target EC (>78%).
Fish	D	Maintain the target EC (>43).
Birds	C	Maintain the target EC (>63%).
INVOTI ESTUARY		
Hydrology	C/D	<p>Maintain the target EC (>57%).</p> <ul style="list-style-type: none"> Monthly river inflow > 1.0 m³/s. Monthly river inflow > 2.0 m³/s persists for longer than three months in a row. Monthly river inflow > 2.0 m³/s for more than 50% of the time.
Hydrodynamics	A	<p>Maintain the target EC (>93%).</p> <ul style="list-style-type: none"> Mouth closure occurs less than two - three weeks in a year. Mouth closure occurs for less than two years out of ten. Mouth closure do not occurs between November and June.
Water quality	C/D	<p>Maintain the target EC (>57%).Ecospecs for river inflow to protect estuarine ecosystem quality:</p> <ul style="list-style-type: none"> pH: 7.0 - 8.5. DO > 4 mg/L. Turbidity (low flow): <15 NTU. Dissolved nutrients: NO_x-N < 400 µg/L; NH₃-N < 30 µg/L; PO₄-P < 25 µg/L. <p>ROQs for water quality in estuary to protect estuarine ecosystem quality:</p> <ul style="list-style-type: none"> Salinity: Average salinity in waters upstream of 1 km from mouth <20 PSU; Average salinity throughout estuary <1 PSU for at least 50% of time Turbidity (low flow): Average <10 NTU in any sampling survey. pH: Average 7.0 - 8.5 in any sampling survey. Dissolved oxygen: Average > 4 mg/L in any sampling survey.

Component/ Indicator	TEC	Eco specification
		<ul style="list-style-type: none"> • Dissolved nutrients: Average NO_x-N < 400 µg/L, NH₃-N < 30 µg/L and PO₄-P < 25 µg/L in any sampling survey. • Total metal concentrations in water not to exceed target values as per SA Water Quality Guidelines for coastal marine waters (DWAf, 1995). • Total metal concentration in sediment not to exceed target values as per WIO Region guidelines (UNEP/Nairobi Convention Secretariat and CSIR, 2009).
Sediment dynamics	B/C	Maintain the target EC (>72%).
Microalgae	B	Maintain the target EC (>78%).
Macrophytes	D	Maintain the target EC (>43%).
Invertebrates	E	Maintain the target EC (>23%).
Fish	D	Maintain the target EC (>43%).
Birds	E	Maintain the target EC (>23%).

6. WETLANDS

Detailed Eco specifications for High Priority Individual Wetlands

Of the large wetlands identified in the WMA, four were selected as priorities for the determination of detailed Ecospecs based on their importance and availability of monitoring and detailed baseline data. These four wetland systems are:

- The Ntsikeni wetland, a RAMSAR site within -quaternary catchment T51H-04846;
- The uMngeni sponge, a RAMSAR site within -quaternary catchment U20A-04253;
- The Swamp, a priority KZN Ezemvelo wetland monitoring site located on the Pholela River within sub-quaternary catchment T51E-04478; and;
- The Mvoti Vlei, a priority KZN Ezemvelo wetland monitoring site located on the Mvoti River within sub-quaternary catchment U40A- 03869.

These wetlands have baseline EcoStatus and other monitoring data available which enabled detailed, specific numeric Ecospecs to be determined for these systems.

For quaternary catchments with moderate or higher EIS, the average wetland EIS and PES scores are provided in Table 6.1 and Table 6.2 respectively.

Table 6.1: Average wetland EIS (estimated at the quaternary catchment scale) for quaternary catchments in the Mvoti WMA

Average EIS	Quaternary Catchments
Marginal to low	U40G, U40D, U40E, U40H, U10A, U20K, U20G, U30E, U30C, U30A, U10B, U30D, U20L, U20M, U60F, U60D, U70C, U10L, U70D, U70F, U10M, U70E, U80J, U80K, U80L, U80G, U80H, U80B, T52G, U80F, T52J, U80D, U80C, T52M, U80A, T52L, T40D, T40G, T40F.
Moderate	U40F, U40B, U40C, U20E, U20J, U30B, U20H, U60A, U60C, U60B, U70A, U70B, U60E, T52C, T52D, U80E, T52F, T40B, T52K, T40A, T40C, T40E.
High	U50A, U20F, U40J, U20D, U20B, U20C, U10E, U10C, U10G, T51D, U10F, T51B, T51A, T51E, U10H, T51F, T51C, T52A, T51G, U10J, T51J, U10K, T52B, T52E, T52H
Very High	U40A, U10D, U20A, T51H

Table 6.2: Average wetland PES (estimated at the quaternary catchment scale) for quaternary catchments in the Mvoti WMA

Average PES (baseline EC)	Quaternary Catchments
B	U10E, T51H*, T51J,
B/C	T51B, T52E,
C	T40C, T40E, T51A, T51C, T51D, T51E*, T51G, T52A, T52B, T52C, U10K, U10C, U10D, U10F, U10G, U20A*, U20E, U20F, U20D, U20C, U40B, U60C
C/D	U10H, U30B, U40C, U40F, U60B, U70A, T40B, T51F, T52D, T52H, T52F, T52K
D	U10J, U20B, U20H, U20J, U40A*, U40J, U50A, U60A, U60E, U70B, U80E, T40A

* Highlighted cells denote the very high priority wetlands of the WMA for which baseline data are available.

Detailed Eco specifications for High Priority Individual Wetlands

Due to limited available data, Ecospecs were developed for four of the priority wetlands identified in Table 6.3.

Table 6.3: Sub-quaternary catchments which have FEPA wetlands with a very high, high or moderate dependence on direct river-flows

Sub Quaternary	Name	IBAs ¹ or high priority conservation area	NFEPA ² wetlands present	River-linked dependence
T51E-04478*	Pholela	Priority KZN Ezemvelo wetland monitoring site ("the Swamp").	Large valley bottom wetlands.	VERY HIGH
T51H-04846	Lubhukwini	RAMSAR site (Ntsikeni wetland and nature reserve) and priority KZN Ezemvelo wetland monitoring site.	Fairly extensive valley bottom (mainstem and tributary) wetlands.	HIGH
U40A- 03869	Mvoti vlei	Priority KZN Ezemvelo monitoring site.	Large wetland complex.	HIGH
U20A-04253	uMngeni sponge	RAMSAR site, Priority KZN Ezemvelo monitoring site.	Pockets of valley bottom and tributary wetlands.	HIGH

¹ Important Birding Areas

² National Freshwater Ecosystem Priority Areas

* Highlighted cells denote the very high priority wetlands of the WMA for which baseline data are available

Table 6.4: Detailed ecological specification for high priority individual wetlands

IUA	SQ	Component	Subcomponent	Eco specs		Indicator/measure
				Descriptive	Numerical	
The Mvoti vlei (priority KZN Ezemvelo monitoring site)						
MRU Mvoti A	U40A- 03869	Water quantity	Water inputs	The quantity and timing of inputs, and the distribution and retention patterns within the wetland must be maintained to avoid the loss of wetland hydrological function.	Present condition is an E. The numerical criteria should equate to improve the present condition through improved water inundation patterns and flows.	Wetland hydrology score. Detailed assessment of wetland hydrology using a PES tool at 3 - 5 years intervals.
		Habitat	Geomorphology	The wetland geomorphology must be maintained to ensure that the ecosystem structure and function are maintained.	Present condition is an A. The numerical criteria should equate to the same EC.	Wetland geomorphology score. Geomorphology module of a wetland PES tool at 3 - 5 year intervals.
		Habitat	General vegetation	The wetland vegetation must be maintained to ensure that the ecosystem structure and function are maintained.	Present condition is a D. The numerical criteria should equate to the same or greater EC.	Wetland vegetation score: assessment of vegetation using a wetland PES tool at 3 - 5 year intervals.
		Habitat	PES overall	The overall wetland PES must be maintained.	Present condition is a D. The numerical criteria should equate to the same or greater EC.	Wetland PES assessment tool at 3 - 5 year intervals.
		Biota	Wattled cranes	Water quantity, vegetation and landuse practices must be maintained at levels that do not cause the population of wattled cranes to decline.	Presence of at least six breeding pairs of wattled crane (baseline of 2014).	The number of breeding pairs of wattled crane.
		Water quality	Detailed data of water quality indicators for this wetland are not available and no detailed Ecospecs related to water quality have been determined.			
		The Swamp (priority KZN Ezemvelo wetland monitoring site)				
RU MZ4	T51E-04478	Water availability	Water inputs	The quantity and timing of inputs, and the distribution and retention patterns within the wetland must be maintained to avoid the loss of wetland hydrological function.	Present condition is a D. The numerical criteria should equate to the same or greater EC.	Wetland hydrology score. Detailed assessment of wetland hydrology using a PES tool at 3 - 5 years intervals.
		Habitat	Geomorphology	The wetland geomorphology must be maintained to ensure that the ecosystem structure and function are maintained.	Present condition is a C. The numerical criteria should equate to the same or greater EC.	Wetland geomorphology score. Geomorphology module of a wetland PES tool at 3-5 year intervals.

IUA	SQ	Component	Subcomponent	Eco specs		Indicator/measure
				Descriptive	Numerical	
		Habitat	General vegetation	The wetland vegetation must be maintained to ensure that the ecosystem structure and function are maintained.	Present condition is a C. The numerical criteria should equate to the same or greater EC.	Wetland vegetation score: assessment of vegetation using a wetland PES tool at 3 - 5 year intervals.
		Habitat	<i>Cyperus marginatus</i> vegetation	The extent and availability of <i>C. marginatus</i> will be maintained.	Current areas is not known, but should not reduce more than 20% below baseline..	Area of vegetation type at 3 - 5 year intervals
		Habitat	PES overall	The overall wetland PES must be maintained.	Present condition is a C. The numerical criteria should equate to the same or greater EC.	Wetland PES assessment tool at 3 - 5 year intervals.
		Biota	Except for the important <i>C. marginatus</i> , no species specific Ecospecs have been set for this wetland.			
		Water quality	Detailed data of water quality indicators for this wetland are not available and no detailed Ecospecs related to water quality have been determined.			
Ntsikeni wetland (a Ramsar wetland)						
Ru Mz8	T51H-04846	Water availability	Hydrology	The quantity and timing of inputs, and the distribution and retention patterns within the wetland must be maintained to avoid the loss of wetland hydrological function.	Present condition is an A. The numerical criteria should equate to maintain the present condition.	Wetland hydrology score. Detailed assessment of wetland hydrology using a PES tool at 3 - 5 years intervals.
		Habitat	Geomorphology	The wetland geomorphology must be maintained to ensure that the ecosystem structure and function are maintained.	Present condition is an A. The numerical criteria should equate to maintain the present EC.	Wetland geomorphology score. Geomorphology module of a wetland PES tool at 3 - 5 year intervals.
		Habitat	General vegetation	The wetland vegetation must be maintained to ensure that the ecosystem structure and function are maintained.	Present condition is a B. The numerical criteria should equate to the same or greater B.	Wetland vegetation score: assessment of vegetation using a wetland PES tool at 3 - 5 year intervals.
		Habitat	PES overall	The overall wetland PES must be maintained.	Present condition is an A. The numerical criteria should equate to maintain the EC.	Wetland PES assessment tool at 3 - 5 year intervals.
		Biota	Wattled cranes	Water quantity, vegetation and landuse practices must be maintained at levels that do not cause the population of wattled cranes to decline.	Presence of at least three breeding pairs of wattled crane and breeding success (baseline of 2014).	The number of breeding pairs of wattled crane.

IUA	SQ	Component	Subcomponent	Eco specs		Indicator/measure
				Descriptive	Numerical	
		Biota	European Bittern	Water quantity, vegetation and landuse practices must be maintained at levels that do not cause the population of European Bitterns to decline.		Annual presence of European Bitterns (sighted or indicated from call).
		Water quality	Detailed data of water quality indicators for this wetland are not available and no detailed Ecospecs related to water quality have been determined.			
Mgeni sponge (Ramsar site)						
MRU uMhA	U20A-04253	Water availability	Hydrology	The quantity and timing of inputs, and the distribution and retention patterns within the wetland must be maintained to avoid the loss of wetland hydrological function.	Present condition is a C. The numerical criteria should equate to maintain or improve the present condition.	Wetland hydrology score. Detailed assessment of wetland hydrology using a PES tool at 3 - 5 years intervals.
		Habitat	Geomorphology	The wetland geomorphology must be maintained to ensure that the ecosystem structure and function are maintained.	Present condition is an A. The numerical criteria should equate to the same EC.	Wetland geomorphology score. Geomorphology module of a wetland PES tool at 3 - 5 year intervals.
		Habitat	General vegetation	The wetland vegetation must be maintained to ensure that the ecosystem structure and function are maintained.	Present condition is a C. The numerical criteria should equate to the same or greater EC.	Wetland vegetation score: assessment of vegetation using a wetland PES tool at 3 - 5 year intervals
		Habitat	PES overall	The overall wetland PES must be maintained.	Present condition is a C. The numerical criteria should equate to the same or greater EC.	Wetland PES assessment tool at 3 - 5 year intervals.
		Biota	Wattled cranes	Water quantity, vegetation and landuse practices must be maintained at levels that do not cause the population of wattled cranes to decline.	Presence of at least 5 breeding pairs of wattled crane and breeding success.	The number of breeding pairs of wattled crane.

ISAZISO JIKELELE

**UMNYANGO WEZAMANZI NOKUHLANZWA
UMTHETHO WEZAMANZI KAZWELONKE, 1998
(UMTHETHO NOMBOLO 36 KA-1998)****UKUNQUNYWA OKUSIKISELWE KOKUGCINWA KWEZINSIZAKALO ZAMANZI
EZIZIBENI ZOMVOTI KUYA KU-UMZIMKHULU**

Mina, Deborah Mochotlhi, ngokwesikhundla somsebenzi njengoMqondisi-Jikelele woMnyango Wezamanzi Nokuhlazwa, ngokuhambisana nesigaba 13 soMthetho Wezamanzi Kazwelonke, 1998 (uMthetho Nombolo 36 ka-1998) ("uMthetho") kanye noMthetho 3 Wemithetho Yokusungulwa Kohlelo Lokuhlukanisa (Nombolo R. 810 Umagazini kaHulumeni, Nombolo 33541, 17 kuLwezi 2010), futhi oguyazwe ngokufanelekile ngokuphathelene nesigaba 16(1) soMthetho, ngalokhu ngishicilela ukuphawula komphakathi ngokuya ngesigaba 16(3) soMthetho kanye nesama -63 (1) (a) soMthetho, ukunqunywa okusikiselwe kokugcinwa kwezinsizakalo zamanzi ezizibeni zoMvoti kuya ku-Umzimkhulu.



NKS. DEBORAH MOCHOTLHI

UMQONDISI-JIKELELE WOMNYANGO WEZAMANZI NOKUTHUTHWA KWENDLE
USUKU: 02/09/2018

UKUNQUNYWA OKUSIKISELWE KOKUGCINWA KWEZINSIZAKALO ZAMANZI EZIZIBENI ZOMVOTI KUYA KU-UMZIMKHULU NGOKUPHATHELENE NESIGABA 16(1) KANYE NOMTHETHO WAMANZI KAZWELONKE, 1998 (UMTHETHO NOMBOLO 36 KA-1998)

ISHEDULI

1. INCAZELO YEZINSIZAKALO ZAMANZI

1.1 Ukugcinwa kunqunyelwe zonke noma ingxenye yezinsizakalo zamanzi ngaphakathi kweziziba zoMvoti kuya ku-Umzimkhulu njengoba kubekwe ngezansi:

Indawo Yokulawula Amanzi: uMvoti kuya ku-Umzimkulu

Isiziba: Isiziba Esiyisisekelo i-U

Izindawo zokugeleza: Izindawo ezinkulu zokugeleza u-T40 (iMtamvuna) kanye no-T52 (Umzimkulu)

Umfula(imi): Imifula emikhulu emikhulu ihlanganisa izinhlelo zemifula uMvoti, uMngeni, uMkhomazi, Umzimkulu kanye noMtamvuna

Isizalo (izi): Umkomaas kanye noMvoti

1.2 Ungqongqoshe, ngokwesigaba 12 soMthetho Wamanzi Kazwelonke, ka-1998 (uMthetho Nombolo 36 ka-1998) ("uMthetho"), uyalele uhlelo lokuhlukanisa izinsizakalo zamanzi ngokukhipha Isaziso sikaHulumeni Nombolo.R. 810, esishicilelwe kuMagazini kaHulumeni Nombolo 33541 wangomhlaka 17 kuLwezi 2010. Ngokuphathelene nesigaba 16(1) soMthetho, uNgqongqoshe kumele, ngokushesha uma kungenzeka ngemva kokunqunywa kwekilasi lazo zonke noma lengxenye yezinsizakalo zamanzi, ngeSaziso esikuMagazini, anqume ukugcinwa kwazo zonke noma kwengxenye yezinsizakalo zamanzi.

2. Ungqongqoshe, ngokuphathelene nesigaba 16(3) soMthetho, usikisela, injongo yesigaba 16(1) soMthetho, Ukugcinwa okulandelayo kweziziba zoMvoti kuya ku-Umzimkhulu.

3. UKUNQUNYWA OKUSIKISELWE KOKUGCINWA NJENGOBA KUDINGEKA NGOKUPHATHELENE NESIGABA 16(1) KANYE NO-(2).

Isifinyezo sengxenye yenani Lomfula esihlanganisa i-EWR kanye ne-BHN ngokuphathelene nesigaba 16(1) seziziba zoMvoti kuya ku-Umzimkhulu sibekwe kwiThebula 1.1-1-118.

Isifinyezo sengxenye yezinga Lomfula osezingsini ze-EWR ngokuphathelene nesigaba 16(1) seziziba zoMvoti kuya ku-Umzimkhulu sibekwe kwiThebula 2.1-2.12.

Isifinyezo Sesiqiwi i-BHN sibekwe kwiThebula 3.3.

Isifinyezo somnikelo wamanzi angaphansi komhlaba Esiqiwi Senani kanye Nezinga Lamanzi ngokuphathelene nesigaba 16(1) soMvoti kuya ku-Umzimkhulu sibekwe kwiThebula 4.1-4.3.

Isifinyezo se-EWR ngokuphathelene nesigaba 16(1) sezizalo zoMvoti kanye no-uMkomazi sibekwe kwiThebula 5.1-5.3.

Isifinyezo sokuhlolwa Kwesiqiwi sezindawo zasemaxhaphozini sibekwe kwiThebula 6.1-6.4.

Isiqiwi sizosebenza kusukela ngosuku okusayinwe ngalo ngokuphathelene neSigaba 16(1) soMthetho Wamanzi Kazwelonke, ka-1998, ngaphandle uma kuchazwe nguNgqongqoshe ngenye indlela.

AMA-AKHRONIMU KANYE NEZINCAZELO**Ama-akhronimu**

i-BHN	Basic Human Needs (Izidingo Zabantu Eziyisisekelo)
i-EcoSpecs	Ecological Specifications (Ukucaciswa Kwemvelo)
i-EIS	Ecological Importance and Sensitivity (Ukubaluleka kanye Nokuzwela Kwemvelo)
i-EWR	Ecological Water Requirement (Imfuneko Yemvelo Yamanzi)
i-GRAII	Groundwater Resource Assessment Phase II (Isigaba II Sokuhlolwa Kwezinsizakalo Zamanzi Angaphansi Komhlaba)
i-GRDM	Groundwater Reserve Determination Methodology (Indlela Yokunquma Inqolobane Yamanzi Angaphansi Komhlaba)
Ama-GRU	Groundwater Resource Units (Amayunithi Ezinsizakalo Zamanzi Angaphansi Komhlaba)
i-IUA	Integrated unit of analysis (Iyunithi Yokuhlaziya Edidiyelwe)
i-MAR	Mean Annual Runoff (Ukugeleza Konyaka)
i-MCM	Million Cubic Metres (amaMitha a-Cubic Ayizigidi)
i-nMAR	Natural Mean Annual Runoff (Ukugeleza Kwemvelo Konyaka)
i-pMAR	Present Mean Annual Runoff (Ukugeleza Konyaka Okukhona)
i-PES	Present Ecological Status (Isimo Semvelo Esikhona)
i-REC	Recommended Ecological Category (Isigaba Semvelo Esiphakanyisiwe)
i-SQ	i-Sub-quadernary
i-TEC	Target Ecological Category (Isigaba Semvelo Esihlosiwe)
ama-TPC	Thresholds of Potential Concern (Unqenqeme Lwenkathazo Engabakhona)

Izincazelo

Ukugeleza okuyisisekelo Base kungukugeleza okugcinwayo emifuleni ngesikhathi sezimo sesimo sezulu esomile noma esifanele, kodwa hhayi okudalwe amanzi angaphansi komhlaba, kuhlenganisa igalelo lokugeleza okubambezelekile kanye nokukhishwa kwamanzi angaphansi komhlaba.

i-EWR ibhekisela kumaphethini okugeleza (ubukhulu, isikhathi kanye nobude besikhathi) kanye nezinga lamanzi elidingekayo ukugcina izinto eziphilayo ezihlala emfuleni esimeni esithile.

Akuvuselelwe ukwengezwa kwamanzi endaweni emanzi, noma ngokushona ngaphansi kwemvula noma kwamanzi asemhlabeni kanye/noma ukufuduka nganxanye kwamanzi angaphansi komhlaba avela eziphethwini eziseduze.

Akugcinwe inani kanye nezinga lamanzi adingekayo ukwanelisa izidingo zabantu eziyisisekelo ngokuthola ukuhlinzekwa kwamanzi ayisisekelo kanye nokuvikela imvelo yasemanzini ukuze kuvikeleke ukuthuthukiswa okuqhubekayo ngokwemvelo kanye nokusetshenziswa kwezinsizakalo zamanzi ezifanelekile.

INQOLOBANE ESIKISELWE YEZINSIZAKALO ZAMANZI NJENGOBA IDINGEKA NGOKUPHATHELENE NESIGABA 16(1) KANYE NO-(2) SOMTHETHO WAMANZI KAZWELONKE, KA-1998.

Inqolobane inezingxenywe ezimbili – Isiqiwi i-BHN kanye Nesiqiwi Semvelo (i-Ecological Reserve (ER)). Isiqiwi i-BHN sihlizeka ezibalulekile zabantu abanakwa ngezinsizakalo zamanzi okukhulunywa ngazo futhi sihlanganisa namanzi okuphuza, okulungisa ukudla kanye nawenhlanzeko yomuntu siqu. I-ER ihlobene namanzi adingekayo ukuvikela imvelo yasemanzini yezinsizakalo zamanzi. Ukugcinwa kubhekisela kukho kokubili **inani** kanye **nezinga** lezinsizakalo zamanzi, futhi kuzohluka ngokuya ngesigaba sensizakalo (Isigaba I, II kanye no-III).

1. INGXEYWE YAMANZI ASEMHLABENI EMIFULA YEZINGOSI ZE-EWR EZIKHETHIWE

IThebula 1.1: Isifinyezo sezingosi ze-EWR

i-RU	Indawo yomfula yenhlobo-vo kanye nengosi i-EWR	Umfula	i-EC ehlosiwe	i-nMAR (i-MCM)	Ukugelez a okuncane kwe-EWR (i-%le-nMAR)	Ingqikithi yokugelez a kwe-EWR (i-%le-nMAR)	Mandulo*		Nhlolanja*	
							(m ³ /s)		(m ³ /s)	
							u-90%*	u-60%*	u-90%*	u-60%*
i-MRU MT B	i-T40E-05601 Mt_R_EWR1	uMtamvuna	C	79.22	19.1	32.1	0.332	0.525	1.157	1.606
uMKHOMAZI (U1): IUA U1-2										
i-MRU uMKHOMAZI B.3	i-U10E-04380 Mk_I_EWR1	uMkhomazi	C	683.17	18.1	27.2	0.890	1.458	4.130	5.542
uMKHOMAZI (U1): IUA U1-3										
i-MRU uMKHOMAZI C	i-U10J-04679 Mk_I_EWR2	uMkhomazi	B	890.91	14.2	35.8	1.551	2.869	5.991	10.488
uMKHOMAZI (U1): IUA U1-4										
i-MRU uMKHOMAZI D	i-U10M-04746 Mk_I_EWR3	uMkhomazi	C	1068.6	21.2	31.1	1.532	2.203	5.589	7.668
uMNGENI (U2): IUA U2-1										
i-MRU uMnA	i-U20A-04253 Mg_R_EWR1	uMngeni	C/D	79.22	10.1	21.7	0.016	0.098	0.179	0.327
uMNGENI (U2): IUA U2-2										
i-M KAR C	i-U20E-04170 Mg_R_EWR3	uMngeni	B	70.11	27.3	43.5	0.032	0.245	0.203	0.758
i-MRU uMnB	i-U20E-04243 Mg_I_EWR2	uMngeni	C	228.19	14.7	20	0.460	0.810	0.450	0.990

uMNGENI (U2): IUA U2-5										
i-MRU uMn D	i-U20L-04435 Mg I_EWR5	uMngeni	D	583.6 6	21.2	24.3	0.856	2.01 7	1.655	2.47 7
uMVOTI (U4): IUA U4-1 & U4-2										
i-MRU HEYNS A	i-U40B-03770 Mv I_EWR1	uMvoti	C	17.36	18.2	27.9	0.030	0.03 7	0.067	0.09 3
uMVOTI (U4): IUA U4-3										
i-MRU MVOTI C	i-U40H-04064 Mv I_EWR2	uMvoti	C	273.9 6	14.4	21.2	0.174	0.40 2	0.622	1.33 6
iLOVU (U7): IUA U7-1										
i-MRU LOVU D	i-U40H-04064 Lo R_EWR1	iLovu	B/C	87.76	22.8	37.9	0.142	0.18 9	0.359	0.53 3

*uLwezi ubuye ucatshangelwe njengenyango engenayo ingcindezi njengoba abasebenzisi bamanzi (okungukuthi, abanisieli njll.) bafuna ukwanda kwamanzi ngemva kwasebusika futhi usemqhudelwaneni wamanzi ngezemvelo. *uNhlolanja ukhethwe njengenyanga yokubheka ngenxa yokuthi ubonisa inyanga yonyaka emanzi. ** Iphesenti likhomba ukuqhubeka kokusabalala okuvamile kokugeleza kwenyanga ezindaweni, okuvezwe njengamaphesenti enyanga (u-90% kanye no-60%) ukuthi ukugeleza kufanele kulingane noma kweqe amanani amancane abonisiwe.

uMTAMVUNA (T4): i-IUA T4-1

i-IUA T4-1 – ISIZIBA SOMFULA uMTAMVUNA



iThebula 1.2: i-IUA T4-1

i-RU	i-SQ	Umfula	i-PES	i-REC	i-TEC
i-IUA T4-1					
i-RU MT1	i-T40A-05450	iMafadobo	B	B	B
	i-T40A-05487	iGoxe	B/C	B	B
	i-T40C-05510	uMtamvuna	B/C	B	B
i-RU MT2	i-T40C-05530	uMtamvuna	B	B	B
	i-T40C-05566	iLudeke	B	B	B
	i-T40C-05589	iKuNtlamvukazi	B	B	B
	i-T40C-05600	iLudeke	B	B	B
i-MRU MT B	i-T40C-05520	uMtamvuna	B/C	B/C	B/C
	i-T40D-05537	uMtamvuna	B	B	B
	i-T40D-05584	uMtamvuna	B	B	B
	i-T40D-05707	uMtamvuna	C	C	C
	i-T40E-05601 Mt_R_EWR1	uMtamvuna	C	C	C
i-RU MT3	i-T40B-05337	iWeza	C	C	C
	i-T40D-05615	iTungwana	B	B	B
	i-T40D-05643	iGwala	B	B	B
	i-T40D-05683	iNtelekweni	B/C	B/C	B/C

	i-T40D-05719	iLondobezi	B	B	B
	i-T40E-05767	iHlolweni	B/C	B	B

iThebula 1.3: i-RU MT1

i-REC (i-EWR)	i-nMAR (i-MCM)	i-pMAR (i-MCM)	Ukugeleza kwe-EWR okuncane (i-MCM)	Ukugeleza kwe-EWR okuncane (i-%le-nMAR)	Ingqikithi yokugeleza kwe-EWR (i-MCM)	Ingqikithi ye-EWR (i-%le-nMAR)	Mandulo (m ³ /s)		Nhlolanja(m ³ /s)	
							u-90%	u-60%	u-90%	u-60%
i-T40A-05450										
B	27.6	26.2	7.34	26.60	10.102	36.60	0.124	0.207	0.159	0.268
i-T40A-05487										
B	30.0	28.4	7.76	25.9	10.76	35.9	0.144	0.303	0.373	1.464
i-T40C-05510*										
B	65	61.25	n/a	n/a	27.78	43	0.264	0.126	0.052	0.033

*Kulinganiselwe nge-Mt_R_EWR1 (C REC).

iThebula 1.4: i-RU MT2

i-REC (i-EWR)	i-nMAR (i-MCM)	i-pMAR (i-MCM)	Ukugeleza kwe-EWR okuncane (i-MCM)	Ukugeleza kwe-EWR okuncane (i-%le-nMAR)	Ingqikithi yokugeleza kwe-EWR (i-MCM)	Ingqikithi ye-EWR (i-%le-nMAR)	Lwezi(m ³ /s)		Nhlolanja(m ³ /s)	
							u-90%	u-60%	u-90%	u-60%
i-T40C-05566										
B	28.7	28.1	7.56	26.3	10.41	36.2	0.094	0.129	0.213	0.259
i-T40C-05589										
B	12.2	11.9	3.55	29.1	4.78	39.1	0.049	0.054	0.073	0.116
i-T40C-05600										
B	14.1	13.6	4.181	29.7	5.57	39.5	0.025	0.038	0.078	0.129
i-T40C-05530*										
B	95.8	91.46	n/a	n/a	40.9	42.65	0.178	0.060	0.043	0.020

* Kulinganiselwe nge-Mt_R_EWR1 (C REC).

iThebula 1.5: i-

i-MRU MT B ne-MT_R_EWR1

i-EWR	i-TEC (i-REC)	i-nMAR (i-MCM)	i-pMAR (i-MCM)	Ukugeleza kwe-EWR okuncane (i-MCM)	Ukugeleza kwe-EWR okuncane (i-%le-nMAR)	Ingqikithi Yokugeleza kwe-EWR (i-MCM)	Ingqikithi ye-EWR (i-%le-nMAR)	Mandulo (m ³ /s)		Nhlolanja (m ³ /s)	
								u-90%	u-70%	u-90%	u-70%
i-MT_R_EWR1 (i-T40E-05601)	C	79.22	60.46	44.43	19.1	74.76	32.1	0.33	0.53	1.16	1.61

iThebula 1.6: i-RU MT3

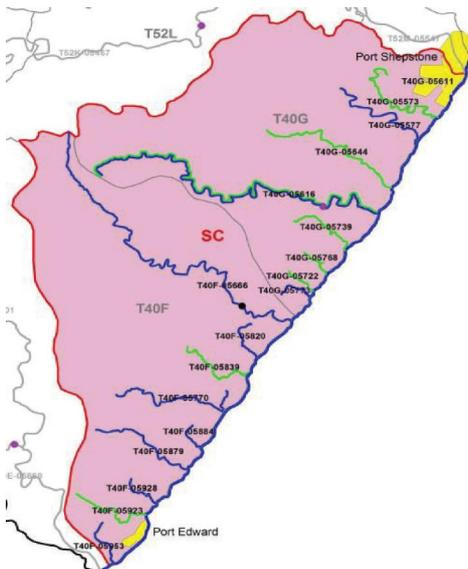
i-REC (i-EWR)	i-nMAR (i-MCM)	i-pMAR (i-MCM)	Ukugeleza kwe-EWR okuncane (i-MCM)	Ukugeleza kwe-EWR okuncane (i-%le-nMAR)	Ingqikithi Yokugeleza kwe-EWR (i-MCM)	Ingqikithi ye-EWR (i-%le-nMAR)	Mandulo (m ³ /s)		Nhlolanja (m ³ /s)	
							u-90%	u-60%	u-90%	u-60%

i-T40B-05337										
C	74.40	52.60	13.94	18.70	20.37	27.40	0.1	0.12	0.29	0.5
i-T40D-05615										
B	2.2	2.0	0.65	29.30	0.90	40.40	0.007	0.011	0.013	0.02
i-T40D-05643										
B	5.6	5.3	1.55	27.70	2.17	38.70	0.024	0.029	0.027	0.039
i-T40D-05683										
B/C	8.9	8.6	2.04	22.90	2.94	33.00	0.035	0.040	0.031	0.048
i-T40D-05719										
B	4.6	4.5	1.23	26.70	1.75	37.90	0.020	0.025	0.031	0.041
i-T40E-05767										
B	22.5	22.3	5.306	23.5	8.117	36	0.055	0.115	0.095	0.148

uMTAMVUNA (T4): i-IUA T4 SC

i-IUA T4-SC – INDAWO ESENINGIZIMU YASOGWINI ku-T4

iThebula 1.7: I-IUA T4 SC



I-RU	I-SQ	Umfula	i-PES	i-REC	i-TEC
i-RU SC1	i-T40F-05666	iMbizana	B	B	B
i-RU SC2	i-T40G-05616	iVungu	B/C	B	B

iThebula 1.8: i-RU SC2 (i-T40G-05616)

i-REC (i-EWR)	i-nMAR (i-MCM)	i-pMAR (i-MCM)	Ukugeleza kwe-EWR okuncane (i-MCM)	Ukugeleza kwe-EWR okuncane (i-%le- nMAR)	Ingqikithi Yokugeleza kwe-EWR (i-MCM)	Ingqikithi ye-EWR (i-%le- nMAR)	Mandulo (m ³ /s)		Nhlolanja (m ³ /s)	
							u-90%	u-60%	u-90%	u-60%
i-T40G-05616										
B	23.2	23.1	5.046	21.8	7.92	34.2	0.37	0.79	0.37	1.46

UMZIMKULU (T5): i-IUA T5-1

i-IUA T5-1 – INDAWO YASENTABENI YOMZIIMKHULU ONGENHLA



iThebula 1.9: I-IUA T5-1

I-RU	I-SQ	Umfula	i-PES	i-REC	i-TEC
i-RU Mz1	i-T51A-04431	uMzimkhulu	B	B	B
	i-T51B-04421	uMzimkhulu	B	B	B
i-RU Mz2	i-T51A-04522	uMzimude	B	B	B
	i-T51A-04608		B	B	B
	i-T51A-04551	uMzimude	B/C	B	B
i-RU Mz7	i-T51G-04669	iNdawana	B	B	B
	i-T51G-04751		B	B	B
i-RU Mz3	i-T51D-04404	iPholela	B	B	B
i-RU Mz5	i-T51F-04566	i-Boesmans	A	A	A
	i-T51F-04611	iNgwangwane	A	A	A

iThebula 1.10: i-RU Mz1

i-REC (i-EWR)	i-nMAR (i-MCM)	i-pMAR (i-MCM)	Ukugeleza kwe-EWR okuncane (i-MCM)	Ukugeleza kwe-EWR okuncane (i-%le-nMAR)	Ingqikithi Yokugeleza kwe-EWR (i-MCM)	Ingqikithi ye-EWR (i-%le-nMAR)	Mandulo (m³/s)		Nhlojanja (m³/s)	
							u-90%	u-60%	u-90%	u-60%
i-T51B-04421										
B	246.2	224.3	37.34	15.2	65.33	26.5	0.051	0.091	1.233	2.176
i-T51A-04522										
B	43.2	40.8	6.09	14.4	11.2	25.9	0.018	0.022	0.248	0.409
i-T51A-04608										
B	1.6	1.5	0.24	15.5	0.41	26.0	0.0	0.0	0.003	0.007
i-T51A-04551										
B	58.8	54.3	10.08	17.1	17.07	29	0.014	0.033	0.284	0.588
i-T51G-04751										
B	3.0	2.5	0.48	15.9	0.8	26.6	0.0	0.0	0.007	0.014

UMZIMKULU (T5): i-IUA T5-2

i-IUA T5-2 - Umzimkulu Ophakathi kanye Nomngenela woMzimkulwana

iThebula 1.11: i-IUA T5-2



iThebula 1.12

i-RU	i-SQ	Umfula	i-PES	i-REC	i-TEC
MRU MzA	i-T51C-04606		C	C	C
	uMzEWR2i	uMzimkhulu	B	B	B
	i-T51C-04760	uMzimkhulu	uMzEWRi		
RU Mz4	i-T51D-04460	iPholelana	D/E	D	D/E
	i-T51E-04536		C	C	C
	i-T51E-04478	iPholela	uMzEWR9r		
	uMzEWR9r	iPholela	B/C	B/C	B/C
RU Mz5	i-T51F-04566	i-Boesmans	A	A	A
	i-T51F-04611	iNgwangwane	A	A	A

i-RU	i-SQ	Umfula	i-PES	i-REC	i-TEC	
i-Ru Mz6	i-T51F-04674		C	C	C	
	i-T51F-04605	iNgwangwane	uMzEWR8r			
	U	iNgwangwane	C	C	C	
	MzEWR8r					
	i-T51G-04722					iNdawana
		i-T51J-04747	iNgwangwane	uMzEWR8r		
		i-T51J-04844	iNgwangwane	uMzEWR8r		
i-Ru Mz8	i-T51H-04828	iGungununu	A/B	A/B	A/B	
	i-T51H-04846	iLubhukwini	A	A	A	
	i-T51H-04808	iGungununu	B	B	B	
i-Ru Mz9	i-T51H-04913	iNonginqa	B/C	B/C	B/C	
	i-T51H-04923	iMalenge	B/C	B	B	
	i-T51H-04884	iGungununu	B/C	B/C	B/C	
	i-T51H-04908	iGungununu	B/C	B/C	B/C	
i-MRU MzB	i-MzEWR3i	uMzimkhulu	C	B	B	
	i-T52C-04960	uMzimkhulu	B	B	B	
	i-T52D-04948	uMzimkhulu	C	B	B	
	i-T52D-05137	uMzimkhulu	B	B	B	
i-Ru Mz10	i-T52B-04947	iCabane	B	B	B	
i-Ru Mz11	i-T52C-04880		C	C	C	
	i-T52D-05024	iNcalu	B/C	B	B	
	i-T52D-05061	uMgodi	B/C	B	B	
Ru Mz12	i-T52E-05053	iBisi Engenhla	B/C	B	B	
	i-T52F-05104	iBisi Encane	C	C	C	
	i-T52F-05190	iMbumba	B/C	B/C	B/C	

	i-T52F-05139	iBisi Encane	B	B	B
	i-T52G-05226	uMbumbane	B/C	B/C	B/C
	i-T52G-05171	iBisi	B	B	B
	i-T52H-05244	iMahobe	B/C	B/ C	B/ C
	i-MzEWR14r	iBisi	B/C	B/C	B/C
MRU Mz D	i-T52K-05353	uMzimkhulwana	MzEWR17i		
	i-T52K-05475	iNkondwana	B/C	B/C	B/C
	i-MzEWR17i	uMzimkhulwana	B	B	B

iThebula 1.13: i-MRU MzA ne-MZEWR2i

i-EWR	i-TEC (i-REC)	i-nMAR (i-MCM)	i-pMAR (i-MCM)	Ukugeleza kwe-EWR okuncane (i-MCM)	Ukugeleza kwe-EWR okuncane (i-%le-nMAR)	Ingqikithi Yokugeleza kwe-EWR (i-MCM)	Ingqikithi ye-EWR (i-%le-nMAR)	Mandulo (m ³ /s)		Nhlolanja (m ³ /s)	
								u-90%	u-70%	u-90%	u-70%
i-MRU MzA MZEWR2i	B	260.8	190.5	32.6	21.5	64.1	24.6	0.329	0.84	1.911	5.317

iThebula 1.14: i-RU Mz4

i-REC	i-nMAR (i-MCM)	i-pMAR (i-MCM)	Ukugeleza kwe-EWR okuncane (i-MCM)	Ukugeleza kwe-EWR okuncane (i-%le-nMAR)	Ingqikithi Yokugeleza kwe-EWR (i-MCM)	Ingqikithi ye-EWR (i-%le-nMAR)	Mandulo (m ³ /s)		Nhlolanja(m ³ /s)	
							u-90%	u-60%	u-90%	u-60%
i-T51E-04536										
C	8.6	6.8	1.31	15.1	1.98	22.9	0.003	0.010	0.014	0.045
uMzEWR9r										
B/C	110.3	90	20.7	18.7	31.3	28.4	0.289	0.706	1.1	3.052

iThebula 1.15: uMz6

i-REC (i-EWR)	i-nMAR (i-MCM)	i-pMAR (i-MCM)	Ukugeleza kwe-EWR okuncane (i-MCM)	Ukugeleza kwe-EWR okuncane (i-%le-nMAR)	Ingqikithi Yokugeleza kwe-EWR (i-MCM)	Ingqikithi ye-EWR (i-%le-nMAR)	Mandulo (m ³ /s)		Nhlolanja(m ³ /s)	
							u-90%	u-60%	u-90%	u-60%
i-T51F-04674										
C	2.8	1.7	0.23	8.1	0.49	17.1	0.0	0.0	0.004	0.008
i-T51F-04621(MzEWR8r)										
C	116.7	102.3	13.6	11.7	25	21.4	0.16	0.371	1.052	2.206
i-T40G-04722										
C	91.1	81.3	11.27	12.4	20.66	22.7	0.008	0.008	0.248	0.54

iThebula 1.16: RU Mz9

i-REC (i-EWR)	i-nMAR (i-MCM)	i-pMAR (i-MCM)	Ukugeleza kwe-EWR okuncane (i-MCM)	Ukugeleza kwe-EWR okuncane (i-%le- nMAR)	Ingqikithi Yokugeleza kwe-EWR (i-MCM)	Ingqikithi ye-EWR (i- %le- nMAR)	Mandulo (m ³ /s)		Nhlolanja(m ³ /s)	
							u-90%	u-60%	u-90%	u-60%
i-T51H-04913										
B/C	16.7	13.3	2.4	14.6	4.06	24.3	0.008	0.019	0.043	0.090
i-T51H-04923 kanye ne-MRU MzB MZEWR3i										
B	27.2	24.3	30.13	11.5	5.72	21.1	0.000	0.009	0.106	0.174
B	870.5	777.8	172.9	19.9	199.8	23	0.633	1.69	3.308	9.747

iThebula 1.17: i-RU Mz11

i-REC (i-EWR)	i-nMAR (i-MCM)	i-pMAR (i-MCM)	Ukugeleza kwe-EWR okuncane (i-MCM)	Ukugeleza kwe-EWR okuncane (i-%le- nMAR)	Ingqikithi Yokugeleza kwe-EWR (i-MCM)	Ingqikithi ye-EWR (i- %le- nMAR)	Mandulo (m ³ /s)		Nhlolanja(m ³ /s)	
							u-90%	u-60%	u-90%	u-60%
i-T52C-04880										
C	12.6	7.0	1.46	11.5	2.65	20.9	0.008	0.017	0.023	0.054
i-T52D-05024										
B	4.4	2.7	0.52	11.7	1.09	24.4	0.004	0.011	0.008	0.014
i-T52C-05061										
B	5.4	3.4	0.61	11.2	1.3	23.9	0.007	0.014	0.011	0.016

iThebula 1.17: i-RU Mz11

i-REC (i-EWR)	i-nMAR (i-MCM)	i-pMAR (i-MCM)	Ukugeleza kwe-EWR okuncane (i-MCM)	Ukugeleza kwe-EWR okuncane (i-%le- nMAR)	Ingqikithi Yokugeleza kwe-EWR (i-MCM)	Ingqikithi ye-EWR (i- %le- nMAR)	Mandulo (m ³ /s)		Nhlolanja(m ³ /s)	
							u-90%	u-60%	u-90%	u-60%
i-T52C-04880										
C	12.6	7.0	1.46	11.5	2.65	20.9	0.008	0.017	0.023	0.054
i-T52D-05024										
B	4.4	2.7	0.52	11.7	1.09	24.4	0.004	0.011	0.008	0.014
i-T52C-05061										
B	5.4	3.4	0.61	11.2	1.3	23.9	0.007	0.014	0.011	0.016

iThebula 1.18: i-RU Mz12

i-EWR	i-TEC (i-REC)	i- nMAR (i- MCM)	i-pMAR (i-MCM)	Ukugeleza kwe-EWR okuncane (i-MCM)	Ukugeleza kwe-EWR okuncane (i-%le- nMAR)	Ingqikithi Yokugeleza kwe-EWR (i-MCM)	Ingqikithi ye-EWR (i-%le- nMAR)	Mandulo (m ³ /s)		Nhlolanja(m ³ /s)	
								u- 90%	u- 70%	u-90%	u-70%
i-RU Mz12 MZEWR14i	PES B/C	194.6	160.9	60.7	31.2	83.3	42.8	Akukho			

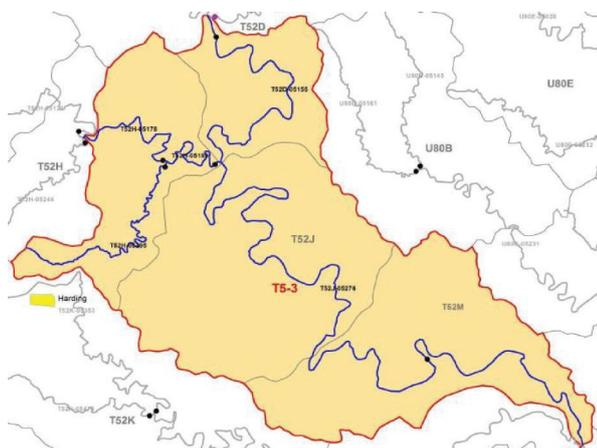
i-T52E-05053	B/C	55.5	43.71	9.33	16.8	14.2	25.6	0.035	0.096	0.137	0.259
i-T52F-05104	C	34.3	22.8	5.41	15.8	8.46	24.7	0.033	0.062	0.117	0.197
i-T52F-05190	B/C	47.3	35.2	9.38	19.8	13.9	29.4	0.041	0.092	0.152	0.259
i-T52F-05139	B	96.1	71.8	21.98	22.9	31.72	33	0.144	0.164	0.497	0.898
i-T52G-05226	B/C	19.2	16.9	3.32	17.3	5.16	26.9	0.026	0.036	0.077	0.129
i-T52G-05171	B	171.2	131.4	36.47	21.3	53.63	31.3	0.372	0.504	0.995	1.395
i-T52H-05244	B/C	9.4	8.9	1.05	11.2	2.17	23	0.008	0.016	0.011	0.025

iThebula 1.19: i-MRU MZ D

i-EWR	i-TEC	i-nMAR (i-MCM)	i-pMAR (i-MCM)	Ukugeleza kwe-EWR okuncane (i-MCM))	Ukugeleza kwe-EWR okuncane (i-%le-nMAR))	Ingqikithi Yokugeleza kwe-EWR (i-MCM)	Ingqikithi ye-EWR (i-%le-nMAR)	Mandulo (m³/s)		Nhlolanja(m³/s)	
								u-90%	u-70%	u-90%	u-70%
i-MRU MZ D MZEWR17i	B (i-REC)	42.5	30	10.13	23.8	12.6	29.6	0.143	0.441	0.295	0.803

UMZIMKULU (T5): i-IUA T5

i-IUA T5-3-UMZIMKULU



iThebula 1.20: i-IUA T5

i-RU	i-SQ	Umfula	i-PES	i-REC	i-TEC
i-MRU MzC	uMzEWR5i	uMzimkhulu	uMzEWR6i		
	uMzEWR6i i-T52J-05276	uMzimkhulu			
i-Ru Mz13	i-T52H-05295	iMagogo	B	B	B
	i-T52H-05178	iBisi	uMzEWR14r		
	i-T52H-05189	iBisi	uMzEWR14r		

iThebula 1.21: i-MRU MzC ne-MzEWR6i

i-EWR	i-TEC (i-REC)	i-nMAR (i-MCM)	i-pMAR (i-MCM)	Ukugeleza kwe-EWR okuncane (i-MCM))	Ukugeleza kwe-EWR okuncane (i-%le-nMAR))	Ingqikithi Yokugeleza kwe-EWR (i-MCM)	Ingqikithi ye-EWR (i-%le-nMAR)	Mandulo (m³/s)		Nhlolanja(m³/s)	
								u-90%	u-60%	u-90%	u-60%
i-MRU MzC uMZEWR6i	A/B	1384	1184	352.9	25.5	417.7	30.2	3.294	13.704	10.514	48.582

iThebula 1.22: RU Mz13

i-REC (i-EWR)	i-nMAR (i-MCM)	i-pMAR (i-MCM)	Ukugeleza kwe-EWR okuncane (i-MCM))	i-EWR Encane (i- %le-nMAR)	Ingqikithi Yokugeleza kwe-EWR (i-MCM)	Ingqikithi ye-EWR (i- %le- nMAR)	Mandulo (m ³ /s)		Nhlolanja(m ³ /s)	
							u-90%	u-60%	u-90%	u-60%
i-T52H-05295										
B	5.8	4.8	0.95	16.2	1.56	26.7	0.0	0.0	0.011	0.020

uMKHOMAZI (U1): i-IUA U1-1

i-IUA U1-1 – INDAWO YASENTABENI
YOMKHOMAZI

iThebula 1.23: I-IUA U1-1

I-RU	I-SQ	uMFULA	I-PES	I-REC	I-TEC
i-RU Mk4	i-U10A-04115	iLotheni	A/B	A/B	A/B
	i-U10A-04202	iNhlatimbe	B	B	B
	i-U10A-04301	iLotheni	B	B	B
i-MRU uMkhomazi A	i-U10B-04239	uMkhomazi	B	B	B
	i-U10B-04337	uMkhomazi	B	B	B
i-RU Mk1	i-U10B-04274	iNhlangezi	A	A	A
	i-U10B-04251	uMkhomazi	A	A	A
i-RU Mk2	i-U10B-04343	uMqatsheni	B	B	B
i-RU Mk3	i-U10C-04347	uMkhomazana	B	B	B
i-RU MK5	i-U10D-04199	iNzinga	A	A	A
	i-U10D-04222	i-Roodraai	B	B	B
	i-U10D-04298	iNzinga	B/C	B	B
i-MRU uMkhomazi B.1	i-U10D-04349	uMkhomazi	i-MK_I_EWR1US		
	i-U10D-04434	uMkhomazi	i-MK_I_EWR1US		

iThebula 1.24: i-RU MK4

i-REC (i-EWR)	i-nMAR (i-MCM)	i-pMAR (i-MCM)	Ukugeleza kwe-EWR okuncane (i-MCM))	i-EWR Encane (i- %le-nMAR)	Ingqikithi Yokugeleza kwe-EWR (i-MCM)	Ingqikithi ye-EWR (i- %le- nMAR)	Mandulo i(m ³ /s)		Nhlolanja(m ³ /s)	
							u-90%	u-60%	u-90%	u-60%
i-U10A-04202										
B	43.5	43.5	8.33	19.1	12.73	29.3	0.026	0.066	0.22	0.372
i-U10A-04301										
B	208.9	208.2	41.22	19.7	62.34	29.8	0.135	0.439	0.93	1.977

iThebula 1.25: i-RU MK2

i-REC (i-EWR)	i-nMAR (i-MCM)	i-pMAR (i-MCM)	Ukugeleza kwe-EWR okuncane (i-MCM))	i-EWR Encane (i- %le-nMAR)	Ingqikithi Yokugeleza kwe-EWR (i-MCM)	Ingqikithi ye-EWR (i- %le- nMAR)	Mandulo (m ³ /s)		Nhlolanja(m ³ /s)	
							u-90%	u-60%	u-90%	u-60%
i-U10B-04343										
B	37.3	36.3	7.57	20.3	11.34	30.4	0.022	0.061	0.186	0.353

iThebula 1.26: i-RU MK3

i-REC (i-EWR)	i-nMAR (i-MCM)	i-pMAR (i-MCM)	Ukugeleza kwe-EWR okuncane (i-MCM)	i-EWR Encane (i-%le-nMAR)	Ingqikithi Yokugeleza kwe-EWR (i-MCM)	Ingqikithi ye-EWR (i-%le-nMAR)	Mandulo (m ³ /s)		Nhlolanja(m ³ /s)	
							u-90%	u-60%	u-90%	u-60%
i-U10C-04347										
B	96.1	91.7	18.79	19.6	28.51	29.7	0.086	0.117	0.444	0.793

iThebula 1.27: i-MRU U10D

i-REC (i-EWR)	i-nMAR (i-MCM)	i-pMAR (i-MCM)	Ukugeleza okuncane (i-MCM)	Ukugeleza okuncane (i-%le-nMAR)	Ingqikithi Yokugeleza kwe-EWR (i-MCM)	Ingqikithi ye-EWR (i-%le-nMAR)	Mandulo (m ³ /s)		Nhlolanja(m ³ /s)	
							u-90%	u-60%	u-90%	u-60%
i-U10D-04222										
B	13.4	12.9	2.70	20.2	4.05	30.4	0.013	0.023	0.061	0.136
i-U10D-04298										
B	82.4	80.4	15.91	19.3	24.3	29.4	0.076	0.182	0.388	0.711

uMKHOMAZI (U1): i-IUA U1-2

i-IUA U1-2 – UMKHOMAZI OPHAKATHI



iThebula 1.28: i-IUA U1-2

i-RU	i-SQ	Umfula	i-PES	i-REC	i-TEC
i-MRU uMkhomazi B.2	i-U10E-04380 Mk_I_EWR1US	uMkhomazi	C	C	C
	i-U10F-04528US	uMkhomazi	MK_I_EWR1US		
i-MRU uMkhomazi B.3	i-U10F-04528DS Mk_I_EWR1DS	uMkhomazi	C	C	C
i-RU6	i-U10F-04560	Luhane	B/C	B/C	B/C
i-RU7	i-U10G-04388	Elands	C	B	B
	i-U10G-04405		C	C	C
	i-U10G-04473	Elands	C	B	B

iThebula 1.29: i-MRU uMKHOMAZI MK_I_EWR1 US (U10E-04380) (KUHLANGANISA i-U10F-04528US) B.3 ne-MK_I_EWR1DS (i-U10F-04528DS)

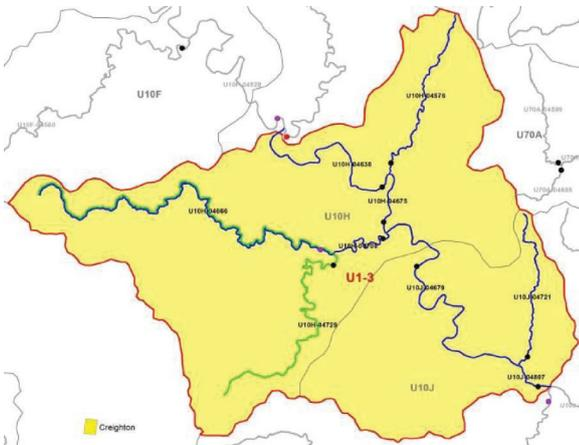
i-EWR	i-TEC	i-nMAR (i-MCM)	i-pMAR (i-MCM)	Ukugeleza kwe-EWR okuncane	Ukugeleza okuncane kwe-EWR (i-%le-nMAR)	Ingqikithi Yokugeleza kwe-EWR (i-MCM)	Ingqikithi ye-EWR (i-%le-nMAR)	Mandulo (m ³ /s)		Nhlolanja(m ³ /s)	
								u-90%	u-60%	u-90%	u-60%
i-MK_I_EWR1	REC: C	683.17	660.72	123.707	18.1	186.07	27.2	0.89	1.42	4.13	5.54
i-MK_I_EWR1 (DS of dam)	REC: C	683.17	660.72	206.9	30.2	540.5	79.1	2.339	2.82	16.12	35.22

iThebula 1.30: i-RU MK

i-REC (i-EWR)	i-nMAR (i-MCM)	i-pMAR (i-MCM)	Ukugeleza okuncane (i-MCM)	Ukugeleza okuncane (i-%le- nMAR)	Ingqikithi Yokugeleza kwe-EWR (i-MCM)	Ingqikithi ye-EWR (i- %le- nMAR)	Mandulo (m ³ /s)		Nhlolanja(m ³ /s)	
							u-90%	u-60%	u-90%	u-60%
i-U10F-04560										
C	36.3	33.1	4.86	13.4	8.28	22.8	0.02	0.053	0.034	0.157

iThebula 1.31: i-RU MK7

i-REC (i-EWR)	i-nMAR (i-MCM)	i-pMAR (i-MCM)	Ukugeleza okuncane (i-MCM)	Ukugeleza okuncane (i-%le- nMAR)	Ingqikithi Yokugeleza kwe-EWR (i-MCM)	Ingqikithi ye-EWR (i- %le- nMAR)	Mandulo (m ³ /s)		Nhlolanja(m ³ /s)	
							u-90%	u-60%	u-90%	u-60%
i-U10G-04388										
B	18.9	16.6	3.95	20.9	6.01	31.8	0.016	0.031	0.029	0.136
i-U10G-04405										
C	8.7	6.9	1.52	17.5	2.32	26.8	0.005	0.015	0.01	0.05
i-U10D-04473										
B	67.1	59.5	12.88	19.2	20.51	30.5	0.048	0.111	0.089	0.272

uMKHOMAZI (U1): IUA U1-3**i-IUA U1-3 -INDAWO I-GORGE YOMKHOMAZI iThebula 1.32: IUA U1-3**

i-RU	i-SQ	Umfula	i-PES	i-REC	i-TEC
i-RU8	i-U10H-04576	iTholeni	B	B	B
i-RU9	i-U10H-04666	iNgudwini	B/C	B	B
	i-U10H-04708	iNgudwini	B	B	B
	i-U10H-04729	uMzalanyoni	C	C	C
i-AMRU uMkhomazi B.4	i-U10H-04638	uMkhomazi	Mk_I_EWR2		
	i-U10H-04675	uMkhomazi			
i-MRU uMkhomazi C	i-U10J-04679 Mk I EWR2	uMkhomazi	B	B	B
i-RU10	i-U10J-04721	iPateni	B	B	B

iThebula 1.33: i-RU MK 8

i-REC (i-EWR)	i-nMAR (i-MCM)	i-pMAR (i-MCM)	Ukugeleza okuncane (i-MCM)	Ukugeleza okuncane (i-%le- nMAR)	Ingqikithi Yokugeleza kwe-EWR (i-MCM)	Ingqikithi ye-EWR (i- %le- nMAR)	Mandulo (m ³ /s)		Nhlolanja(m ³ /s)	
							u-90%	u-60%	u-90%	u-60%
i-U10H-04567										
B	14.1	10.7	2.57	18.3	4.15	29.5	0.012	0.019	0.036	0.061

iThebula 1.34: i-RU MK9

i-REC (i-EWR)	i-nMAR (i-MCM)	i-pMAR (i-MCM)	Ukugeleza okuncane (i-MCM)	Ukugeleza okuncane (i-%le-nMAR)	Ingqikithi Yokugeleza kwe-EWR (i-MCM)	Ingqikithi ye-EWR (i-%le-nMAR)	Mandulo (m³/s)		Nhlolanja(m³/s)	
							u-90%	u-60%	u-90%	u-60%
i-U10H-04666										
B	20.4	13.2	2.48	12.2	4.57	22.5	0.002	0.002	0.045	0.073
i-U10H- 04708										
C	47.2	35.6	7.02	14.9	12.4	26.3	0.007	0.012	0.122	0.204
i-U10H-04729										
B	23.0	19.6	4.4	19.1	7.01	30.5	0.016	0.038	0.031	0.093

iThebula 1.35: i-MRU uMKHOMAZI C ne-MK_I_EWR2

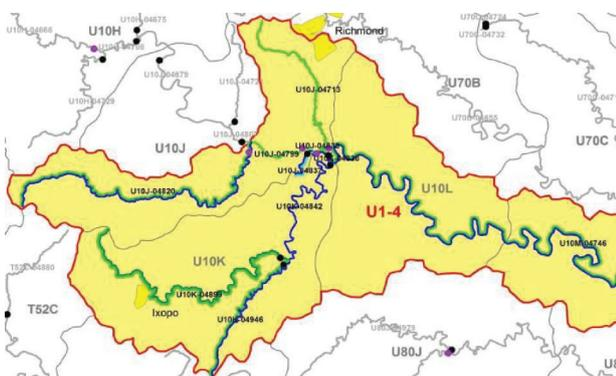
i-EWR	i-TEC	i-nMAR (i-MCM)	i-pMAR (i-MCM)	Ukugeleza kwe-EWR okuncane	Ukugeleza okuncane kwe-EWR (i-%le-nMAR)	Ingqikithi Yokugeleza kwe-EWR (i-MCM)	Ingqikithi ye-EWR (i-%le-nMAR)	Mandulo (m³/s)		Nhlolanja(m³/s)	
								u-90%	u-60%	u-90%	u-60%
uMK_I_EWR2	i-REC: B	890.91	838.35	151.2	14.2	241.5	35.8	1.551	2.869	5.991	10.488
	B	890.91	838.35	262.1	29.4	677	76	2.743	2.37	18.125	46.35

iThebula 1.36: i-RU MK 10

i-REC (i-EWR)	i-nMAR (i-MCM)	i-pMAR (i-MCM)	Ukugeleza okuncane (i-MCM)	Ukugeleza okuncane (i-%le-nMAR)	Ingqikithi Yokugeleza kwe-EWR (i-MCM)	Ingqikithi ye-EWR (i-%le-nMAR)	Mandulo (m³/s)		Nhlolanja(m³/s)	
							u-90%	u-60%	u-90%	u-60%
i-U10J-04721										
B	6.2	4.0	1.43	22.9	2.13	34.3	0.008	0.017	0.014	0.045

uMKHOMAZI (U1): i-IUA U1-4

i-IUA U1-4 - uMKHOMAZI ONGEZANSI



iThebula 1.37

i--RU	i-SQ	Umfula	i-PES	i-REC	i-TEC
i-RU11	i-U10J-04820	iLufafa	B/C	B	B
i-MRU uMkhomazi D	i-U10J-04807	uMkhomazi	uMk_I_EWR3		
	i-U10J-04799	uMkhomazi			
	i-U10J-04833	uMkhomazi			
	i-U10K-04838	uMkhomazi			
	i-U10M-04746 Mk_I_EWR3	uMkhomazi			
i-RU12	i-U10J-04713	uMkobeni	C	B	B
	i-U10K-04842	iNhlavini	B	B	B

i-U10K-04899	iXobho	C/D	C/D	C/D
i-U10K-04946	iNhlabeni	B/C	B/C	B/C

iThebula 1.38: i-RU MK 11

i-REC (i-EWR)	i-nMAR (i-MCM)	i-pMAR (i-MCM)	Ukugeleza okuncane (i-MCM)	Ukugeleza okuncane (i-%le-nMAR)	Ingqikithi Yokugeleza kwe-EWR (i-MCM)	Ingqikithi ye-EWR (i-%le-nMAR)	Mandulo (m ³ /s)		Nhlolanja(m ³ /s)	
							u-90%	u-60%	u-90%	u-60%
i-U10J-04820										
B	26.1	21.5	4.26	16.3	6.94	26.6	0.023	0.04	0.057	0.094

iThebula 1.39: i-MRU yo-uMKHOMAZI D ne-MK_I_EWR3

i-EWR	i-TEC	i-nMAR (i-MCM)	i-pMAR (i-MCM)	Ukugeleza okuncane kwe-EWR okuncane	Ukugeleza okuncane kwe-EWR (i-%le-nMAR)	Ingqikithi Yokugeleza kwe-EWR (i-MCM)	Ingqikithi ye-EWR (i-%le-nMAR)	Mandulo (m ³ /s)		Nhlolanja(m ³ /s)	
								u-90%	u-60%	u-90%	u-60%
i-MK_I_EWR3	i-REC: C	1068.6	983.23	223.42	21.2	332.8	31.1	1.532	2.203	5.589	7.668
	C	1068.6	983.23	308.6	28.9	813.5	76.1	2.743	3.383	19.944	48.722

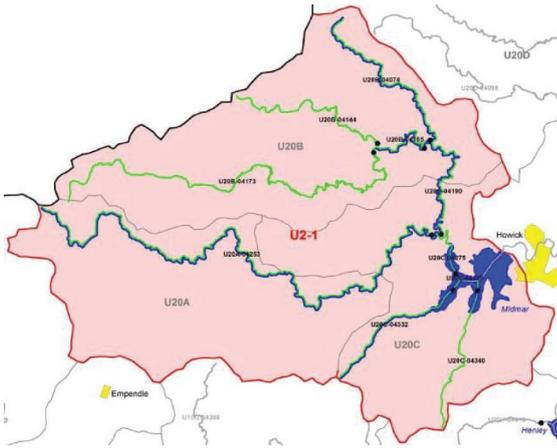
iThebula 1.40: i-RU MK12

i-REC (i-EWR)	i-nMAR (i-MCM)	i-pMAR (i-MCM)	Ukugeleza okuncane (i-MCM)	Ukugeleza okuncane (i-%le-nMAR)	Ingqikithi Yokugeleza kwe-EWR (i-MCM)	Ingqikithi ye-EWR (i-%le-nMAR)	Mandulo (m ³ /s)		Nhlolanja(m ³ /s)	
							u-90%	u-60%	u-90%	u-60%
i-U10J-04713										
B	13.9	11.7	2.86	20.6	4.34	31.5	0.012	0.022	0.024	0.102
i-U10K-04842										
B	40.2	29.0	6.19	15.4	10.48	26.1	0.012	0.045	0.086	0.286
i-U10K-04899										
C/D	19.1	11.8	2.05	10.7	3.61	18.9	0.0	0.0	0.014	0.08
i-U10K-04946										
B/C	6.7	4.5	0.99	14.8	1.65	24.8	0.0	0.0	0.012	0.034

uMNGENI(U2): i-IUA U2-1

i-IUA U2-1 - uMNGENI: ISIZIBA SEDAMU I-MIDMAR

iThebula 1. 41: i-IUA U2-1



i--RU	i-SQ	Umfula	i-PES	i-REC	i-TEC
i-MRU uMnA	i-U20A-04253 Mg_R_EWR1	uMngeni	C/D	C/D	C/D
	i-U20C-04275	uMngeni	Uxhumene ne-Mg_R_EWR1		
i-RU uMn1	i-U20B-04074	iNdiza	B/C	B	B
	i-U20B-04144 us IBT	iMpofana	C	C	C
	i-U20B-04173	i-Lions	C	B	B
i-RU uMn2	i-U20B-04144 ds IBT	iMpofana	C	C	C
	i-U20B-04185	i-Lions	B/C	B	B/C
	i-U20C-04190	i-Lions	B/C	B	B
i-RU uMn3	i-U20C-04332	iGqishi	B/C	B	B
	i-U20C-04340	iNguklu	C	C	C

iThebula 1.42: i-MRU uMnA ne-Mg_R_EWR1

i-EWR	i-TEC	i-nMAR (i-MCM)	i-pMAR (i-MCM)	Ukugeleza kwe-EWR okuncane	Ukugeleza okuncane kwe-EWR (i-%le-nMAR)	Ingqikithi Yokugeleza kwe-EWR (i-MCM)	Ingqikithi ye-EWR (i-%le-nMAR)	Mandulo (m ³ /s)		Nhlolanja(m ³ /s)	
								u-90%	u-60%	u-90%	u-60%
i-Mg_R_EWR1	REC: C/D	79.22	60.46	8.013	10.1	17.221	21.7	0.016	0.098	0.179	0.327

iThebula 1.43: i-RU uMn1

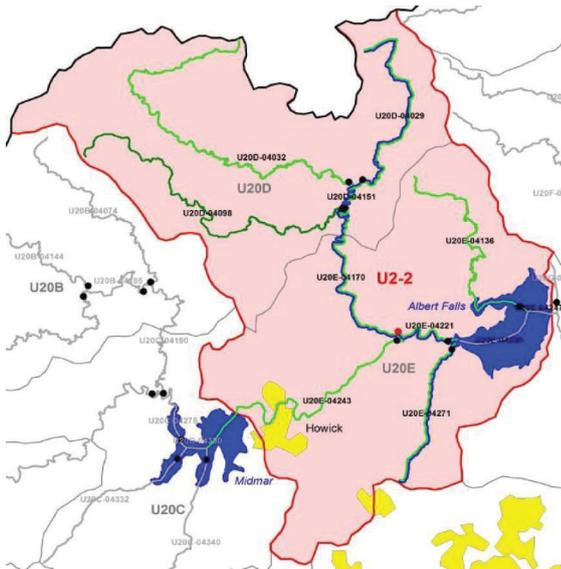
i-REC (i-EWR)	i-nMAR (i-MCM)	i-pMAR (i-MCM)	Ukugeleza okuncane (i-MCM)	Ukugeleza okuncane (i-%le-nMAR)	Ingqikithi Yokugeleza kwe-EWR (i-MCM)	Ingqikithi ye-EWR (i-%le-nMAR)	Mandulo (m ³ /s)		Nhlolanja(m ³ /s)	
							u-90%	u-60%	u-90%	u-60%
i-U20B-04074										
B	12.3	10.9	2.73	22.2	3.89	31.7	0.011	0.035	0.016	0.068
i-U20B-04173										
B	39.8	34.3	6.64	16.6	10.11	25.4	0.029	0.142	0.036	0.235

iThebula 1.44: i-RU uMn3

i-REC (i-EWR)	i-nMAR (i-MCM)	i-pMAR (i-MCM)	Ukugeleza okuncane (i-MCM)	Ukugeleza okuncane (i-%le-nMAR)	Ingqikithi Yokugeleza kwe-EWR (i-MCM)	Ingqikithi ye-EWR (i-%le-nMAR)	Mandulo (m ³ /s)		Nhlolanja(m ³ /s)	
							u-90%	u-60%	u-90%	u-60%
i-U20C-04332										
B	15.9	12.9	3.48	21.9	4.91	30.9	0.004	0.023	0.019	0.113
i-U20C-04340										
C	7.0	5.9	1.35	19.3	1.94	27.7	0.004	0.012	0.011	0.039

uMNGENI(U2): i-IUA U2-2

IDAMU I-MIDMAR KUYA EDAMINI I-ALBERT FALLS



iThebula 1.45: i-IUA U2-2

i--RU	i-SQ	Umfula	i-PES	i-REC	i-TEC
i-RU uMn4	i-U20D-04029	i-Yarrow	B/C	B	B
	i-U20D-04098	iKusane	D	D	D
i-MRU KarA	i-U20D-04032	i-Karkloof	C	C	C
i-MRU KarB	i-U20D-04151	i-Karkloof	B/C	B	B
i-MRU KarC	i-U20E-04170 Mg R EWR3	i-Karkloof	B	B	B
i-MRU uMnB	i-U20E-04221	uMngeni	B/C	B/C	B/C
	i-U20E-04243 Mg I EWR 2	uMngeni	C	C	C
i-RU uMn5	i-U20E-04136	iNculwane	C	C	C
	i-U20E-04271	i-Doring Spruit	B/C	B/C	B/C
i-RU uMn6	i-U20F-04011	i-Sterkspruit	C/D	C/D	C/D
	i-U20F-04095 in IUA U2-3	iMpolweni	C/D	C/D	C/D

iThebula 1.46: i-RU uMn4 (i-U20D-04029, 04098)

i-REC (i-EWR)	i-nMAR (i-MCM)	i-pMAR (i-MCM)	Ukugeleza okuncane (i-MCM)	Ukugeleza okuncane (i-%le-nMAR)	Ingqikithi Yokugeleza kwe-EWR (i-MCM)	Ingqikithi ye-EWR (i-%le-nMAR)	Mandulo (m ³ /s)		Nhlolanja(m ³ /s)	
							u-90%	u-60%	u-90%	u-60%
i-U20D-04029										
B	11.6	7.8	2.02	17.5	3.18	27.5	0.006	0.021	0.018	0.063
i-U20D-04098										
D	16.9	12.5	2.28	13.5	3.48	20.7	0.003	0.012	0.011	0.065

iThebula 1.47: i-MRU KarA (i-U20D-04032)

i-REC (i-EWR)	i-nMAR (i-MCM)	i-pMAR (i-MCM)	Ukugeleza okuncane (i-MCM)	Ukugeleza okuncane (i-%le-nMAR)	Ingqikithi Yokugeleza kwe-EWR (i-MCM)	Ingqikithi ye-EWR (i-%le-nMAR)	Mandulo (m ³ /s)		Nhlolanja(m ³ /s)	
							u-90%	u-60%	u-90%	u-60%

i-U20D-04032										
C	29.72	26.54	n/a	n/a	13.10	44	0.056	0.009	0.010	0.001

*Kulinganiselwe nge-Mn_R_EWR3 (Umfula i-Karkloof, IsimoSemvelo B).

iThebula 1.48: i-MRU KarB (i-U20D-04151)

i-REC (i-EWR)	i-nMAR (i-MCM)	i-pMAR (i-MCM)	Ukugeleza okuncane (i-MCM)	Ukugeleza okuncane (i-%le-nMAR)	Ingqikithi Yokugeleza kwe-EWR (i-MCM)	Ingqikithi ye-EWR (i-%le-nMAR)	Mandulo (m ³ /s)		Nhlolanja(m ³ /s)	
							u-90%	u-60%	u-90%	u-60%
U20D-04151										
B	42.22	35.19	n/a	n/a	18.61	44	0.079	0.012	0.015	0.002

*Kulinganiselwe nge-Mn_R_EWR3 (Umfula i-Karkloof, IsimoSemvelo B).

iThebula 1.49: i-KarC ne-Mg_R_EWR3

i-EWR	i-TEC	i-nMAR (i-MCM)	i-pMAR (i-MCM)	Ukugeleza kwe-EWR okuncane	Ukugeleza okuncane kwe-EWR (i-%le-nMAR)	Ingqikithi Yokugeleza kwe-EWR (i-MCM)	Ingqikithi ye-EWR (i-%le-nMAR)	Mandulo (m ³ /s)		Nhlolanja(m ³ /s)	
								u-90%	u-60%	u-90%	u-60%
Mg_R_EWR3	REC: B	70.11	56.5	19.111	27.3	30.489	43.5	0.032	0.245	0.203	0.758

iThebula 1.50: i-MRU uMnB ne-Mg_I_EWR2

i-EWR	i-TEC	i-nMAR (i-MCM)	i-pMAR (i-MCM)	Ukugeleza kwe-EWR okuncane	Ukugeleza okuncane kwe-EWR (i-%le-nMAR)	Ingqikithi Yokugeleza kwe-EWR (i-MCM)	Ingqikithi ye-EWR (i-%le-nMAR)	Mandulo (m ³ /s)		Nhlolanja(m ³ /s)	
								u-90%	u-60%	u-90%	u-60%
i-Mg_I_EWR2	REC: C	228.19	105.4	33.5	14.7	45.61	20.0	0.46	0.81	0.45	0.99

iThebula 1.51: i-RU uMn5

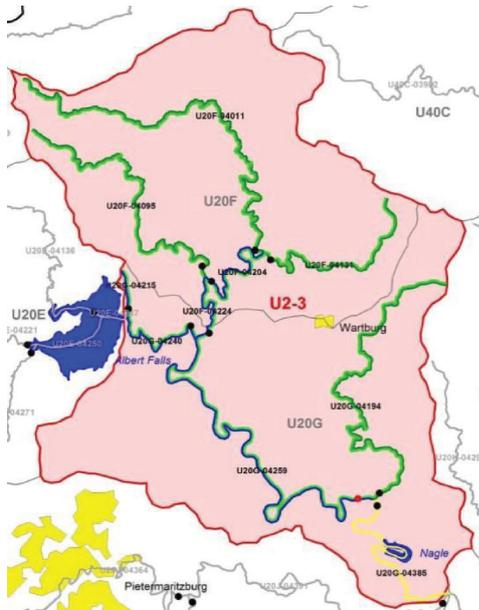
i-REC (i-EWR)	i-nMAR (i-MCM)	i-pMAR (i-MCM)	Ukugeleza okuncane (i-MCM)	Ukugeleza okuncane (i-%le-nMAR)	Ingqikithi Yokugeleza kwe-EWR (i-MCM)	Ingqikithi ye-EWR (i-%le-nMAR)	Mandulo (m ³ /s)		Nhlolanja(m ³ /s)	
							u-90%	u-60%	u-90%	u-60%
i-U20E-04136										
C	14.2	10.7	1.88	13.3	3.19	22.5	0.004	0.016	0.016	0.064
i-U20E- 04271										
B/C	8.1	6.5	1.60	19.7	2.36	29.1	0.006	0.022	0.014	0.041

iThebula 1.52: i-RU uMn6

i-REC (i-EWR)	i-nMAR (i-MCM)	i-pMAR (i-MCM)	Ukugeleza okuncane (i-MCM)	Ukugeleza okuncane (i-%le-nMAR)	Ingqikithi Yokugeleza kwe-EWR (i-MCM)	Ingqikithi ye-EWR (i-%le-nMAR)	Mandulo (m ³ /s)		Nhlolanja(m ³ /s)	
							u-90%	u-60%	u-90%	u-60%
i-U20F-04011										
C/D	30.3	13.4	3.33	11.0	5.61	18.5	0.004	0.036	0.017	0.096
I=U20F-04095										
C/D	17.6	7.8	1.44	8.2	2.83	16.1	0.004	0.017	0.011	0.074

uMNGENI (U2): i-IUA U2-3

i-IUA U2-3: ISIZIBA uMNGENI SEDAMU I-ALBERT FALLS KUYA EKHULANGANENI iThebula 1.53: i-IUA U2-3 KOMNSUNDUZE



i--RU	i-SQ	Umfula	i-PES	i-REC	i-TEC
i-RU uMn7	i-U20F-04131	uMhlalane	C/D	C/D	C/D
	i-U20F-04204	i-Sterkspruit	B/C	B/C	B/C
	i-U20F-04224	iMpolweni	B/C	B/C	B/C
	i-U20G-04194	uMkabela	C/D	C/D	C/D
	i-U20G-04215	Umfula i-Cramond	B/C	B/C	B/C
i-MRU uMnC	i-U20G-04240	uMngeni	B/C	B/C	B/C
	i-U20G-04259	uMngeni	B/C	B	B/C
	-U20G-04385	uMngeni	B/C	B/C	B/C

iThebula 1.54: Ukucaciswa Kwemvelo kwe-RU uMn7

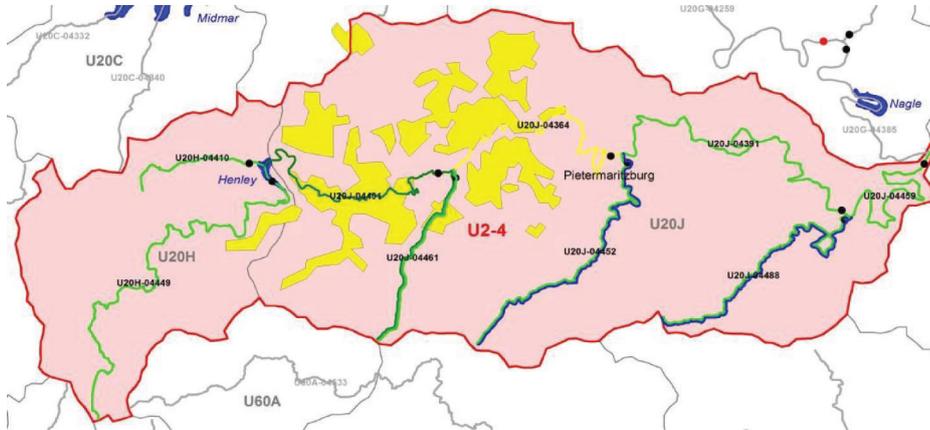
i-REC (i-EWR)	i-nMAR (i-MCM)	i-pMAR (i-MCM)	Ukugeleza okuncane (i-MCM)	Ukugeleza okuncane (i-%le-nMAR)	Ingqikithi Yokugeleza kwe-EWR (i-MCM)	Ingqikithi ye-EWR (i-%le-nMAR)	Mandulo (m³/s)		Nhlolanja(m³/s)	
							u-90%	u-60%	u-90%	u-60%
i-U20F-041131										
C/D	14.5	6.3	1.52	10.5	2.59	17.9	0.004	0.015	0.011	0.06
i-U20F-04204										
B/C	48.8	22.4	5.67	11.6	9.61	19.7	0.012	0.065	0.053	0.185
i-U20F-04224										
B/C	70.7	33.6	9.85	13.9	15.43	21.8	0.015	0.101	0.073	0.336
i-U20G-04194										
C/D	19.9	16.8	1.6	8.0	3.4	17.1	0.005	0.016	0.013	0.081
i-U20G-04215										
B/C	0.8	0.7	0.09	11.2	0.17	21.0	0.0	0.0	0.0	0.002

iThebula 1.55: i-MRU uMnC

i-SQ	Umfula	i-PES	i-REC	Imfuneko	i-TEC
i-U20G-04259	uMngeni	B/C	B	Alukho ushintsho olungabakhona ekusebenzeni.	B/C

uMNGENI (U2): i-IUA U2-4

i-IUA U2-4: uMNSUNDUZE



iThebula 1.56: i-IUA U2-4

i--RU	i-SQ	Umfula	i-PES	i-REC	i-TEC
i-RU uMn8	i-U20H-04410	iNqabeni	C	C	C
	i-U20J-04452	iMpushini	B/C	B	B
	i-U20J-04461	i-Slang Spruit	C/D	C/D	C/D
	i-U20J-04488	uMshwati	B/C	B	B
i-MRU Duze A	i-U20H-04449	uMnsunduze	C	C	C
i-MRU Duze B	i-U20J-04364	uMnsunduze	D/E	D	D
	i-Mg_R_EWR4	uMnsunduze	D	D	D
i-MRU Duze C	i-U20J-04391	uMnsunduze	C	C	C
i-MRU Duze D	i-U20J-04459	uMnsunduze	C	B	C

iThebula 1.57: i-RU uMn8

i-REC (i-EWR)	i-nMAR (i-MCM)	i-pMAR (i-MCM)	Ukugeleza okuncane (i-MCM)	Ukugeleza okuncane (i-%le-nMAR)	Ingqikithi Yokugeleza kwe-EWR (i-MCM)	Ingqikithi ye-EWR (i-%le-nMAR)	Mandulo (m ³ /s)		Nhlolanja(m ³ /s)	
							u-90%	u-60%	u-90%	u-60%
i-U20H-04410										
C	5.5	5.5	0.93	16.8	1.39	25.1	0.007	0.014	0.011	0.023
i-U20J-04452										
B	6.8	5.4	1.43	21.2	2.08	30.7	0.017	0.020	0.013	0.030
i-U20J-04461										
C/D	4	3.8	0.58	14.5	0.91	22.8	0.003	0.013	0.004	0.016
i-U20J-04488										
B	7.3	5.9	1.58	21.8	2.27	31.3	0.017	0.026	0.016	0.034

* Ukugeleza okwenzelwa umthetho ka-B /C

iThebula 1.58: i-MRU DUZE A

i-REC							Mandulo (m ³ /s)	Nhlolanja(m ³ /s)

(i-EWR)	i-nMAR (i-MCM)	i-pMAR (i-MCM)	Ukugeleza okuncane (i-MCM)	Ukugeleza okuncane (i-%le-nMAR)	Inggikithi Yokugeleza kwe-EWR (i-MCM)	Inggikithi ye-EWR (i-%le-nMAR)	u-90%	u-60%	u-90%	u-60%
i-U20H-04449										
C	32	32	4.85	15.0	7.51	23.3	0.022	0.056	0.097	0.172

i-MRU DUZE B ne-Mg_R_EWR4 (U20J-0364) (kuhlanganisa i-U20J-04401)

iThebula 1.59: i-MRU Duze C (i-U20J-04391)

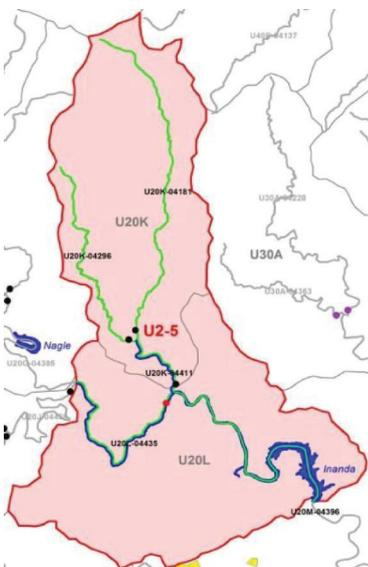
i-REC (i-EWR)	i-nMAR (i-MCM)	i-pMAR (i-MCM)	Ukugeleza okuncane (i-MCM)	Ukugeleza okuncane (i-%le-nMAR)	Inggikithi Yokugeleza kwe-EWR (i-MCM)	Inggikithi ye-EWR (i-%le-nMAR)	Mandulo (m³/s)		Nhlolanja(m³/s)	
							u-90%	u-60%	u-90%	u-60%
i-U20J-04391										
C	85.3	101.4	14.78	17.3	22.52	26.4	0.162	0.306	0.307	0.438

iThebula 1.60: i-MRU Duze D (i-U20J-04459)

i-REC (i-EWR)	i-nMAR (i-MCM)	i-pMAR (i-MCM)	Ukugeleza okuncane (i-MCM)	Ukugeleza okuncane (i-%le-nMAR)	Inggikithi Yokugeleza kwe-EWR (i-MCM)	Inggikithi ye-EWR (i-%le-nMAR)	Mandulo (m³/s)		Nhlolanja(m³/s)	
							u-90%	u-60%	u-90%	u-60%
i-U20J-04459										
C	94.7	109.4	16.51	17.4	25.26	26.7	0.167	0.309	0.321	0.483

uMNGENI (U2): i-IUA U2-5

IUA U2-5: IPHAKATHI LOMFULA uMNGENI LOKUHLANGANA KOMNSUNDUZE KUYA EDAMINI INANDA



iThebula 1.61: i-IUA U2-5

i-RU	i-SQ	Umfula	i-PES	i-REC	i-TEC	i-PR
i-MRU uMn D	i-U20L-04435 Mg_I_EWR 5	uMngeni	D	D	D	3
	i-U20M-04396	uMngeni (isiziba sedamu Inanda)				
i-RU uMn9	i-U20K-04181	uMqeku	C	C	C	2
	i-U20K-04296	iTholeni	C	B/C	B/C	
	i-U20K-04411	uMqeku	B/C	B	B	

iThebula 1.62: i-MRU uMn D ne-Mg_I_EWR5 (i-U20L-04435) (KUHLANGANISA i-U20M-04396)

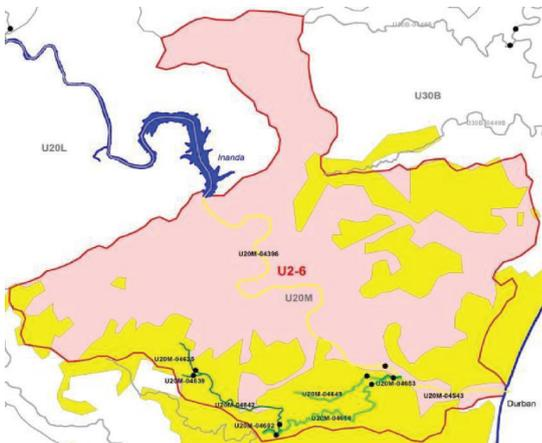
i-EWR	i-TEC	i-nMAR (i-MCM)	i-pMAR (i-MCM)	Ukugeleza kwe-EWR okuncane	Ukugeleza okuncane kwe-EWR (i-%le-nMAR)	Ingqikithi Yokugeleza kwe-EWR (i-MCM)	Ingqikithi (i-%le-nMAR)	Mandulo (m ³ /s)		Nhlolanja(m ³ /s)	
								u-90%	u-60%	u-90%	u-60%
i-Mg_I_EWR5	REC: D	583.7	245.3	123.47	21.20	141.81	24.3	0.856	2.017	1.655	2.477

iThebula 1.63: i-RU uMn9 (i-U20K-04181, 04296, 04411)

i-REC (i-EWR)	i-nMAR (i-MCM)	i-pMAR (i-MCM)	Ukugeleza okuncane (i-MCM)	Ukugeleza okuncane (i-%le-nMAR)	Ingqikithi Yokugeleza kwe-EWR (i-MCM)	Ingqikithi (i-%le-nMAR)	Mandulo (m ³ /s)		Nhlolanja(m ³ /s)	
							u-90%	u-60%	u-90%	u-60%
i-U20K-04181										
C	19.5	17.7	4.03	20.7	5.76	29.5	0.022	0.069	0.016	0.083
i-U20K-04296										
B/C*	4.2	3.8	0.59	14.1	0.93	22.4	0.003	0.007	0.001	0.009
i-U20K-04411										
B*	26.2	23.8	5.29	20.1	7.78	29.6	0.034	0.11	0.029	0.133

uMNGENI (U2): i-IUA U2-6

IUA U2-6: INGAPHANSI LEDAMU I-INANDA KUYA ESIZALWENI



iThebula 1.64: i-IUA U2-6

i--RU	i-SQ	Umfula	i-PES	i-REC	i-TEC
i-RU uMn10	i-U20M-04625		D	D	D
	i-U20M-04639	i-Palmiet	D	D	D
	i-U20M-04642	i-Palmiet	D	D	D
	i-U20M-04649	iMbongokazi	C	C	C
	i-U20M-04653	i-Palmiet	C/D	C/D	C/D
	i-U20M-04659	i-Palmiet	C	C	C
	i-U20M-04682		C/D	C/D	C/D

iThebula 1.65: i-RU uMn 10

i-REC (i-EWR)	i-nMAR (i-MCM)	i-pMAR (i-MCM)	Ukugeleza okuncane (i-MCM)	Ukugeleza okuncane (i-%le-nMAR)	Ingqikithi Yokugeleza kwe-EWR (i-MCM)	Ingqikithi (i-%le-nMAR)	Mandulo (m ³ /s)		Nhlolanja(m ³ /s)	
							u-90%	u-60%	u-90%	u-60%
i-U20M-04642										
D	1.6	1.6	0.24	15.1	0.39	24.2	0.005	0.005	0.001	0.006

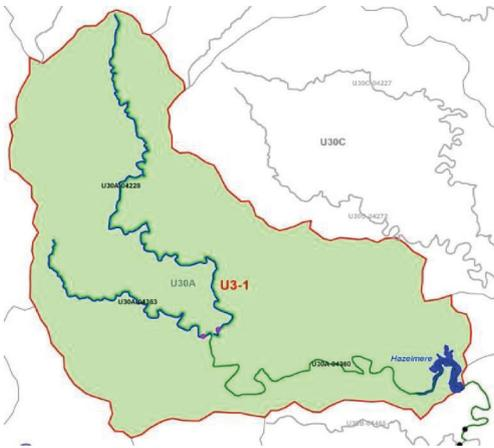
i-U20M-04649										
C	0.5	0.8	0.08	10.5	0.15	19.5	0.000	0.001	0.001	0.002
i-U20M-04653										
C/D	3.9	3.9	0.49	12.8	0.87	22.4	0.003	0.012	0.004	0.012
i-U20M-04659										
C	2.9	2.9	0.57	19.6	0.88	30.1	0.003	0.009	0.004	0.015

UMDLOTI (U3) kanye NOGU OLUSENYAKATHO (i-U3 kanye ne-U5)

i-IUA 3-1 (i-RU U3.1): uMDLOTI

i-IUA U3-1 – ISIZIBA SOMDLOTI WEDAMU I-HAZELMERE

iThebula 1.66: IUA 3-1



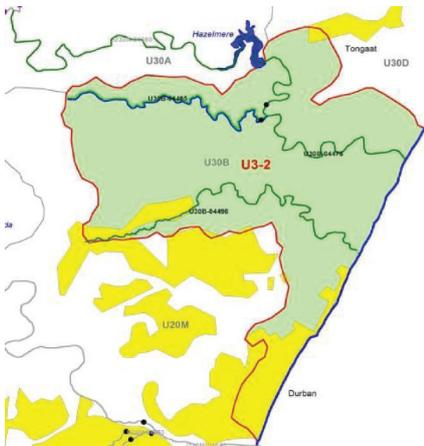
i-RU	i-SQ	Umfula	i-PES	i-REC	i-TEC	i-PR
i-RU U3.1	i-U30A-04228	uMdloti	B/C	B	B	3WQ
	i-U30A-04363	uMwangala	B/C	B	B	
	i-U30A-04360	uMdloti	D	D	D	

iThebula 1.67: i-U30A

i-REC (i-EWR)	i-nMAR (i-MCM)	i-pMAR (i-MCM)	Ukugeleza okuncane (i-MCM)	Ukugeleza okuncane (i-%le- nMAR)	Ingqikithi Yokugeleza kwe-EWR (i-MCM)	Ingqikithi (i-%le- nMAR)	Mandulo (m ³ /s)		Nhlolanja(m ³ /s)	
							u-90%	u-60%	u-90%	u-60%
i-U30A-04228										
B*	29.8	29	4.97	16.7	8.42	28.3	0.03	0.075	0.067	0.133
i-U30A-04363										
B	10.6	10.3	1.87	17.6	3.10	29.2	0.024	0.027	0.025	0.049
i-U30A-04360										
D	73.9	61.4	6.4	8.7	12.66	17.1	0.031	0.126	0.064	0.2

i-IUA 3-2 (i-RU U3.2):

i-IUA U3-2 – i-BLACK MHLASHINI



iThebula 1.68: i-IUA U3-2

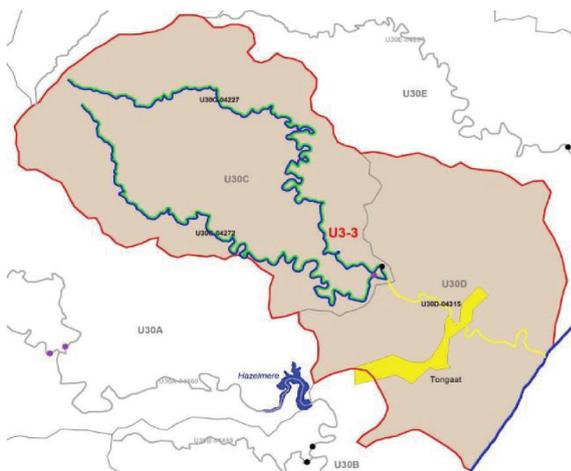
i--RU	i-SQ	Umfula	i-PES	i-REC	i-TEC
i-RU U3.2	i-U30B-04465	<i>i-Black Mhlashini</i>	B/C	B/C	B/C

iThebula 1.69: i-U30B

i-REC (i-EWR)	i-nMAR (i-MCM)	i-pMAR (i-MCM)	Ukugeleza okuncane (i-MCM)	Ukugeleza okuncane (i-%le-nMAR)	Ingqikithi Yokugeleza kwe-EWR (i-MCM)	Ingqikithi (i-%le-nMAR)	Mandulo (m ³ /s)		Nhlolanja(m ³ /s)	
							u-90%	u-60%	u-90%	u-60%
i-U30B-04465										
B/C	5.5	5.4	1.01	18.5	1.63	29.7	0.005	0.014	0.012	0.031

IUA 3-3 (RU U3.3): uTHONGATI

IUA U3-3 –UTHONGATI

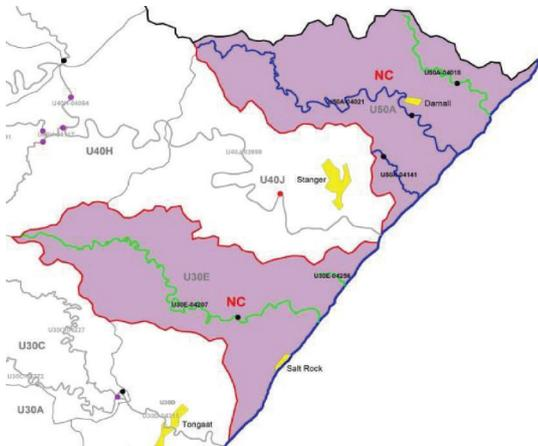


iThebula 1.70: i-RU U3.3

i-RU	i-SQ	Umfula	i-PES	i-REC	i-TEC	i-PR
i-RU U3.3	i-U30C-04227	uThongathi	B/C	B/C	B/C	2
	i-U30C-04272	iMona	B/C	B	B/C	

iThebula 1.71: i-U30C

i-REC (i-EWR)	i-nMAR (i-MCM)	i-pMAR (i-MCM)	Ukugeleza okuncane (i-MCM)	Ukugeleza okuncane (i-%le- nMAR)	Ingqikithi Yokugelez a kwe- EWR (i- MCM)	Ingqikithi (i-%le- nMAR)	Mandulo		Nhlolanja	
							u-90%	u-60%	u-90%	u-60%
i-U30C-04227										
B/C	23.8	23.3	2.72	11.4	5.36	22.6	0.008	0.027	0.013	0.05
i-U30C-04272										
B	17.1	16.8	1.95	11.4	3.88	22.6	0.009	0.017	0.012	0.041

i-IU NCC**i-IUA NCC - IQOQO ELISOGWINI
OLUSENYAKATHO****iThebula 1.72: RU NC**

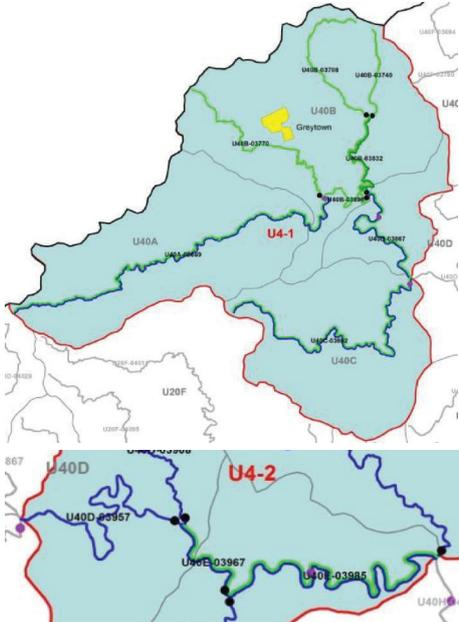
i--RU	i-SQ	Umfula	i-PES	i-REC	i-TEC
i-RU NC.1	i-U30E-04207	uMhlali	C	C	C
i-RU NC.2	i-U50A-04018	iZinkwazi	B/C	B/C	B/C
	i-U50A-04021	iNonoti	B/C	B/C	B/C
	i-U50A-04141	uMdlotane	B/C	B/C	B/C

iThebula 1.73: i-U30E

i-REC (i-EWR)	i-nMAR (i-MCM)	i-pMAR (i-MCM)	Ukugeleza okuncane (i-MCM)	Ukugeleza okuncane (i-%le- nMAR)	Ingqikithi Yokugeleza kwe-EWR (i-MCM)	Ingqikithi (i-%le- nMAR)	Mandulo (m ³ /s)		Nhlolanja(m ³ /s)	
							u-90%	u-60%	u-90%	u-60%
i-U30E-04207										
C	33.2	32.0	4.58	13.8	8.52	25.6	0.01	0.028	0.027	0.152
i-U50A-04018										
B/C	11	10.7	2.62	23.8	3.95	35.9	0.015	0.035	0.022	0.063
i-U50A-04021										
B/C	30.5	26.0	3.66	12	7.31	23.9	0.018	0.033	0.028	0.083

UMVOTI (U4): i-IUA U4-1 no-U4-2 (ISIGCEME SOMFULA UMVOTI)

i-IUA U4-1 no-U4-2 (uMVOTI KUPHELA)



iThebula 1.74: i-IUA U4-1 kanye no-U4-2

i--RU	i-SQ	Umfula	i-PES	i-REC	i-TEC
i-MRU Heyns A	i-U40B-03770 Mv I_EWR1	i-Heinespruit	C	C	C
i-MRU uMvoti A	i-U40A-03869	uMvoti	B/C	B	B
i-RU Mv 1	i-U40B-03708	i-Intinda	C	C	C
	i-U40B-03740	uMvozana	C	C	C
	i-U40B-03832	uMvozana	C/D	C/D	C/D
i-RU MV 2	i-U40C-03982	iKhamanzi	B/C	B	B
i-MRU uMvoti B	i-U40B-03896	uMvoti	i-Mv_I_EWR2		
	i-U40D-03867	uMvoti			
	i-U40D-03957	uMvoti			
	i-U40E-03967	uMvoti			
	i-U40E-03985	uMvoti			

iThebula 1.75: i-MRU HEYNS A ne-MV_I_EWR1

i-EWR	i-TEC (i-REC)	i-nMAR (i-MCM)	i-pMAR (i-MCM)	Ukugeleza kwe-EWR okuncane (i-MCM)	Ukugeleza kwe-EWR okuncane (i-%le-nMAR)	Ingqikithi Yokugeleza kwe-EWR (i-MCM)	Ingqikithi (i-%le-nMAR)	Mandulo (m ³ /s)		Nhlolanja (m ³ /s)	
								u-90%	u-60%	u-90%	u-60%
i-U40B-03770 Mv_I_EWR1	C	17.36	7.08	3.164	18.2	4.847	27.9	0.030	0.037	0.067	0.093

iThebula 1.76: i-MRU uMVOTI A

i-REC (i-EWR)	i-nMAR (i-MCM)	i-pMAR (i-MCM)	Ukugeleza okuncane (i-MCM)	Ukugeleza okuncane (i-%le-nMAR)	Ingqikithi Yokugeleza kwe-EWR (i-MCM)	Ingqikithi (i-%le-nMAR)	Mandulo (m ³ /s)		Nhlolanja(m ³ /s)	
							u-90%	u-60%	u-90%	u-60%
i-U40A-03869										
B	52.1	26.6	10.06	19.3	13.75	26.4	0.054	0.083	0.179	0.727

iThebula 1.77: i-RU Mv1

i-REC (i-EWR)	i-nMAR (i-MCM)	i-pMAR (i-MCM)	Ukugeleza okuncane (i-MCM)	Ukugeleza okuncane (i-%le-nMAR)	Ingqikithi Yokugeleza kwe-EWR (i-MCM)	Ingqikithi (i-%le-nMAR)	Mandulo(m ³ /s)		Nhlolanja(m ³ /s)	
							u-90%	u-60%	u-90%	u-60%
i-U40B-03708										
C	8.2	2.3	0.54	6.6	1.24	15.2	0.003	0.003	0.014	0.018
i-U40B-03740										
C	4.7	1.2	0.27	5.8	0.68	14.5	0.003	0.003	0.005	0.007
i-U40B-03832										
C/D	22.4	6.1	1.74	7.8	2.62	11.7	0.004	0.008	0.037	0.095

iThebula 1.78: i-RU Mv2

i-REC (i-EWR)	i-nMAR (i-MCM)	i-pMAR (i-MCM)	Ukugeleza okuncane (i-MCM)	Ukugeleza okuncane (i-%le- nMAR)	Ingqikithi Yokugeleza kwe-EWR (i-MCM)	Ingqikithi (i-%le- nMAR)	Mandulo		Nhlolanja	
							u-90%	u-60%	u-90%	u-60%
i-U40C-03982										
B	32.0	15.7	5.02	15.7	7.59	23.7	0.029	0.068	0.079	0.147

iThebula 1.79: i-MRU uMvoti B (i-U40B-03896, U40D-03867, 03957, U40E-03967, 03985)

i-REC (i-EWR)	i-nMAR (i-MCM)	i-pMAR (i-MCM)	Ukugeleza okuncane (i-MCM)	Ukugeleza okuncane (i-%le- nMAR)	Ingqikithi Yokugeleza kwe-EWR (i-MCM)	Ingqikithi (i-%le- nMAR)	Mandulo		Nhlolanja	
							u-90%	u-60%	u-90%	u-60%
i-U40B-03896										
C	70.93	34.75	n/a	n/a	17.86	25	0.081	0.031	0.013	0.007
i-U40D-03867										
B	96.60	41.79	n/a	n/a	24.36	25	0.110	0.042	0.019	0.010
i-U40D-03957										
B	146.04	72.67	n/a	n/a	36.53	25	0.169	0.061	0.029	0.015
i-U40E-03967										
B/C	161.62	87.66	n/a	n/a	40.25	24.9	0.189	0.064	0.034	0.017
i-U40E-03985										
B	199.90	119.39	n/a	n/a	49.53	24.8	0.230	0.072	0.043	0.020

Zonke izindawo zicatshangelwe nge-Mv_I_EWR2 (IsimoSemvelo C). Qaphela ukuthi kunokuhlanganisa lezi zindawo zomfula ne-Mv_I_EWR2, zihlukanisiwe njengoba zitholakala esizibeni sedamu elisikiselwe futhi ngaphansi kweSigaba 42 azikwazi ukuhlanganiswa.

uMVOTI (U4): i-IUA U4-2 (IMINGENELA YOMFULA UMVOTI)**i-IUA U4-2 (IMINGENELA KUPHELA):
UKUFINYELELA OKUPHAKATHI KOMVOTI****iThebula 1.80: IUA U4-2**

i-RU	i-SQ	Umfula	i-PES	i-REC	i-TEC
RU MV3	i-U40D-03908	uMtize	B	B	B
RU MV 4	i-U40E-04079	iFaye	B	B	B
	i-U40E-04082	iSikoto	B	B	B
	i-U40E-04137	iSikoto	B	B	B
RU Mv 5	i-U40F-03690	i-Potspruit	C	C	C
	i-U40F-03694	iHlimbitwa	C	C	C
	i-U40F-03730	iCubhu	C	C	C
	i-U40F-03769	iHlimbitwa	C	C	C
	i-U40F-03790	iNseleni	B/C	B/C	B/C
	i-U40F-03806	iHlimbitwa	B	B	B
RU Mv 6	i-U40G-03843	iHlimbitwa	B	B	B

iThebula 1. 81: i-RU Mv3 (i-U40D-03908)

i-REC (i-EWR)	i-nMAR (i-MCM)	i-pMAR (i-MCM)	Ukugeleza okuncane (i-MCM)	Ukugeleza okuncane (i-%le- nMAR)	Ingqikithi Yokugeleza kwe-EWR (i-MCM)	Ingqikithi (i-%le- nMAR)	Mandulo(m ³ /s)		Nhlolanja(m ³ /s)	
							u-90%	u-60%	u-90%	u-60%
i-U40D-03908										
B	7.6	7.3	1.57	20.5	2.46	32.2	0.012	0.021	0.017	0.040

iThebula 1.82: i-RU Mv4

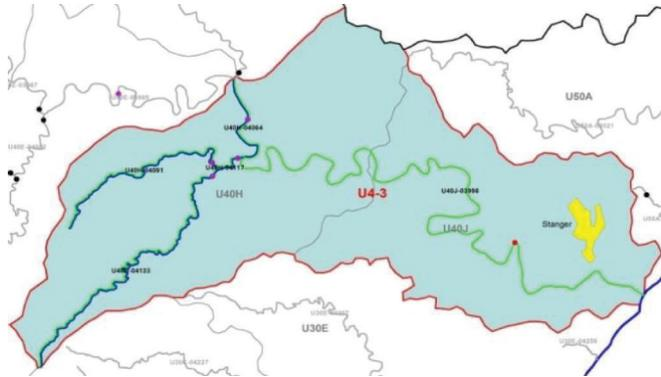
i-REC (i-EWR)	i-nMAR (i-MCM)	i-pMAR (i-MCM)	Ukugeleza okuncane (i-MCM)	Ukugeleza okuncane (i-%le- nMAR)	Ingqikithi Yokugeleza kwe-EWR (i-MCM)	Ingqikithi (i-%le- nMAR)	Mandulo(m ³ /s)		Nhlolanja(m ³ /s)	
							u-90%	u-60%	u-90%	u-60%
i-U40E-04079										
B	13.4	10.7	2.25	16.9	3.81	28.5	0.014	0.020	0.039	0.077
i-U40E-04082										
B	32.2	25.9	5.84	18.2	9.57	29.8	0.019	0.041	0.093	0.218
i-U40E-04137										
B	15.4	12.4	2.89	18.8	4.66	30.3	0.008	0.017	0.042	0.098

iThebula 1.83: i-RU Mv5

i-REC (i-EWR)	i-nMAR (i-MCM)	i-pMAR (i-MCM)	Ukugeleza okuncane (i-MCM)	Ukugeleza okuncane (i-%le- nMAR)	Ingqikithi Yokugeleza kwe-EWR (i-MCM)	Ingqikithi (i-%le- nMAR)	Mandulo(m ³ /s)		Nhlolanja(m ³ /s)	
							u-90%	u-60%	u-90%	u-60%
i-U40F-03690										
C	4.7	1.5	0.85	18.3	1.04	22.3	0.004	0.008	0.008	0.020
i-U40F-03694										
C	5.1	1.7	0.75	14.5	0.99	19.2	0.006	0.008	0.012	0.021
i-U40F-03730										
C	4.9	1.6	0.70	14.3	0.95	19.5	0.004	0.008	0.007	0.018
i-U40F-03769										
C	11.0	3.9	1.82	16.6	2.41	21.9	0.015	0.023	0.02	0.057
i-U40F-03790										
B/C	1.3	0.7	0.21	16.8	0.33	25.7	0.001	0.001	0.002	0.004
i-U40F-03806										
B	17.9	6.6	3.71	20.7	4.44	24.8	0.023	0.039	0.052	0.135

iThebula 1.84: i-RU Mv6 (i-U40G-03843)

i-REC (i-EWR)	i-nMAR (i-MCM)	i-pMAR (i-MCM)	Ukugeleza okuncane (i-MCM)	Ukugeleza okuncane (i-%le- nMAR)	Ingqikithi Yokugeleza kwe-EWR (i-MCM)	Ingqikithi (i-%le- nMAR)	Mandulo(m ³ /s)		Nhlolanja(m ³ /s)	
							u-90%	u-60%	u-90%	u-60%
i-U40G-03843										
B	64.6	51.3	13.3	20.6	20.34	31.5	0.118	0.196	0.214	0.414

uMVOTI (U4): i-IUA U4-3**i-IUA U4-3 – UKUFINYELELA OKUNGEZANSI KOMVOTI****iThebula 1.85: i-IUA U4-3**

i-RU	i-SQ	Umfula	i-PES	i-REC	i-TEC
i-MRU uMvoti C	i-U40H-04064 Mv_I_EWR2	uMvoti	C	C	C
i-MRU uMvoti C i-MRU uMvoti D	i-U40J-03998	uMvoti	uMvoti_I_EWR2		
i-RU MV 7	i-U40H-04091	iPambela	B/C	B	B
	i-U40H-04117	iNsuze	B/C	B	B
	i-U40H-04133	iNsuze	B/C	B	B

iThebula 1.86: MRU MVOTI C WITH MV_I_EWR2 (U40H-04064)

i-EWR	i-TEC	i-nMAR (i-MCM)	i-pMAR (i-MCM)	Ukugeleza kwe-EWR okuncane (i-MCM)	Ukugeleza kwe-EWR okuncane (i-%le-nMAR)	Ingqikithi Yokugeleza kwe-EWR (i-MCM)	Ingqikithi (i-%le-nMAR)	Mandulo(m ³ /s)		Nhlolanja (m ³ /s)	
								u-90%	u-60%	u-90%	u-60%
i-U40H-04064 Mv_I_EWR2	C	273.96	168.84	39.525	14.4	58.056	21.2	0.174	0.402	0.622	1.336
i-U40H-04064 Mv_I_EWR2	C (Sc 42)	273.96	156.1	63.3	24.1	156.1	57	0.724	0.869	1.169	1.189

iThebula 1.87: i-MRU uMVOTI C no-D (i-U40J-03998)

i-REC (i-EWR)	i-nMAR (i-MCM)	i-pMAR (i-MCM)	Ukugeleza okuncane (i-MCM)	Ukugeleza okuncane (i-%le-nMAR)	Ingqikithi Yokugeleza kwe-EWR (i-MCM)	Ingqikithi (i-%le-nMAR)	Mandulo(m ³ /s)		Nhlolanja(m ³ /s)	
							u-90%	u-60%	u-90%	u-60%
i-U40H-04091										
B	13.2	13.2	2.05	15.6	3.43	26	0.012	0.021	0.017	0.04
i-U40H-04117										
B	29.8	29.8	5.0	16.9	8.22	27.6	0.014	0.020	0.039	0.077
i-U40H-04133										
B	15.7	15.7	2.66	17	4.34	27.6	0.019	0.041	0.093	0.218

uMLAZI (U6)

i-IUA U6-1 uMLAZI ONGENHLA



iThebula 1.88: i-IUA U6-1

i-RU	i-SQ	Umfula	i-PES	i-REC	i-TEC
i-RU U6.1	i-U60A-04533	uMlazi	C	C	C
	i-U60B-04614	Mkuzane	C/D	C/D	C/D
	i-U60C-04555	uMlazi	C/D	C/D	C/D
i-RU U6.2	i-U60C-04556	i-Sterkspruit	D	D	D
i-RU U6.3	i-U60C-04613	iWekeweke	C	C	C

iThebula 1.89: i-RU U6.1 (i-U60A-04533, 04614, 04555)

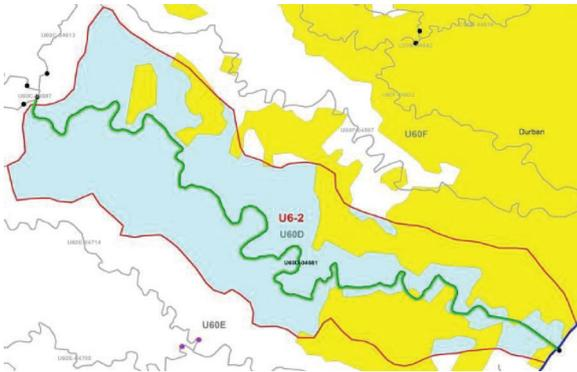
i-REC (i-EWR)	i-nMAR (i-MCM)	i-pMAR (i-MCM)	Ukugeleza okuncane (i-MCM)	Ukugeleza okuncane (i-%le-nMAR)	Ingqikithi Yokugeleza kwe-EWR (i-MCM)	Ingqikithi (i-%le-nMAR)	Mandulo(m ³ /s)		Nhlolanja(m ³ /s)	
							u-90%	u-60%	u-90%	u-60%
i-U60A-04533										
C	33.2	19.4	5.44	16.4	7.95	23.9	0.015	0.023	0.033	0.191
i-U60B-04614										
C/D	8.5	3.1	1.54	18.1	1.86	21.9	0.012	0.019	0.02	0.039
i-U60C-04555										
C/D	76.1	38.8	12.29	16.2	17.32	22.8	0.019	0.019	0.02	0.303

iThebula 1.90: i-RU U6.2 (i-U60C-04556)

i-REC (i-EWR)	i-nMAR (i-MCM)	i-pMAR (i-MCM)	Ukugeleza okuncane (i-MCM)	Ukugeleza okuncane (i-%le-nMAR)	Ingqikithi Yokugeleza kwe-EWR (i-MCM)	Ingqikithi (i-%le-nMAR)	Mandulo(m ³ /s)		Nhlolanja(m ³ /s)	
							u-90%	u-60%	u-90%	u-60%
i-U60C-04556										
D	9.3	8.7	1.50	16.1	2.25	24.2	0.005	0.015	0.007	0.023

iThebula 1.91: i-RU U6.3 (i-U60C-04613)

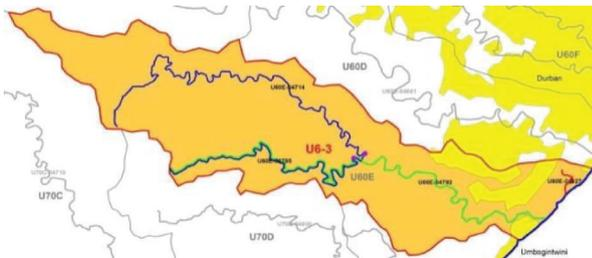
i-REC (i-EWR)	i-nMAR (i-MCM)	i-pMAR (i-MCM)	Ukugeleza okuncane (i-MCM)	Ukugeleza okuncane (i-%le-nMAR)	Ingqikithi Yokugeleza kwe-EWR (i-MCM)	Ingqikithi (i-%le-nMAR)	Mandulo(m ³ /s)		Nhlolanja(m ³ /s)	
							u-90%	u-60%	u-90%	u-60%
i-U60C-04613										
C	1.8	1.1	0.2	11.1	0.38	21.1	0.002	0.002	0.002	0.003

i-IUA U6-2**i-IUA U6-2 LOWER uMLAZI****iThebula 1.92: i-IUA U6**

i-RU	i-SQ	Umfula	i-PES	i-REC	i-TEC
i-RU U6.4	i-U60D-04661	uMlazi	C/D	C/D	C/D

iThebula 1.93: i-RU U6.4 (i-U60D-04661)

i-REC (i-EWR)	i-nMAR (i-MCM)	i-pMAR (i-MCM)	Ukugeleza okuncane (i-MCM)	Ukugeleza okuncane (i-%le-nMAR)	Ingqikithi Yokugeleza kwe-EWR (i-MCM)	Ingqikithi (i-%le-nMAR)	Mandulo(m ³ /s)		Nhlolanja(m ³ /s)	
							u-90%	u-60%	u-90%	u-60%
i-U60D-04661										
C/D	101.6	65.2	17.19	16.9	25.13	24.7	0.097	0.293	0.137	0.461

i-IUA U6-3**i-IUA U6-3 iMBOKODWENI****iThebula 1.94: i-IUA U6-3**

i-RU	i-SQ	Umfula	i-PES	i-REC	i-TEC
i-RU U6.5	i-U60E-04714	iMbokodweni	B	B	B
	i-U60E-04795	iBivane	B/C	B	B
i-RU U6.6	i-U60E-04792	iMbokodweni	C	C	C

iThebula 1.95: i-U60E-04714/U60E-04795

i-REC (i-EWR)	i-nMAR (i-MCM)	i-pMAR (i-MCM)	Ukugeleza okuncane (i-MCM)	Ukugeleza okuncane (i-%le-nMAR)	Ingqikithi Yokugeleza kwe-EWR (i-MCM)	Ingqikithi (i-%le-nMAR)	Mandulo(m ³ /s)		Nhlolanja(m ³ /s)	
							u-90%	u-60%	u-90%	u-60%
i-U60E-04714										

B	16.8	15.7	2.97	17.6	4.81	28.6	0.02	0.046	0.041	0.082
i-U60E-04795										
B	6.6	6.1	1.17	17.8	1.89	28.8	0.009	0.017	0.014	0.038

iThebula 1.96: Ukucaciswa Kwemvelo kwe-RU U6.6 (i-U60E-04792)

i-REC (i-EWR)	i-nMAR (i-MCM)	i-pMAR (i-MCM)	Ukugeleza okuncane (i-MCM)	Ukugeleza okuncane (i-%le-nMAR)	Ingqikithi Yokugeleza kwe-EWR (i-MCM)	Ingqikithi (i-%le-nMAR)	Mandulo(m ³ /s)		Nhlolanja(m ³ /s)	
							u-90%	u-60%	u-90%	u-60%
i-U60E-04792										
C	26.1	24.3	4.4	16.8	7.04	26.9	0.015	0.059	0.028	0.102

iLOVU (U7): i-IUA U7-1

i-IUA U7-1 UMFULA ILOVU



iThebula 1.97: i-IUA U7-1

i-RU	i-SQ	Umfula	i-PES	i-REC	i-TEC
i-MRU iLovu A	i-U70A-04609	iLovu	B/C	B/C	B/C
	i-U70A-04685	iLovu	C	C	C
i-RU L1	i-U70A-04599	i-Serpentine	C	C	C
	i-U70A-04618		C	C	C
i-MRU iLovu B	i-U70B-04655	iLovu	C/D	C/D	C/D
	i-RU L2	i-U70C-04710	uMgwahumbe	C	C
i-U70C-04724			C	C	C
i-U70C-04732			C	C	C
i-MRU iLovu D	i-U70C-04859	iLovu	B/C	B/C	B/C
	Lo_R_EWR1				
i-RU L3	i-U70D-04800	iNungwane	B/C	B/C	B/C

iThebula 1.98: i-MRU iLOVU A (i-U70A-04609, 04685)

i-REC (i-EWR)	i-nMAR (i-MCM)	i-pMAR (i-MCM)	Ukugeleza okuncane (i-MCM)	Ukugeleza okuncane (i-%le-nMAR)	Ingqikithi Yokugeleza kwe-EWR (i-MCM)	Ingqikithi (i-%le-nMAR)	Mandulo(m ³ /s)		Nhlolanja(m ³ /s)	
							u-90%	u-60%	u-90%	u-60%
i-U70A-04609										
B/C	17.81	10.51	n/a	n/a	6.36	36	0.027	0.009	0.005	0.002
i-U70A-04685										
C	1.66	1.01	n/a	n/a	0.59	36	0.003	0.001	0.000	0.000

iThebula 1.99: i-RU L1 (i-U70A-04599, 04618)

i-REC (i-EWR)	i-nMAR (i-MCM)	i-pMAR (i-MCM)	Ukugeleza okuncane (i-MCM)	Ukugeleza okuncane (i-%le-nMAR)	Ingqikithi Yokugeleza kwe-EWR (i-MCM)	Ingqikithi (i-%le-nMAR)	Mandulo(m ³ /s)		Nhlolanja(m ³ /s)	
							u-90%	u-60%	u-90%	u-60%
i-U70A-04599										
C	10.4	6.0	1.68	16.1	2.57	24.6	0.012	0.023	0.024	0.048
i-U70A-04618										
C	3.5	2.2	0.59	17.1	0.89	25.8	0.002	0.009	0.009	0.014

iThebula 1.100: i-MRU iLOVU B (i-U70B-04655)

i-REC (i-EWR)	i-nMAR (i-MCM)	i-pMAR (i-MCM)	Ukugeleza okuncane (i-MCM)	Ukugeleza okuncane (i-%le- nMAR)	Ingqikithi Yokugeleza kwe-EWR (i-MCM)	Ingqikithi (i-%le- nMAR)	Mandulo(m ³ /s)		Nhlolanja(m ³ /s)	
							u-90%	u-60%	u-90%	u-60%
i-U70B-04655										
C/D	61.24	37.21	n/a	n/a	21.11	34.5	0.094	0.028	0.021	0.009

iThebula 1.101: L2 (U70C-04710, 04724, 04732)

i-REC (i-EWR)	i-nMAR (i-MCM)	i-pMAR (i-MCM)	Ukugeleza okuncane (i-MCM)	Ukugeleza okuncane (i-%le- nMAR)	Ingqikithi Yokugeleza kwe-EWR (i-MCM)	Ingqikithi (i-%le- nMAR)	Mandulo(m ³ /s)		Nhlolanja(m ³ /s)	
							u-90%	u-60%	u-90%	u-60%
i-U70C-04710										
C	22.2	20.2	5.28	23.8	7.35	33.1	0.04	0.106	0.06	0.115
i-U70C-04724										
C	0.1	0.1	Sincane kakhulu isiziba ukusebenzisa Amakhompuyutha.							
i-U70C-04732										
C	0.0	0.0	Sincane kakhulu isiziba ukusebenzisa Amakhompuyutha.							

iThebula 1.102: i-U70C-EWR 2

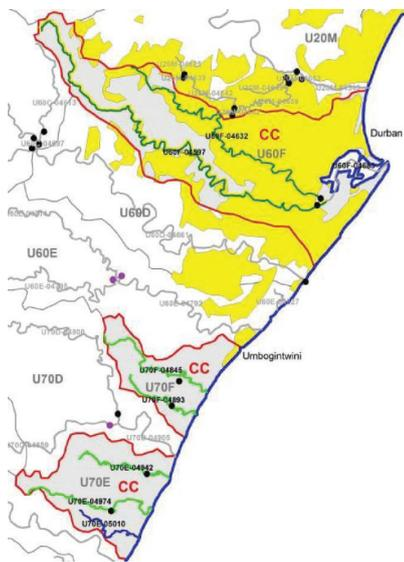
i-EWR	i-TEC	i-nMAR (i-MCM)	i-pMAR (i-MCM)	Ukugeleza kwe-EWR okuncane (i-MCM)	Ukugeleza kwe-EWR okuncane (i-%le- nMAR)	Ingqikithi Yokugeleza kwe-EWR (i-MCM)	Ingqikithi (i-%le- nMAR)	Mandulo(m ³ /s)		Nhlolanja (m ³ /s)	
								u-90%	u-60%	u-90%	u-60%
i-U70C- 04859 Lo_R_EWR2	B/C	87.76	73.42	20.044	22.8	33.231	37.9	0.142	0.189	0.359	0.533

iThebula 1.103: i-RU L3 (i-U70D-04800)

i-REC (i-EWR)	i-nMAR (i-MCM)	i-pMAR (i-MCM)	Ukugeleza okuncane (i-MCM)	Ukugeleza okuncane (i-%le- nMAR)	Ingqikithi Yokugeleza kwe-EWR (i-MCM)	Ingqikithi (i-%le- nMAR)	Mandulo(m ³ /s)		Nhlolanja(m ³ /s)	
							u-90%	u-60%	u-90%	u-60%
i-U70D-04800										
B/C	15.2	9.3	3.28	21.6	4.34	28.6	0.021	0.048	0.027	0.07

IQOQO ELIPHAKATHI (CENTRAL CLUSTER (CC))

i-IUA CC (IQOQO ELISOGWINI)



iThebula 1. 104: i-IUA CC

i-RU	i-SQ	Umfula	i-PES	i-REC	i-TEC
i-RU CC	i-U60F-04597	uMhlatuzana	D/E	D	D/E
	i-U60F-04632	Umbilo	D	D	D
i-RU CC 1	i-U70E-04942	Umsimbazi	C	C	C
	i-U70E-04974	uMgababa	C	C	C
i-RU CC 2	i-U70F-04845	aManzimtoti	C	C	C
	i-U70F-04893	Umfula Omncane aManzimtoti	C	C	C

iThebula 1.105: i-RU U6 CC (i-U60F-04597, 04632)

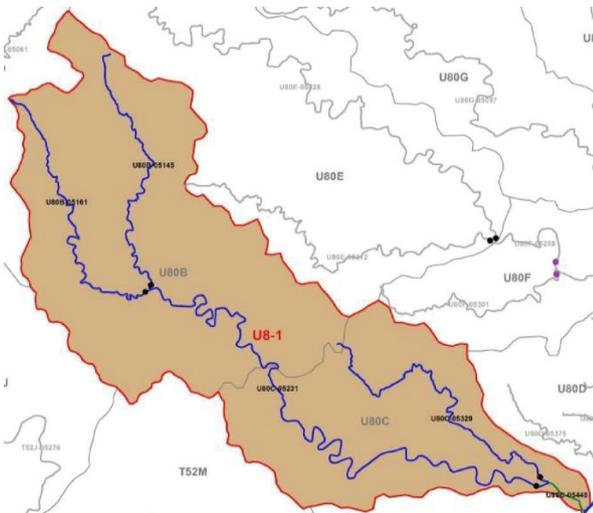
i-REC (i-EWR)	i-nMAR (i-MCM)	i-pMAR (i-MCM)	Ukugeleza okuncane kwe-EWR (i-MCM)	Ukugeleza okuncane kwe-EWR (i-%le-nMAR)	Ingqikithi Yokugeleza kwe-EWR (i-MCM)	Ingqikithi (i-%le-nMAR)	Mandulo(m ³ /s)		Nhlolanja(m ³ /s)	
							u-90%	u-60%	u-90%	u-60%
i-U60F-04597										
D/E	Izinkinga zezinga lamanzi kuphela									
i-U70F-04632										
D	12.7	19.4	1.82	14.4	2.9	22.9	0.006	0.014	0.007	0.03

iThebula 1.106: i-RU U7 CC.1 (i-U70E-04942, 04974)

i-REC (i-EWR)	i-nMAR (i-MCM)	i-pMAR (i-MCM)	Ukugeleza okuncane kwe-EWR (i-MCM)	Ukugeleza okuncane kwe-EWR (i-%le-nMAR)	Ingqikithi Yokugeleza kwe-EWR (i-MCM)	Ingqikithi (i-%le-nMAR)	Mandulo(m ³ /s)		Nhlolanja(m ³ /s)	
							u-90%	u-60%	u-90%	u-60%
i-U70E-04942										
C	7.9	7.7	1.38	17.5	2.10	26.7	0.009	0.018	0.016	0.033
i-U70E-04974										
C	5.0	4.9	1.03	20.7	1.49	29.9	0.004	0.015	0.011	0.025

iThebula 1.107: i-RU U7 CC.2 (i-U70F-04845, 04893)

i-REC (i-EWR)	i-nMAR (i-MCM)	i-pMAR (i-MCM)	Ukugeleza okuncane kwe-EWR (i-MCM)	Ukugeleza okuncane kwe-EWR (i-%le- nMAR)	Ingqikithi Yokugeleza kwe-EWR (i-MCM)	Ingqikithi (i-%le- nMAR)	Mandulo(m ³ /s)		Nhlolanja(m ³ /s)	
							u-90%	u-60%	u-90%	u-60%
i-U70F-04845										
C	4.7	4.6	0.69	14.5	1.2	25.3	0.003	0.01	0.006	0.018
i-U70F-04893										
C	1.4	2.4	0.16	11.3	0.29	20.5	0.001	0.001	0.001	0.003

i-IUA U8-1**i-IUA 8-1 uMZUMBE****iThebula 1.108: i-IUA 8-1**

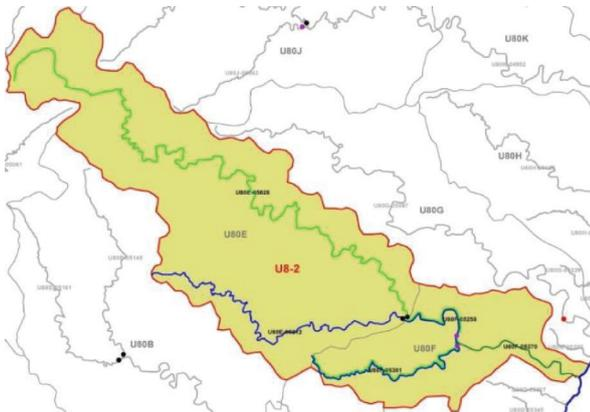
i-RU	i-SQ	Umfula	i-PES	i-REC	i-TEC
i-RU U8 1	i-U80B-05145	iMzumbe	B	B	B
	i-U80B-05161	uMhlabatshane	B	B	B
	i-U80C-05231	uMzumbe	B	B	B
	i-U80C-05329	Kwa-Malukaka	B	B	B

iThebula 1.109: i-RU 8.1 (i-U80B-05145, 05161, U80C-05231, 05329)

i-REC (i-EWR)	i-nMAR (i-MCM)	i-pMAR (i-MCM)	Ukugeleza okuncane kwe-EWR (i-MCM)	Ukugeleza okuncane kwe-EWR (i-%le- nMAR)	Ingqikithi Yokugeleza kwe-EWR (i-MCM)	Ingqikithi (i-%le- nMAR)	Mandulo(m ³ /s)		Nhlolanja(m ³ /s)	
							u-90%	u-60%	u-90%	u-60%
i-U80B-05145										
B	7.9	6.4	1.86	23.6	2.74	34.9	0.013	0.022	0.024	0.059
i-U80B-05161										
B	8.8	8.1	2.12	24.1	3.11	35.4	0.02	0.031	0.021	0.054
i-U80C-05231										
B	47.9	44.7	10.70	22.4	16.59	34.7	0.071	0.21	0.159	0.329
i-U80C-05329										
B	9.4	9.1	2.19	23.3	3.33	35.4	0.014	0.02	0.021	0.051

i-U8-2

i-IUA 8-2 uMTWALUME



iThebula 1.110: i-IUA 8-2

i-RU	i-SQ	Umfula	i-PES	i-REC	i-TEC	i-PR
i-RU U8 2	i-U80E-05028	uMtwalume	C	B	C	2
i-RU U8 3	i-U80E-05212	iQuha	B	B	B	2
	i-U80F-05258	uMtwalume	B/C	B	B	
	i-U80F-05301	uMngeni	B/C	B	B	

iThebula 1.111: i-U80E

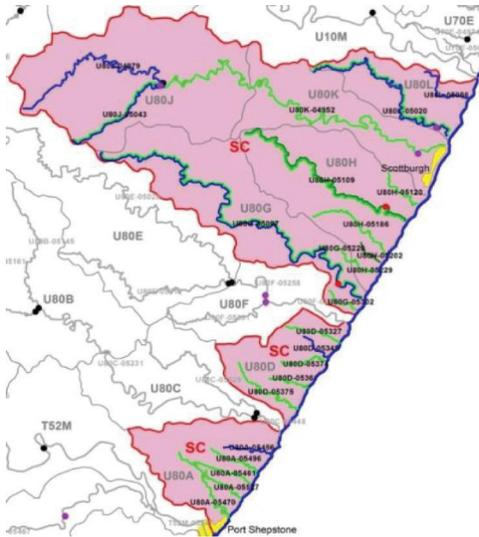
i-REC (i-EWR)	i-nMAR (i-MCM)	i-pMAR (i-MCM)	Ukugeleza okuncane kwe-EWR (i-MCM)	Ukugeleza okuncane kwe-EWR (i-%le-nMAR)	Ingqikithi Yokugeleza kwe-EWR (i-MCM)	Ingqikithi (i-%le-nMAR)	Mandulo(m ³ /s)		Nhlolanja(m ³ /s)	
							u-90%	u-60%	u-90%	u-60%
i-U80E-05028										
C	27.8	18.1	3.91	14.1	6.08	21.9	0.024	0.058	0.058	0.108

iThebula 1.112: U8.3 (U80E-05212, U80F-05258, 05301)

i-REC (i-EWR)	i-nMAR (i-MCM)	i-pMAR (i-MCM)	Ukugeleza okuncane kwe-EWR (i-MCM)	Ukugeleza okuncane kwe-EWR (i-%le-nMAR)	Ingqikithi Yokugeleza kwe-EWR (i-MCM)	Ingqikithi (i-%le-nMAR)	Mandulo(m ³ /s)		Nhlolanja(m ³ /s)	
							u-90%	u-60%	u-90%	u-60%
i-U80E-05212										
B	11.2	10.6	3.01	26.8	4.3	38.4	0.014	0.034	0.022	0.054
i-U80F-05258										
B*	42.6	32.2	5.88	13.8	10.27	24.1	0.082	0.165	0.132	0.182
i-U80F-05301										
B	7.2	7.1	1.30	18	2.11	29.1	0.011	0.017	0.012	0.029

i-IUA U8 SC

i-IUA i-SC ESENINGIZIMU YASOGWINI



iThebula 1.113: i-IUA U8

i-RU	i-SQ	Umfula	i-PES	i-REC	i-TEC	i-PR
i-RU SC 3	i-U80G-05097	iFafa	B/C	B	B	2
i-RU SC 4	i-U80H-05109	uMzinto	C/D	C	C	2
i-RU SC 5	i-U80J-04979	iMpambanyoni	B	B	B	2
	i-U80J-05043	iNdonyane	B/C	B	B/C	
i-RU SC 6	i-U80K-04952	iMpambanyoni	C	B	C	2
i-RU SC 7	i-U80L-05020	aMahlongwa	B/C	B	B/C	2

iThebula 1.114: RU SC 3

i-REC (i-EWR)	i-nMAR (i-MCM)	i-pMAR (i-MCM)	Ukugeleza okuncane kwe-EWR (i-MCM)	Ukugeleza okuncane kwe-EWR (i-%le-nMAR)	Ingqikithi Yokugeleza kwe-EWR (i-MCM)	Ingqikithi (i-%le-nMAR)	Mandulo(m ³ /s)		Nhlolanja(m ³ /s)	
							u-90%	u-60%	u-90%	u-60%
i-U80G-05097										
B	46.4	38.6	8.76	18.9	14.02	30.2	0.038	0.113	0.134	0.216

iThebula 1.115: i-RU SC 4

i-REC (i-EWR)	i-nMAR (i-MCM)	i-pMAR (i-MCM)	Ukugeleza okuncane kwe-EWR (i-MCM)	Ukugeleza okuncane kwe-EWR (i-%le-nMAR)	Ingqikithi Yokugeleza kwe-EWR (i-MCM)	Ingqikithi (i-%le-nMAR)	Mandulo(m ³ /s)		Nhlolanja(m ³ /s)	
							u-90%	u-60%	u-90%	u-60%
i-U80H-05109										
C/D	22.9	19.9	3.17	13.9	5.75	25.1	0.01	0.031	0.019	0.05

iThebula 1.116: i-RU SC 5 (i-U80J-0497, 05043)

i-REC (i-EWR)	i-nMAR (i-MCM)	i-pMAR (i-MCM)	Ukugeleza okuncane kwe-EWR (i-MCM)	Ukugeleza okuncane kwe-EWR (i-%le-nMAR)	Ingqikithi Yokugeleza kwe-EWR (i-MCM)	Ingqikithi (i-%le-nMAR)	Mandulo(m ³ /s)		Nhlolanja(m ³ /s)	
							u-90%	u-60%	u-90%	u-60%
i-U80J-0497										
B	12.6	10.2	3.09	24.5	4.55	36.1	0.015	0.034	0.023	0.057

i-U80J-05043										
B/C	6.5	5.7	1.29	19.7	2.04	31.3	0.012	0.017	0.011	0.022

iThebula 1.117: i-SC 6 (i-U80K-04952)

i-REC (i-EWR)	i-nMAR (i-MCM)	i-pMAR (i-MCM)	Ukugeleza okuncane kwe-EWR (i-MCM)	Ukugeleza okuncane kwe-EWR (i-%le-nMAR)	Ingqikithi Yokugeleza kwe-EWR (i-MCM)	Ingqikithi (i-%le-nMAR)	Mandulo(m ³ /s)		Nhlolanja(m ³ /s)	
							u-90%	u-60%	u-90%	u-60%
i-U80K-04952										
C	58.0	53.1	5.79	10	11.72	20.2	0.084	0.164	0.148	0.178

iThebula 1.118: i-RU SC 7 (i-U80L-05020)

i-REC (i-EWR)	i-nMAR (i-MCM)	i-pMAR (i-MCM)	Ukugeleza okuncane kwe-EWR (i-MCM)	Ukugeleza okuncane kwe-EWR (i-%le-nMAR)	Ingqikithi Yokugeleza kwe-EWR (i-MCM)	Ingqikithi (i-%le-nMAR)	Mandulo(m ³ /s)		Nhlolanja(m ³ /s)	
							u-90%	u-60%	u-90%	u-60%
i-U80L-05020										
B/C	10.5	10.1	2.55	24.3	3.73	35.6	0.014	0.04	0.019	0.058

2. INGXENYE YEZINGA LAMANZI ASEMHLABENI EZINGOSINI ZE-EWR

UMTAMVUNA (T4): ISIZIBA SOMFULA

iThebula 2.1: i-EWR Mt_R_EWR1: Ukucaciswa Kwemvelo kwezinga lamanzi kanye nama-TPC (i-PES ne-TEC: A/B)

Umfula: uMtamvuna		i-PES: Isigaba A/B
Ingosi yokuqapha: i-T4H001Q01		
Izilinganiso zezinga lamanzi	Ukucaciswa Kwemvelo	i-TPC
Usawoti wezinto ezingaphili ^(a)		
i-MgSO ₄	u-95 wamaphesenti eminingwane kumele ube u-≤ 16 mg/L.	u-95 wamaphesenti eminingwane kumele ube u-≤ 13 kuya ku-16 mg/L.
i-Na ₂ SO ₄	u-95 wamaphesenti eminingwane kumele ube u-≤ 20 mg/L.	u-95 wamaphesenti eminingwane kumele ube u-≤ 16 kuya ku-20 mg/L
i-MgCl ₂	u-95 wamaphesenti eminingwane kumele ube u-≤ 15 mg/L.	u-95 wamaphesenti eminingwane kumele ube u-≤ 12 kuya ku-15 mg/L
i-CaCl ₂	u-95 wamaphesenti eminingwane kumele ube u-≤ 21 mg/L.	u-95 wamaphesenti eminingwane kumele ube u-≤ 17 kuya ku-21 mg/L
i-NaCl	u-95 wamaphesenti eminingwane kumele ube u-≤ 45 mg/L.	u-95 wamaphesenti eminingwane kumele ube u-≤ 36 kuya ku-45 mg/L
i-CaSO ₄	u-95 wamaphesenti eminingwane kumele ube u-≤ 351 mg/L.	u-95 wamaphesenti eminingwane kumele ube u-≤ 280 kuya ku-351 mg/L
Izinguquko zangokwenyama		
Ukudluliswa Kukagesi	u-95 wamaphesenti eminingwane kumele ube ≤ 30 mS/m.	u-95 wamaphesenti eminingwane kumele ube u-≤24 kuya ku-30 mS/m.
i-pH	Amaphesenti angu-5 kumele abe u-5.9 kuya ku-6.5 futhi amaphesenti angu-95 kumele abe ngu-7.6 kuya ku-8.0.	Amaphesenti angu-5 kumele abe u-< 6.1 kanye no-> 6.3, futhi amaphesenti angu-95 kumele abe u-< 7.8 no-> 8.2
Izinga lokushisa ^(b)	Ukuchezuka okuncane ezingeni lokushisa lemvelo.	Akuqalwe ukuqapha okuyisisekelo kwalokhu kuguquka.

Umfula: uMtamvuna		i-PES: Isigaba A/B
Ingosi yokuqapha: i-T4H001Q01		
Izilinganiso zezinga lamanzi	Ukucaciswa Kwemvelo	i-TPC
Umoyampilo oncibikile ^(b)	Amaphesenti angu-5 eminingwane kumele abe $u \geq 7.5$ mg/L.	Amaphesenti angu-5 eminingwane kumele abe $u < 7.8$ kuya ku-7.5 mg/L. Akuqalwe ukuqapha okuyisisekelo kwalokhu kuguquka
Ukungcola ^(b)	Ushintsho olulinganisiwe ekusetshenzisweni kwesiziba komhlaba okuholela emiqingweni emikhulu ngokwemvelo yesikhashana yenzika kanye nokungcola.	Akuqalwe ukuqapha okuyisisekelo kwalokhu kuguquka
Izakhi		
Ingqikithi ye-Nitrogen yezinto ezingaphili (Total Inorganic Nitrogen (TIN-N))	Amaphesenti angu-50 eminingwane kumele abe $u \leq 0.7$ mg/L.	Amaphesenti angu-50 eminingwane kumele abe $u \leq 0.55$ kuya ku-0.7 mg/L.
i-PO ₄ -P	Amaphesenti angu-50 eminingwane kumele abe $u \leq 0.020$ mg/L.	Amaphesenti angu-50 eminingwane kumele abe $u \leq 0.016$ kuya ku-0.020 mg/L.
Izinguquko Zokuphendula		
i-Chl-a phytoplankton ^(b)	Amaphesenti angu-50 eminingwane kumele abe $u < 15$ µg/L.	Amaphesenti angu-50 eminingwane kumele abe $u < 12$ kuya ku-15 µg/L.
i-Chl-a periphyton ^(b)	Amaphesenti angu-50 eminingwane kumele abe $u \leq 21$ mg/m ² .	Amaphesenti angu-50 eminingwane kumele abe $u \leq 17$ kuya ku-21 mg/m ² .
Ubuthi ^(b)		
Ubuthi	$u < 95$ wamaphesenti eminingwane kumele ube ngaphakathi kwe-TWQR njengoba kubekiwe kwi-DWAF (1996c) noma kumkhawulo wesigaba A kwi-DWAF (2008b).	Kulindeleke umthelela uma amaphesenti eminingwane angu-95 eqa Ububanzi Bezinga Lamanzi Elihloliwe (Target Water Quality Range (TWQR)) njengoba kubekiwe kwi-DWAF (1996c) noma kwisilinganiselo esiphakeme somkhawulo wesigaba A njengoba kubekiwe kwi-DWAF (2008b).

(a) Kuzokhiqizwa ngokusebenzisa IThuluzi le-TEACHA (uma likhona) uma i-TPC Yokudluliselwa Kukagesi yeqiwe noma ukungcola kukasawoti okulindelekile.

(b) Ibingekho iminingwane yalokhu kuhlolwa. Konke Ukucaciswa Kwemvelo kanye nama-TPC kudinga ukuqinisekiswa ngokuqondene nesahlulelo sesazi.

UMZIMKULU (T4): ISIZIBA SOMFULA

Umthombo: Ukuhlolwa kwezinga lamanzi kwaqhutshwa njengengxenywe Yocwaningo Lwezinsizakalo Zamanzi Zesiziba Zomfula uMzimkhulu: Ucwaningo Lwezimfuneko Zemvelo Yasemfuleni (DWA, 2011c). Ukucaciswa Kwemvelo kanye nama-TPC kuthathelwa kwi-DWA (2011c).

iModeli: i-PAI model (i-DWAF, 2008b).

Abasebenzisi: IUkunisela; ukuguguleka.

Inkinga yezinga lamanzi: Izakhi, usawoti, ukungcola.

iThebula 2.2: i-MZEW2i: Ukucaciswa Kwemvelo kwezinga lamanzi kanye nama-TPC (i-PES ne-TEC: A)

Umfula: Umzimkulu		i-PES: Isigaba A
Ingosi yokuqapha: i-T5H004Q01		
Izilinganiso zezinga lamanzi	Ukucaciswa Kwemvelo	i-TPC
Izinguquko zangokwenyama		
Ukudluliswa Kukagesi	u-30 mS/m emaphesentini angu-95.	Amaphesenti angu-95 akufanele ege u-24 mS/m.
i-pH	i-pH engu-6.5 kuya ku-8.8: amaphesenti angu-5 nangu-95 kumele angaweli ngaphandle kwalobu bubanzi.	Amaphesenti angu-5 akufanele abe ngaphansi kuka-6.7 futhi amaphesenti angu-95 akumele abe ngaphezu kuka-8.6.
Ukungcola	Ukungcola kufanele kungavezi ngaphezu koshintsho oluncane ezimeni zemvelo (okungukuthi, kufanele kungeqi isigaba 1 sokulinganisa sezigaba ze-DWS ezizenzakalelayo).	Njengoba kungekho mininingwane etholakalayo, akuqaliswe ukuqapha okuyisisekelo kwalephalamitha ukusungula i-TPC.
Izakhi		
Ingqikithi ye-Nitrogen yezinto ezingaphili (Total Inorganic Nitrogen (TIN-N))	u-0.25 mg/L emaphesentini angu-50.	Inani lamaphesenti angu-50 akufanele leqe u-0.2 mg/L
i-PO ₄ -P	u-0.027 mg/L emaphesentini angu-50.	Amaphesenti angu-50 enani akufanele ege u-0.022 mg/L

Qaphela – Ngenxa yemininingwane enganele, Ukucaciswa Kwemvelo kanye nama-TPC kungeke kwanqunyelwa ubuthi kanye nezinguquko zokuphendula. Izinkathazo zokusetshenziswa kwemininingwane ye-DWS nohlelo lwe-TEACHA nazo ziholele Ekudluliselweni Kukagesi osetshenziswa njengesivumelwano sikasawoti wezinto ezingaphili. Usawoti alulindelekile ukuba inking kulesi siziba. Ayikho imininingwane yezinga lokushisa ekhona, yize imithelela emikhulu yokushisa iqashelwa manje esizibeni.

iThebula 2.3: i-MzEWR17i: Ukucaciswa Kwemvelo kwezinga lamanzi kanye nama-TPC (i-PES ne-TEC: A/B - B)

Umfula: Umzimkulu		i-PES: A/B – Isigaba B
Ingosi yokuqapha: T5H0124Q01		
Izilinganiso zezinga lamanzi	Ukucaciswa Kwemvelo	i-TPC
Izinguquko zangokwenyama		
Ukudluliswa Kukagesi	Ayikho imininingwane ekhona yalengxeny yomfula. Amanani kodwa kufanele angeqi esimeni esizenzakalelayo soshintsho oluncane kuya kolulinganiselwe emvelweni– okungukuthi u-55 mS/m kumaphesenti ang-95.	i-TPC ebalwe ngokuqondene namathebula amisiwe -- u-44 mS/m. Akuqalwe ukuqapha okuyisisekelo kwalokhu kuguquka
i-pH	Ayikho imininingwane ekhona yalengxeny yomfula. Amanani nokho kufanele angeqi onqenqemeni olumisiwe loshintsho oluncane kuya kolulinganisiwe kusuka kolwemvelo, okungukuthi, i-pH engu-5.9 kumaphesenti angu-5 kanye nengu-8.8 kumaphesenti angu-95.	i-TPC ebalwe ngokuqondene namathebula amisiwe -- u-6.25 kumaphesenti ang-5 kanye no-8.36 kumaphesenti angu-95. Akuqalwe ukuqapha okuyisisekelo kwalokhu kuguquka.
Ukungcola	Ayikho imininingwane eyisisekelo ekhona yalengxeny yomfula. Amanani nokho kufanele angeqi onqenqemeni olumisiwe loshintsho oluncane kuya kolulinganisiwe kusuka kolwemvelo (njengoba kuhlolwa kumathebula amisiwe).	Azikho izigaba zamanani ezikhona zale nguquko– i-TPC ayilona usizo ukuthi ingahlolwa. Akuqalwe ukuqapha okuyisisekelo kwalokhu kuguquka.
Izakhi		
Ingqikithi ye-Nitrogen yezinto ezingaphili (Total	Ayikho imininingwane eyisisekelo ekhona yalengxeny yomfula. Amanani nokho kufanele angeqi onqenqemeni olumisiwe loshintsho oluncane kuya kolulinganisiwe kusuka	i-TPC ebalwe ngokuqondene namathebula amisiwe – u-0.56 mg/L. Akuqalwe ukuqapha okuyisisekelo kwalokhu kuguquka.

Umfula: Umzimkulu		i-PES: A/B – Isigaba B
Ingosi yokuqapha: T5H0124Q01		
Izilinganiso zezinga lamanzi	Ukucaciswa Kwemvelo	i-TPC
Inorganic Nitrogen (TIN-N))	kolwemvelo – okungukuthi, u-0.7 mg/L kumaphesenti angu-50.	
i-PO ₄ -P	Ayikho imininingwane eyisisekelo ekhona yalengxenywe yomfula. Amanani nokho kufanele angeqi onqenqemeni olumisiwe loshintsho oluncane kuya kolulinganisiwe kusuka kolwemvelo – okungukuthi u-0.015 mg/L kumaphesenti angu-50.	i-TPC ebalwe ngokuqondene namathebula amisiwe – u-0.012 mg/L. Akuqalwe ukuqapha okuyisisekelo kwalokhu kuguquka.

Qaphela – Ngenxa yokungabi bikho kwemininingwane yalengxenywe yomfula, izimo eziyisisekelo kule ngosi azikwazanga ukuhlolwa futhi ngalokho Ukucaciswa Kwemvelo kanye nama-TPC akuzange kukwazi ukunqunywa. Amanani abalwe ngokuqondene nethebula lokubala okumisiwe ngokwangakho konke ukubala kwe-PES kule ngosi.

iThebula 2.4: i-MRU MzC (uMzEWR6i): Ukucaciswa Kwemvelo kwezinga lamanzi kanye nama-TPC (i-PES ne-TEC: A/B)

Umfula: Umzimkulu		i-PES: Isigaba A/B
Ingosi yokuqapha: ayikho		
Izilinganiso zezinga lamanzi	Ukucaciswa Kwemvelo	i-TPC
Izinguquko zangokwenyama		
Ukudluliswa Kukagesi	Ayikho imininingwane ekhona yalengxenywe yomfula. Amanani kodwa kufanele angeqi esimeni esizenzakalelayo soshintsho oluncane kuya kolulinganiselwe emvelweni– okungukuthi u-55 mS/m kumaphesenti ang-95.	i-TPC ebalwe ngokuqondene namathebula amisiwe — u-44 mS/m. Akuqalwe ukuqapha okuyisisekelo kwalokhu kuguquka
i-pH	Ayikho imininingwane ekhona yalengxenywe yomfula. Amanani nokho kufanele angeqi onqenqemeni olumisiwe loshintsho oluncane kuya kolulinganisiwe kusuka kolwemvelo, okungukuthi, i-pH engu-5.9 kumaphesenti angu-5 kanye nengu-8.8 kumaphesenti angu-95.	i-TPC ebalwe ngokuqondene namathebula amisiwe — u-6.25 kumaphesenti ang-5 kanye no-8.36 kumaphesenti angu-95. Akuqalwe ukuqapha okuyisisekelo kwalokhu kuguquka.
Ukungcola	Ayikho imininingwane eyisisekelo ekhona yalengxenywe yomfula. Amanani nokho kufanele angeqi onqenqemeni olumisiwe loshintsho oluncane kuya kolulinganisiwe kusuka kolwemvelo (njengoba kuhlolwa kumathebula amisiwe).	Azikho izigaba zamanani ezikhona zale nguquko– i-TPC ayilona usizo ukuthi ingahlolwa. Akuqalwe ukuqapha okuyisisekelo kwalokhu kuguquka.
Izakhi		
Inqikithi ye-Nitrogen yezinto ezingaphili (Total Inorganic Nitrogen (TIN-N))	Ayikho imininingwane eyisisekelo ekhona yalengxenywe yomfula. Amanani nokho kufanele angeqi onqenqemeni olumisiwe loshintsho oluncane kuya kolulinganisiwe kusuka kolwemvelo – okungukuthi, u-0.7 mg/L kumaphesenti angu-50.	i-TPC ebalwe ngokuqondene namathebula amisiwe – u-0.56 mg/L. Akuqalwe ukuqapha okuyisisekelo kwalokhu kuguquka.
i-PO ₄ -P	Ayikho imininingwane eyisisekelo ekhona yalengxenywe yomfula. Amanani nokho kufanele angeqi onqenqemeni olumisiwe loshintsho oluncane kuya kolulinganisiwe kusuka kolwemvelo – okungukuthi u-0.015 mg/L kumaphesenti angu-50.	i-TPC ebalwe ngokuqondene namathebula amisiwe – u-0.012 mg/L. Akuqalwe ukuqapha okuyisisekelo kwalokhu kuguquka.

Qaphela – Ngenxa yokungabi bikho kwemininingwane yalengxenywe yomfula, izimo eziyisisekelo kule ngosi azikwazanga ukuhlolwa futhi ngalokho Ukucaciswa Kwemvelo kanye nama-TPC akuzange kukwazi ukunqunywa. Amanani abalwe ngokuqondene nethebula lokubala okumisiwe ngokwangakho konke ukubala kwe-PES kule ngosi.

uMKHOMAZI (U1): ISIZIBA SOMFULA

Umthombo: Ukuhlolwa kwezinga lamanzi kwaqhutshwa njengengxenye Yocwaningo Yenqolobane Ephakeme ye-WMA ka-2012 kuya ku-2015 yoMvoti kuya ku-Umzimkhulu (i-DWS, 2014B). Imininingwane yomthombo ihlanganisa umnqimba we-GE wolwazi lokusetshenziswa komhlaba, oluvela Emanzini ase-Umgeni. **Uhlobo:** uhlobo i-PAI (i-DWAF, 2008b). **Abasebenzisi:** Enye yezolimo; ukuguguleka okukhulu. **Inkinga yezinga lamanzi:** Ukungcola.

iThebula 2.5: i-MRU uMkhomazi B.2: Ukucaciswa Kwemvelo kwezinga lamanzi kanye nama-TPC (i-PES ne-TEC: A/B)

Umfula: uMkhomazi		i-PES: Isigaba A/B
Ingosi yokuqapha: i-RMK002 noma i-U1H005Q01		
Izilinganiso zezinga lamanzi	Ukucaciswa Kwemvelo	i-TPC
Usawoti wezinto ezingaphili ^(a)		
i-MgSO ₄	u-95 wamaphesenti eminingwane kumele ube u-≤ 16 mg/L.	u-95 wamaphesenti eminingwane kumele ube u-≤ 13 kuya ku-16 mg/L.
i-Na ₂ SO ₄	u-95 wamaphesenti eminingwane kumele ube u-≤ 20 mg/L.	u-95 wamaphesenti eminingwane kumele ube u-≤ 16 kuya ku-20 mg/L.
i-MgCl ₂	u-95 wamaphesenti eminingwane kumele ube u-≤ 15 mg/L.	u-95 wamaphesenti eminingwane kumele ube u-≤ 12 kuya ku-15 mg/L.
i-CaCl ₂	u-95 wamaphesenti eminingwane kumele ube u-≤ 21 mg/L.	u-95 wamaphesenti eminingwane kumele ube u-≤ 17 kuya ku-21 mg/L.
i-NaCl	u-95 wamaphesenti eminingwane kumele ube u-≤ 45 mg/L.	u-95 wamaphesenti eminingwane kumele ube u-≤ 36 kuya ku-45 mg/L.
i-CaSO ₄	u-95 wamaphesenti eminingwane kumele ube u-≤ 351 mg/L.	u-95 wamaphesenti eminingwane kumele ube u-≤ 280 kuya ku-351 mg/L.
Izinguquko zangokwenyama		
Ukudluliswa Kukagesi	u-95 wamaphesenti eminingwane kumele ube ≤ 30 mS/m.	u-95 wamaphesenti eminingwane kumele ube u-≤24 kuya ku-30 mS/m.
i-pH	Amaphesenti angu-5 kumele abe u-5.9 kuya ku-6.5 futhi amaphesenti angu-95 kumele abe ngu-7.6 kuya ku-8.0.	Amaphesenti angu-5 kumele abe u-< 6.1 kanye no-> 6.3, futhi amaphesenti angu-95 kumele abe u-< 7.8 no-> 8.2.
Izinga lokushisa ^(b)	Ukuchezuka okuncane ezingeni lokushisa lemvelo.	Akuqalwe ukuqapha okuyisisekelo kwalokhu kuguquka.
Umoyampilo oncibikile ^(b)	Amaphesenti angu-5 eminingwane kumele abe u-≥ 7.5 mg/L.	Amaphesenti angu-5 eminingwane kumele abe u-7.8 kuya ku-7.5 mg/L. Akuqalwe ukuqapha okuyisisekelo kwalokhu kuguquka.
Ukungcola ^(b)	Ushintsho lokugcola luhlobene nezinguqulo ezincane ezenziwe abantu. Kulindeleke okunye ukunqwabelana kwezindawo zokuhlala.	Akuqalwe ukuqapha okuyisisekelo kwalokhu kuguquka.
Izakhi		
Inggikithi ye-Nitrogen yezinto ezingaphili (Total Inorganic Nitrogen (TIN-N))	Amaphesenti angu-50 eminingwane kumele abe u-≤ 0.25 mg/L.	Amaphesenti angu-50 eminingwane kumele abe u-≤ 0.2 kuya ku-0.25 mg/L.
i-PO ₄ -P	Amaphesenti angu-50 eminingwane kumele abe u-≤ 0.015 mg/L.	Amaphesenti angu-50 eminingwane kumele abe u-≤ 0.012 kuya ku-0.015 mg/L.
Izinguquko Zokuphendula		
i-Chl-a phytoplankton ^(b)	Amaphesenti angu-50 eminingwane kumele abe u-<15 µg/L.	Amaphesenti angu-50 eminingwane kumele abe u-<12 kuya ku-15 µg/L.
i-Chl-a periphyton ^(b)	Amaphesenti angu-50 eminingwane kumele abe u-≤ 12 mg/m ² .	Amaphesenti angu-50 eminingwane kumele abe u-≤ 10 kuya ku-12 mg/m ² .
Ubuthi		

Umfula: uMkhomazi		i-PES: Isigaba A/B
Ingosi yokuqapha: i-RMK002 noma i-U1H005Q01		
Izilinganiso zezinga lamanzi	Ukucaciswa Kwemvelo	i-TPC
i-Ammonia (NH ₃ -N)	u-95 wamaphesenti eminingwane kumele ube u-≤ 0.044 mg/L.	u-50 wamaphesenti eminingwane kumele ube u-0.035 kuya ku-0.044 mg/L.
i-Mercury	u-95 wamaphesenti eminingwane kumele ube u-≤ 0.001 mg/L.	u-95 wamaphesenti eminingwane kumele ube u-0.000 8 kuya ku-0.001 mg/L.
Obunye ubuthi	u-95 wamaphesenti eminingwane kumele ube ngaphakathi kwe-TWQR njengoba kubekiwe kwi-DWAF (1996c) noma kumkhawulo wesigaba A kwi-DWAF (2008b).	Kulindeleke umthelela uma amaphesenti eminingwane angu-95 eqa Ububanzi Bezinga Lamanzi Elihlolwe (Target Water Quality Range (TWQR)) njengoba kubekiwe kwi-DWAF (1996c) noma kwisilinganiselo esiphakeme somkhawulo wesigaba A njengoba kubekiwe kwi-DWAF (2008b).

- a) Kuzokhiqizwa ngokusebenzisa IThuluzi le-TEACHA (uma likhona) uma i-TPC Yokudluliselwa Kukagesi yeqiwe noma ukungcola kukasawoti okulindelekile.
- b) Ibingekho iminingwane yalokhu kuhlolwa. Konke Ukucaciswa Kwemvelo kanye nama-TPC kudinga ukuqinisekiswa ngokuqondene nesahlulelo sesazi.

iThebula 2.6: MRU uMkhomazi C: Ukucaciswa Kwemvelo kwezinga lamanzi kanye nama-TPC (i-PES ne-TEC: A/B)

Umfula: uMkhomazi		i-PES: Isigaba A/B
Ingosi yokuqapha: i-RMK004		
Izilinganiso zezinga lamanzi	Ukucaciswa Kwemvelo	i-TPC
Usawoti wezinto ezingaphili^(a)		
i-MgSO ₄	u-95 wamaphesenti eminingwane kumele ube u-≤ 16 mg/L.	u-95 wamaphesenti eminingwane kumele ube u-≤ 13 kuya ku-16 mg/L.
i-Na ₂ SO ₄	u-95 wamaphesenti eminingwane kumele ube u-≤ 20 mg/L.	u-95 wamaphesenti eminingwane kumele ube u-≤ 16 kuya ku-20 mg/L.
i-MgCl ₂	u-95 wamaphesenti eminingwane kumele ube u-≤ 15 mg/L.	u-95 wamaphesenti eminingwane kumele ube u-≤ 12 kuya ku-15 mg/L.
i-CaCl ₂	u-95 wamaphesenti eminingwane kumele ube u-≤ 21 mg/L.	u-95 wamaphesenti eminingwane kumele ube u-≤ 17 kuya ku-21 mg/L.
i-NaCl	u-95 wamaphesenti eminingwane kumele ube u-≤ 45 mg/L.	u-95 wamaphesenti eminingwane kumele ube u-≤ 36 kuya ku-45 mg/L.
i-CaSO ₄	u-95 wamaphesenti eminingwane kumele ube u-≤ 351 mg/L.	u-95 wamaphesenti eminingwane kumele ube u-≤ 280 kuya ku-351 mg/L.
Izinguquko zangokwenyama		
Ukudluliswa Kukagesi	u-95 wamaphesenti eminingwane kumele ube ≤ 30 mS/m.	u-95 wamaphesenti eminingwane kumele ube u-≤24 kuya ku-30 mS/m.
i-pH	Amaphesenti eminingwane angu-5 kanye nangu-95 kumele aqale kusuka ku-6.5 kuya ku-8.0.	Amaphesenti eminingwane angu-5 kanye nangu-95 kumele abe u-< 6.7 kanye no-> 7.8.
Izinga lokushisa ^(b)	Izinga lokushisa lemvelo.	Akuqalwe ukuqapha okuyisisekelo kwalokhu kuguquka.
Umoyampilo oncibikile ^(b)	Amaphesenti angu-5 eminingwane kumele abe u-≥ 7.5 mg/L.	Amaphesenti angu-5 eminingwane kumele abe u-7.8 kuya ku-7.5 mg/L. Akuqalwe ukuqapha okuyisisekelo kwalokhu kuguquka.
Ukungcola ^(b)	Ushintsho lokugcola luhlobene nezinguqulo ezincane ezenziwe abantu. Kulindeleke okunye ukunqwabelana kwezindawo zokuhlala.	Akuqalwe ukuqapha okuyisisekelo kwalokhu kuguquka.
Izakhi		
Ingqikithi ye-Nitrogen yezinto	Amaphesenti angu-50 eminingwane kumele abe u-≤ 0.25 mg/L.	Amaphesenti angu-50 eminingwane kumele abe u-≤ 0.2 kuya ku-0.25 mg/L.

Umfula: uMkhomazi		i-PES: Isigaba A/B
Ingosi yokuqapha: i-RMK004		
Izilinganiso zezinga lamanzi	Ukucaciswa Kwemvelo	i-TPC
ezingaphili (Total Inorganic Nitrogen (TIN-N))		
i-PO ₄ -P	Amaphesenti angu-50 eminingwane kumele abe u-≤ 0.015 mg/L.	Amaphesenti angu-50 eminingwane kumele abe u-≤ 0.012 kuya ku-0.015 mg/L.
Izinguquko Zokuphendula		
i-Chl-a phytoplankton ^(b)	Amaphesenti angu-50 eminingwane kumele abe u- < 12 kuya ku-15 µg/L.	Amaphesenti angu-50 eminingwane kumele abe u- < 12 kuya ku-15 µg/L.
i-Chl-a periphyton ^(b)	Amaphesenti angu-50 eminingwane kumele abe u- ≤ 10 kuya ku-12 mg/m ² .	Amaphesenti angu-50 eminingwane kumele abe u- ≤ 10 kuya ku-12 mg/m ² .
Ubuthi		
i-Ammonia (NH ₃ -N)	u-95 wamaphesenti eminingwane kumele ube u- ≤ 0.073 mg/L.	u-50 wamaphesenti eminingwane kumele ube u-0.058 kuya ku-0.073 mg/L.
Umthofu (amanzi alinganisiwe / anamandla)	u-95 wamaphesenti eminingwane kumele ube u- ≤ 0.005 mg/L.	u-95 wamaphesenti eminingwane kumele ube u-0.004 kuya ku-0.005 mg/L.
Obunye ubuthi	u-95 wamaphesenti eminingwane kumele ube ngaphakathi kwe-TWQR njengoba kubekiwe kwi-DWAF (1996c) noma kumkhawulo wesigaba A kwi-DWAF (2008b).	Kulindeleke umthelela uma amaphesenti eminingwane angu-95 ega Ububanzi Bezinga Lamanzi Elihlosiwe (Target Water Quality Range (TWQR)) njengoba kubekiwe kwi-DWAF (1996c) noma kwisilinganiselo esiphakeme somkhawulo wesigaba A njengoba kubekiwe kwi-DWAF (2008b).

a) Kuzokhiqizwa ngokusebenzisa IThuluzi le-TEACHA (uma likhona) uma i-TPC Yokudluliselwa Kukagesi yeqiwe noma ukungcola kukasawoti okulindelekile.

b) Ibingekho iminingwane yalokhu kuhlolwa. Konke Ukucaciswa Kwemvelo kanye nama-TPC kudinga ukuqinisekiswa ngokuqondene nesahlulelo sesazi.

iThebula 2.7: i-MRU uMkhomazi D: i-Mk_I_EWR2: Ukucaciswa Kwemvelo kwezinga lamanzi kanye nama-TPC (i-PES ne-TEC: A/B)

Umfula: uMkhomazi		i-PES: Isigaba A/B
Ingosi yokuqapha: i-U1H009Q01 noma i-U1H006Q01		
Izilinganiso zezinga lamanzi	Ukucaciswa Kwemvelo	i-TPC
Usawoti wezinto ezingaphili ^(a)		
i-MgSO ₄	u-95 wamaphesenti eminingwane kumele ube u- ≤ 16 mg/L.	u-95 wamaphesenti eminingwane kumele ube u- ≤ 13 kuya ku-16 mg/L.
i-Na ₂ SO ₄	u-95 wamaphesenti eminingwane kumele ube u- ≤ 20 mg/L.	u-95 wamaphesenti eminingwane kumele ube u- ≤ 16 kuya ku-20 mg/L.
i-MgCl ₂	u-95 wamaphesenti eminingwane kumele ube u- ≤ 15 mg/L.	u-95 wamaphesenti eminingwane kumele ube u- ≤ 12 kuya ku-15 mg/L.
i-CaCl ₂	u-95 wamaphesenti eminingwane kumele ube u- ≤ 21 mg/L.	u-95 wamaphesenti eminingwane kumele ube u- ≤ 17 kuya ku-21 mg/L.
i-NaCl	u-95 wamaphesenti eminingwane kumele ube u- ≤ 45 mg/L.	u-95 wamaphesenti eminingwane kumele ube u- ≤ 36 kuya ku-45 mg/L.
i-CaSO ₄	u-95 wamaphesenti eminingwane kumele ube u- ≤ 351 mg/L.	u-95 wamaphesenti eminingwane kumele ube u- ≤ 280 kuya ku-351 mg/L.
Izinguquko zangokwenyama		

Umfula: uMkhomazi		i-PES: Isigaba A/B
Ingosi yokuqapha: i-U1H009Q01 noma i-U1H006Q01		
Izilinganiso zezinga lamanzi	Ukucaciswa Kwemvelo	i-TPC
Ukudluliswa Kukagesi	u-95 wamaphesenti eminingwane kumele ube ≤ 30 mS/m.	u-95 wamaphesenti eminingwane kumele ube u- ≤ 24 kuya ku-30 mS/m.
i-pH	Amaphesenti eminingwane angu-5 kanye nangu-95 kumele aqale kusuka ku-6.5 kuya ku-8.0.	Amaphesenti eminingwane angu-5 kanye nangu-95 kumele abe u- < 6.7 kanye no- > 7.8 .
Izinga lokushisa ^(b)	Izinga lokushisa lemvelo.	Akuqalwe ukuqapha okuyisisekelo kwalokhu kuguquka.
Umoyampilo oncibikile ^(b)	Amaphesenti angu-5 eminingwane kumele abe u- ≥ 7.5 mg/L.	Amaphesenti angu-5 eminingwane kumele abe u-7.8 kuya ku-7.5 mg/L. Akuqalwe ukuqapha okuyisisekelo kwalokhu kuguquka
Ukungcola ^(b)	Ushintsho lokugcola luhlobene nezinguqulo ezincane ezenziwe abantu. Kulindeleke okunye ukunqwabelana kwezindawo zokuhlala.	Akuqalwe ukuqapha okuyisisekelo kwalokhu kuguquka.
Ingqikithi ye-Nitrogen yezinto ezingaphili (Total Inorganic Nitrogen (TIN-N))	Amaphesenti angu-50 eminingwane kumele abe u- ≤ 0.25 mg/L.	Amaphesenti angu-50 eminingwane kumele abe u- ≤ 0.2 kuya ku-0.25 mg/L.
i-PO ₄ -P	Amaphesenti angu-50 eminingwane kumele abe u- ≤ 0.015 mg/L.	Amaphesenti angu-50 eminingwane kumele abe u- ≤ 0.012 kuya ku-0.015 mg/L.
Izinguquko Zokuphendula		
i-Chl-a phytoplankton ^(b)	Amaphesenti angu-50 eminingwane kumele abe u- < 12 kuya ku-15 $\mu\text{g/L}$.	Amaphesenti angu-50 eminingwane kumele abe u- < 12 kuya ku-15 $\mu\text{g/L}$.
i-Chl-a periphyton ^(b)	Amaphesenti angu-50 eminingwane kumele abe u- ≤ 10 kuya ku-12 mg/m ² .	Amaphesenti angu-50 eminingwane kumele abe u- ≤ 10 kuya ku-12 mg/m ² .
Ubuthi		
Obunye ubuthi	u-95 wamaphesenti eminingwane kumele ube ngaphakathi kwe-TWQR njengoba kubekiwe kwi-DWAF (1996c) noma kumkhawulo wesigaba A kwi-DWAF (2008b).	Kulindeleke umthelela uma amaphesenti eminingwane angu-95 eqa Ububanzi Beziga Lamanzi Elihlosiwe (Target Water Quality Range (TWQR)) njengoba kubekiwe kwi-DWAF (1996c) noma kwisilinganiselo esiphakeme somkhawulo wesigaba A njengoba kubekiwe kwi-DWAF (2008b).

a) Kuzokhiqizwa ngokusebenzisa IThuluzi le-TEACHA (uma likhona) uma i-TPC Yokudluliselwa Kukagesi yeqiwe noma ukungcola kukasawoti okulindelekile.

b) Ibingekho iminingwane yalokhu kuhlolwa. Konke Ukucaciswa Kwemvelo kanye nama-TPC kudinga ukuqinisekiswa ngokuqondene nesahlulelo sesazi.

uMGENI (U2): ISIZIBA SOMFULA

Umtombo: Ukuhlolwa kwezinga lamanzi kwaqhutshwa njengengxenye Yocwaningo Yenqolobane Ephakeme ye-WMA ka-2012 kuya ku-2015 yoMvoti kuya ku-Umzimkhulu (i-DWS, 2014B). Imininingwane yomthombo ihlanganisa umnqimba we-GE wolwazi lokusetshenziswa komhlaba, oluvela Emanzini ase-Umgeni.

Uhlobo: uhlobo i-PAI (i-DWAF, 2008b).

Abasebenzisi: Ezolimo; amapulazi ezinkukhu; ubisi; amapulazi ezingulube; ukuqombola izintaba, camping, ukuya kumakamu kanye nokudoba ezindaweni eziphezulu. **Izinkinga zezinga lamanzi:** Izakhi, amagciwane endle /i-E. coli.

iThebula 2.8: i-MRU uMnA: Mg_R_EWR1 Ukucaciswa Kwemvelo kwezinga lamanzi kanye nama-TPC (i-PES ne-TEC: A/B)

Umfula: uMngeni		i-PES: Isigaba A/B
Ingosi yokuqapha: i-RMG001		
Izilinganiso zezinga lamanzi	Ukucaciswa Kwemvelo	i-TPC
Usawoti wezinto ezingaphili ^(a)		
i-MgSO ₄	u-95 wamaphesenti eminingwane kumele ube u-≤ 16 mg/L.	u-95 wamaphesenti eminingwane kumele ube u-≤ 13 kuya ku-16 mg/L.
i-Na ₂ SO ₄	u-95 wamaphesenti eminingwane kumele ube u-≤ 20 mg/L.	u-95 wamaphesenti eminingwane kumele ube u-≤ 16 kuya ku-20 mg/L.
i-MgCl ₂	u-95 wamaphesenti eminingwane kumele ube u-≤ 15 mg/L.	u-95 wamaphesenti eminingwane kumele ube u-≤ 12 kuya ku-15 mg/L.
i-CaCl ₂	u-95 wamaphesenti eminingwane kumele ube u-≤ 21 mg/L.	u-95 wamaphesenti eminingwane kumele ube u-≤ 17 kuya ku-21 mg/L.
i-NaCl	u-95 wamaphesenti eminingwane kumele ube u-≤ 45 mg/L.	u-95 wamaphesenti eminingwane kumele ube u-≤ 36 kuya ku-45 mg/L.
i-CaSO ₄	u-95 wamaphesenti eminingwane kumele ube u-≤ 351 mg/L.	u-95 wamaphesenti eminingwane kumele ube u-≤ 280 kuya ku-351 mg/L.
Izinguquko zangokwenyama		
Ukudluliswa Kukagesi	u-95 wamaphesenti eminingwane kumele ube ≤ 30 mS/m.	u-95 wamaphesenti eminingwane kumele ube u-≤24 kuya ku-30 mS/m.
i-pH	Amaphesenti eminingwane angu-5 kumele abe u-6.5 kuya ku-8.0, futhi amaphesenti angu-95 abe u-8.0 kuya ku-8.8.	Amaphesenti eminingwane angu-5 kumele abe u-< 6.3 no-> 7.8, futhi amaphesenti angu-95 abe u-< 8.2 no-> 8.6.
Izinga lokushisa ^(b)	Ukuchezuka okuncane ezingeni lokushisa lemvelo.	Akuqalwe ukuqapha okuyisisekelo kwalokhu kuguquka.
Umoyampilo oncibikile ^(b)	Amaphesenti eminingwane angu-5 kumele abe u-≥ 7.0 mg/L.	Amaphesenti eminingwane angu-5 kumele abe u-7.2 kuya ku-7.0 mg/L. Akuqalwe ukuqapha okuyisisekelo kwalokhu kuguquka.
Ukungcola ^(b)	Kwahluka ngenani elincane elivela ebubanzini bokungcola kwemvelo; kwamukeleke ukunqwabelana okuncane kwezindawo zasemfuleni.	Akuqalwe ukuqapha okuyisisekelo kwalokhu kuguquka.
Izakhi		
Inggikithi ye-Nitrogen yezinto ezingaphili (Total Inorganic Nitrogen (TIN-N))	Amaphesenti angu-50 eminingwane kumele abe u-≤ 0.7 mg/L.	Amaphesenti angu-50 eminingwane kumele abe u-0.55 kuya ku-0.7 mg/L.
i-PO ₄ -P	Amaphesenti angu-50 eminingwane kumele abe u-≤ 0.015 mg/L.	Amaphesenti angu-50 eminingwane kumele abe u-0.012 kuya ku-0.015 mg/L.
Izinguquko Zokuphendula		
i-Chl-a phytoplankton ^(b)	Amaphesenti angu-50 eminingwane kumele abe u-<10 kuya ku-15 µg/L.	Amaphesenti angu-50 eminingwane kumele abe u-8 –kuya ku-10 µg/L.
i-Chl-a periphyton ^(b)	Amaphesenti angu-50 eminingwane kumele abe u-≤ 12 kuya ku-12 mg/m ² .	Amaphesenti angu-50 eminingwane kumele abe u-10 kuya ku-12 mg/m ² .
Ubuthi		
i-Ammonia (NH ₃ -N)	u-95 wamaphesenti eminingwane kumele ube u-≤ 0.1 mg/L.	u-95 wamaphesenti eminingwane kumele ube u-0.08 kuya ku- 0.1 mg/L.
i-Ammonia (NH ₃ -N)	u-95 wamaphesenti eminingwane kumele ube u-≤ 0.1 mg/L.	u-95 wamaphesenti eminingwane kumele ube u-0.08 kuya ku-0.1 mg/L.
Obunye ubuthi	u-95 wamaphesenti eminingwane kumele ube ngaphakathi kwe-TWQR njengoba kubekiwe kwi-DWAF (1996c) noma kumkhawulo wesigaba A kwi-DWAF (2008b).	Kulindeleke umthelela uma amaphesenti eminingwane angu-95 eqa Ububanzi Bezinga Lamanzi Elihloliwe (Target Water Quality Range (TWQR)) njengoba kubekiwe kwi-DWAF (1996c)

Umfula: uMngeni		i-PES: Isigaba A/B
Ingosi yokuqapha: i-RMG001		
Izilinganiso zezinga lamanzi	Ukucaciswa Kwemvelo	i-TPC
		noma kwisilinganiselo esiphakeme somkhawulo wesigaba A njengoba kubekiwe kwi-DWAF (2008b).

- a) Kuzokhiqizwa ngokusebenzisa IThuluzi le-TEACHA (uma likhona) uma i-TPC Yokudluliselwa Kukagesi yeqiwe noma ukungcola kukasawoti okulindelekile.
- b) Ibingekho imininingwane yalokhu kuhlolwa. Konke Ukucaciswa Kwemvelo kanye nama-TPC kudinga ukuqinisekiswa ngokuqondene nesahlulelo sesazi.

iThebula 2.9: i- Mg_R_EWR3: Ukucaciswa Kwemvelo kwezinga lamanzi kanye nama-TPC (i-PES ne-TEC: B)

Umfula: uMngeni		i-PES: Isigaba B
Ingosi yokuqapha: i-U2H006Q01		
Izilinganiso zezinga lamanzi	Ukucaciswa Kwemvelo	i-TPC
Usawoti wezinto ezingaphili^(a)		
i-MgSO ₄	u-95 wamaphesenti eminingwane kumele ube u-≤ 16 mg/L.	u-95 wamaphesenti eminingwane kumele ube u-≤ 13 kuya ku-16 mg/L.
i-Na ₂ SO ₄	u-95 wamaphesenti eminingwane kumele ube u-≤ 20 mg/L.	u-95 wamaphesenti eminingwane kumele ube u-≤ 16 kuya ku-20 mg/L.
i-MgCl ₂	u-95 wamaphesenti eminingwane kumele ube u-≤ 15 mg/L.	u-95 wamaphesenti eminingwane kumele ube u-≤ 12 kuya ku-15 mg/L.
i-CaCl ₂	u-95 wamaphesenti eminingwane kumele ube u-≤ 21 mg/L.	u-95 wamaphesenti eminingwane kumele ube u-≤ 17 kuya ku-21 mg/L.
i-NaCl	u-95 wamaphesenti eminingwane kumele ube u-≤ 45 mg/L.	u-95 wamaphesenti eminingwane kumele ube u-≤ 36 kuya ku-45 mg/L.
i-CaSO ₄	u-95 wamaphesenti eminingwane kumele ube u-≤ 351 mg/L.	u-95 wamaphesenti eminingwane kumele ube u-≤ 280 kuya ku-351 mg/L.
Izinguquko zangokwenyama		
Ukudluliswa Kukagesi	u-95 wamaphesenti eminingwane kumele ube ≤ 30 mS/m.	u-95 wamaphesenti eminingwane kumele ube u-≤24 kuya ku-30 mS/m.
i-pH	Amaphesenti eminingwane angu-5 kumele abe u-6.5 kuya ku-8.0, futhi amaphesenti angu-95 abe u-8.0 kuya ku-8.8.	Amaphesenti eminingwane angu-5 kumele abe u-< 6.3 no-> 7.8, futhi amaphesenti angu-95 abe u-< 8.2 no-> 8.6.
Izinga lokushisa ^(b)	Ukuchezuka okuncane ezingeni lokushisa lemvelo.	Akuqalwe ukuqapha okuyisisekelo kwalokhu kuguquka.
Umoyampilo oncibikile ^(b)	Amaphesenti eminingwane angu-5 kumele abe u-≥ 7.0 mg/L.	Amaphesenti eminingwane angu-5 kumele abe u-7.2 kuya ku-7.0 mg/L. Akuqalwe ukuqapha okuyisisekelo kwalokhu kuguquka.
Ukungcola ^(b)	Kwahluka ngenani elincane elivela ebubanzini bokungcola kwemvelo; kwamukeleke ukunqwabelana okuncane kwezindawo zasemfuleni.	Akuqalwe ukuqapha okuyisisekelo kwalokhu kuguquka.
Izakhi		
Ingqikithi ye-Nitrogen yezinto ezingaphili (Total Inorganic Nitrogen (TIN-N))	Amaphesenti angu-50 eminingwane kumele abe u-≤ 0.7 mg/L.	Amaphesenti angu-50 eminingwane kumele abe u-0.55 kuya ku-0.7 mg/L.
i-PO ₄ -P	Amaphesenti angu-50 eminingwane kumele abe u-≤ 0.015 mg/L.	Amaphesenti angu-50 eminingwane kumele abe u-0.012 kuya ku-0.015 mg/L.
Izinguquko Zokuphendula		
i-Chl-a phytoplankton ^(b)	Amaphesenti angu-50 eminingwane kumele abe u-<10 µg/L.	Amaphesenti angu-50 eminingwane kumele abe u-8 kuya ku-10 µg/L.

Umfula: uMngeni		i-PES: Isigaba B
Ingosi yokuqapha: i-U2H006Q01		
Izilinganiso zezinga lamanzi	Ukucaciswa Kwemvelo	i-TPC
i-Chl-a periphyton ^(b)	Amaphesenti angu-50 eminingwane kumele abe u-≤21 mg/m ² .	Amaphesenti angu-50 eminingwane kumele abe u-17 kuya ku-21 mg/m ² .
Ubuthi		
Ubuthi	u-95 wamaphesenti eminingwane kumele ube ngaphakathi kwe-TWQR njengoba kubekiwe kwi-DWAF (1996c) noma kumkhawulo wesigaba A kwi-DWAF (2008b).	Kulindeleke umthelela uma amaphesenti eminingwane angu-95 eqa Ububanzi Bezinga Lamanzi Elihlosiwe (Target Water Quality Range (TWQR)) njengoba kubekiwe kwi-DWAF (1996c) noma kwisilinganiselo esiphakeme somkhawulo wesigaba A njengoba kubekiwe kwi-DWAF (2008b).

- a) Kuzokhiqizwa ngokusebenzisa iThuluzi le-TEACHA (uma likhona) uma i-TPC Yokudluliselwa Kukagesi yeqiwe noma ukungcola kukasawoti okulindelekile.
- b) Ibingekho iminingwane yalokhu kuhlolwa. Konke Ukucaciswa Kwemvelo kanye nama-TPC kudinga ukuqinisekiswa ngokuqondene nesahlulelo sesazi.

iThebula 2.10: i-Mg_I_EWR2: Ukucaciswa Kwemvelo kwezinga lamanzi (Isigaba C/D se-PES ne-TEC)

Umfula: uMngeni		i-PES: Isigaba C/D
Ingosi yokuqapha: RMG008		
Izilinganiso zezinga lamanzi	Ukucaciswa Kwemvelo	i-TPC
Usawoti wezinto ezingaphili^(a)		
i-MgSO ₄	u-95 wamaphesenti eminingwane kumele ube u-≤ 16 mg/L.	u-95 wamaphesenti eminingwane kumele ube u-≤ 13 kuya ku-16 mg/L.
i-Na ₂ SO ₄	u-95 wamaphesenti eminingwane kumele ube u-≤ 20 mg/L.	u-95 wamaphesenti eminingwane kumele ube u-≤ 16 kuya ku-20 mg/L.
i-MgCl ₂	u-95 wamaphesenti eminingwane kumele ube u-≤ 15 mg/L.	u-95 wamaphesenti eminingwane kumele ube u-≤ 12 kuya ku-15 mg/L.
i-CaCl ₂	u-95 wamaphesenti eminingwane kumele ube u-≤ 21 mg/L.	u-95 wamaphesenti eminingwane kumele ube u-≤ 17 kuya ku-21 mg/L.
i-NaCl	u-95 wamaphesenti eminingwane kumele ube u-≤ 45 mg/L.	u-95 wamaphesenti eminingwane kumele ube u-≤ 36 kuya ku-45 mg/L.
i-CaSO ₄	u-95 wamaphesenti eminingwane kumele ube u-≤ 351 mg/L.	u-95 wamaphesenti eminingwane kumele ube u-≤ 280 kuya ku-351 mg/L.
Izinguquko zangokwenyama		
Ukudluliswa Kukagesi	u-95 wamaphesenti eminingwane kumele ube ≤ 30 mS/m.	u-95 wamaphesenti eminingwane kumele ube u-≤24 kuya ku-30 mS/m.
i-pH	Amaphesenti eminingwane angu-5 kumele abe u-6.5 kuya ku-8.0, futhi amaphesenti angu-95 abe u-8.0 kuya ku-8.8.	Amaphesenti eminingwane angu-5 kumele abe u-< 6.3 no-> 7.8, futhi amaphesenti angu-95 abe u-< 8.2 no-> 8.6.
Izinga lokushisa ^(b)	Ukuchezuka okuncane ezingeni lokushisa lemvelo.	Akuqalwe ukuqapha okuyisisekelo kwalokhu kuguquka.
Umoyampilo oncibikile ^(b)	Amaphesenti eminingwane angu-5 kumele abe u-≥ 7.0 mg/L.	Amaphesenti eminingwane angu-5 kumele abe u-7.2 kuya ku-7.0 mg/L. Akuqalwe ukuqapha okuyisisekelo kwalokhu kuguquka.
Ukungcola ^(b)	Kwahluka ngenani elincane elivela ebubanzini bokungcola kwemvelo; kwamukeleke ukunqwabelana okuncane kwezindawo zasemfuleni.	Akuqalwe ukuqapha okuyisisekelo kwalokhu kuguquka.
Izakhi		
Inggikithi ye-Nitrogen yezinto	Amaphesenti angu-50 eminingwane kumele abe u-≤ 0.85 mg/L.	Amaphesenti angu-50 eminingwane kumele abe u-0.68 kuya ku-0.85 mg/L.

Umfula: uMngeni		i-PES: Isigaba C/D
Ingosi yokuqapha: RMG008		
Izilinganiso zezinga lamanzi	Ukucaciswa Kwemvelo	i-TPC
ezingaphili (Total Inorganic Nitrogen (TIN-N))		
i-PO ₄ -P	Amaphesenti angu-50 eminingwane kumele abe u-≤ 0.075 mg/L.	Amaphesenti angu-50 eminingwane kumele abe u-0.06 kuya ku-0.075 mg/L.
Izinguquko Zokuphendula		
i-Chl-a phytoplankton ^(b)	Amaphesenti angu-50 eminingwane kumele abe u- < 20 µg/L.	Amaphesenti angu-50 eminingwane kumele abe u-16 kuya ku-20 µg/L.
i-Chl-a periphyton ^(b)	Amaphesenti angu-50 eminingwane kumele abe u- ≤ 52.5 mg/m ² .	Amaphesenti angu-50 eminingwane kumele abe u-42 kuya ku-52.5 mg/m ² .
Ubuthi		
i-Ammonia (NH ₃ -N)	u-95 wamaphesenti eminingwane kumele ube u- ≤ 0.1 mg/L.	u-95 wamaphesenti eminingwane kumele ube u-0.08 kuya ku-0.1 mg/L.
i-Aluminium	u-95 wamaphesenti eminingwane kumele ube u- ≤ 0.02 mg/L (Inani Lemiphumela engamahlalakhona (Chronic Effects Value (CEV)) inani le-pH > 6.5).	u-95 wamaphesenti eminingwane kumele ube u-0.016 kuya ku-0.020 mg/L.
i-Mercury	u-95 wamaphesenti eminingwane kumele ube u- ≤ 0.000 525 mg/L.	u-95 wamaphesenti eminingwane kumele ube u-0.000 42 kuya ku-0.000 525 mg/L.
Obunye ubuthi	u-95 wamaphesenti eminingwane kumele ube ngaphakathi kwe-TWQR njengoba kubekiwe kwi-DWAF (1996c) noma kumkhawulo wesigaba A kwi-DWAF (2008b).	Kulindeleke umthelela uma amaphesenti eminingwane angu-95 eqa Ububanzi Bezinga Lamanzi Elihlosiwe (Target Water Quality Range (TWQR)) njengoba kubekiwe kwi-DWAF (1996c) noma kwisilinganiselo esiphakeme somkhawulo wesigaba A njengoba kubekiwe kwi-DWAF (2008b).

a) Kuzokhiqizwa ngokusebenzisa IThuluzi le-TEACHA (uma likhona) uma i-TPC Yokudluliselwa Kukagesi yeqiwe noma ukungcola kukasawoti okulindelekile.

iThebula 2.11: i-Mg_R_EWR4: Ukucaciswa Kwemvelo kwezinga lamanzi kanye nama-TPC (i-PES ne-TEC:: E/F)

Umfula: uMnsunduze		i-PES: Isigaba E/F
Ingosi yokuqapha: RMD019		
Izilinganiso zezinga lamanzi	Ukucaciswa Kwemvelo	i-TPC
Usawoti wezinto ezingaphili^(a)		
i-MgSO ₄	u-95 wamaphesenti eminingwane kumele ube u- ≤ 16 mg/L.	u-95 wamaphesenti eminingwane kumele ube u- ≤ 13 kuya ku-16 mg/L.
i-Na ₂ SO ₄	u-95 wamaphesenti eminingwane kumele ube u- ≤ 20 mg/L.	u-95 wamaphesenti eminingwane kumele ube u- ≤ 16 kuya ku-20 mg/L.
i-MgCl ₂	u-95 wamaphesenti eminingwane kumele ube u- ≤ 15 mg/L.	u-95 wamaphesenti eminingwane kumele ube u- ≤ 12 kuya ku-15 mg/L.
i-CaCl ₂	u-95 wamaphesenti eminingwane kumele ube u- ≤ 21 mg/L.	u-95 wamaphesenti eminingwane kumele ube u- ≤ 17 kuya ku-21 mg/L.
i-NaCl	u-95 wamaphesenti eminingwane kumele ube u- ≤ 45 mg/L.	u-95 wamaphesenti eminingwane kumele ube u- ≤ 36 kuya ku-45 mg/L.
i-CaSO ₄	u-95 wamaphesenti eminingwane kumele ube u- ≤ 351 mg/L.	u-95 wamaphesenti eminingwane kumele ube u- ≤ 280 kuya ku-351 mg/L.
Izinguquko zangokwenyama		
Electrical Conductivity	The 95 th percentile of the data must be ≤ 55 mS/m.	The 95 th percentile of the data must be 44 – 55 mS/m.

Umfula: uMnsunduze		i-PES: Isigaba E/F
Ingosi yokuqapha: RMD019		
Izilinganiso zezinga lamanzi	Ukucaciswa Kwemvelo	i-TPC
i-pH	Amaphesenti angu-5 eminingwane kumele abe u-6.5 –kuya ku-8.0, futhi amaphesenti angu-95 abe u-8.0 kuya ku-8.8	Amaphesenti angu-5 eminingwane kumele abe u-< 6.3 no-> 7.8, afuthi amaphesenti angu-95 abe u-< 8.2 no-> 8.6
Izinga lokushisa ^(b)	Kubhekwe noshintsho oluncane kuya kolulinganisiwe ezingeni lokushisa.	Akuqalwe ukuqapha okuyisisekelo kwalokhu kuguquka.
Umoyampilo oncibikile ^(b)	Amaphesenti angu-5 eminingwane kumele abe u- \geq 5.0 mg/L.	Amaphesenti angu-5 eminingwane kumele abe u-5.2 kuya ku-5.0 mg/L. Akuqalwe ukuqapha okuyisisekelo kwalokhu kuguquka.
Ukungcola ^(b)	Amazinga okungcola okwandile okubhekwe nakho.	Akuqalwe ukuqapha okuyisisekelo kwalokhu kuguquka.
Izakhi		
Ingqikithi ye-Nitrogen yezinto ezingaphili (Total Inorganic Nitrogen (TIN-N))	Amaphesenti angu-50 eminingwane kumele abe u- \leq 2.5 mg/L.	Amaphesenti angu-50 eminingwane kumele abe u-2.0 kuya ku-2.5 mg/L.
i-PO ₄ -P	Amaphesenti angu-50 eminingwane kumele abe u- \leq 0.075 mg/L.	Amaphesenti angu-50 eminingwane kumele abe u-0.06 kuya ku-0.075 mg/L.
Izinguquko Zokuphendula		
i-Chl-a phytoplankton ^(b)	Amaphesenti angu-50 eminingwane kumele abe u- $<$ 20 μ g/L.	Amaphesenti angu-50 eminingwane kumele abe u-16 kuya ku-20 μ g/L.
i-Chl-a periphyton ^(b)	Amaphesenti angu-50 eminingwane kumele abe u- \leq 52.5 mg/m ² .	Amaphesenti angu-50 eminingwane kumele abe u-42 kuya ku-52.5 mg/m ² .
Ubuthi		
i-Ammonia (NH ₃ -N)	u-95 wamaphesenti eminingwane kumele ube u- \leq 0.1 mg/L.	u-95 wamaphesenti eminingwane kumele ube u-0.08 kuya ku-0.1 mg/L.
i-Aluminium	u-95 wamaphesenti eminingwane kumele ube u- \leq 0.15 mg/L.	u-95 wamaphesenti eminingwane kumele ube u-0.012 kuya ku-0.15 mg/L.
Ithusi ^(c)	u-95 wamaphesenti eminingwane kumele ube u- \leq 0.004 6 mg/L.	u-95 wamaphesenti eminingwane kumele ube u-0.0037 kuya ku-0.004 6 mg/L.
i-Cadmium ^(c)	u-95 wamaphesenti eminingwane kumele ube u- \leq 0.000 95 mg/L.	u-95 wamaphesenti eminingwane kumele ube u-0.00076 kuya ku-0.000 95 mg/L.
Umthofu ^(c)	u-95 wamaphesenti eminingwane kumele ube u- \leq 0.005 mg/L.	u-95 wamaphesenti eminingwane kumele ube u-0.004 kuya ku-0.005 mg/L.
Obunye ubuthi	u-95 wamaphesenti eminingwane kumele ube ngaphakathi kwe-TWQR njengoba kubekiwe kwi-DWAF (1996c) noma kumkhawulo wesigaba A kwi-DWAF (2008b).	Kulindeleke umthelela uma amaphesenti eminingwane angu-95 eqa Ububanzi Bezinga Lamanzi Elihlosiwe (Target Water Quality Range (TWQR)) njengoba kubekiwe kwi-DWAF (1996c) noma kwisilinganiselo esiphakeme somkhawulo wesigaba A njengoba kubekiwe kwi-DWAF (2008b).

- a) Kuzokhiqizwa ngokusebenzisa IThuluzi le-TEACHA (uma likhona) uma i-TPC Yokudluliselwa Kukagesi yeqiwe noma ukungcola kukasawoti okulindelekile.
- b) Ibingekho iminingwane yalokhu kuhlolwa. Konke Ukucaciswa Kwemvelo kanye nama-TPC kudinga ukuqinisekiswa ngokuqondene nesahlulelo sesazi.
- c) Amandla alinganiwe (okungukuthi. U-60 kuya ku-119 mg/L we-CaCO₃) (i-DWAF, 2008).

iThebula 2.12: i-Mg_I_EWR5: Ukucaciswa Kwemvelo kwezinga lamanzi kanye nama-TPC (i-PES ne-TEC: C/D)

Umfula: uMngeni		i-PES: Isigaba C/D
Ingosi yokuqapha: i-U2H055Q01		
Izilinganiso zezinga lamanzi	Ukucaciswa Kwemvelo	i-TPC
Usawoti wezinto ezingaphili^(a)		
i-MgSO ₄	u-95 wamaphesenti eminingwane kumele ube u-≤ 16 mg/L.	u-95 wamaphesenti eminingwane kumele ube u-≤ 13 kuya ku-16 mg/L.
i-Na ₂ SO ₄	u-95 wamaphesenti eminingwane kumele ube u-≤ 20 mg/L.	u-95 wamaphesenti eminingwane kumele ube u-≤ 16 kuya ku-20 mg/L.
i-MgCl ₂	u-95 wamaphesenti eminingwane kumele ube u-≤ 15 mg/L.	u-95 wamaphesenti eminingwane kumele ube u-≤ 12 kuya ku-15 mg/L.
i-CaCl ₂	u-95 wamaphesenti eminingwane kumele ube u-≤ 21 mg/L.	u-95 wamaphesenti eminingwane kumele ube u-≤ 17 kuya ku-21 mg/L.
i-NaCl	u-95 wamaphesenti eminingwane kumele ube u-≤ 45 mg/L.	u-95 wamaphesenti eminingwane kumele ube u-≤ 36 kuya ku-45 mg/L.
i-CaSO ₄	u-95 wamaphesenti eminingwane kumele ube u-≤ 351 mg/L.	u-95 wamaphesenti eminingwane kumele ube u-≤ 280 kuya ku-351 mg/L.
Izinguquko zangokwenyama		
Ukudluliswa Kukagesi	u-95 wamaphesenti eminingwane kumele ube ≤ 30 mS/m.	u-95 wamaphesenti eminingwane kumele ube u-≤24 kuya ku-30 mS/m.
i-pH	Amaphesenti eminingwane angu-5 kumele aqale kusuka ku-6.5 kuya ku-8.0 futhi angu-95 kumele abe ngu-8.0 kuya ku-8.8	Amaphesenti eminingwane angu-5 kumele abe u-< 6.3 kanye no-7.8, amaphesenti angu-95 kumele abe u-8.2 kanye no-8.4.
Izinga lokushisa ^(b)	Izinga lokushisa lemvelo.	Akuqalwe ukuqapha okuyisisekelo kwalokhu kuguquka.
Umoyampilo oncibikile ^(b)	Amaphesenti angu-5 eminingwane kumele abe u-≥ 7.0 mg/L.	Amaphesenti angu-5 eminingwane kumele abe u-7.2 kuya ku-7.0 mg/L. Akuqalwe ukuqapha okuyisisekelo kwalokhu kuguquka.
Ukungcola ^(b)	A small change from present with minor silting of habitats and turbidity loads.	Akuqalwe ukuqapha okuyisisekelo kwalokhu kuguquka.
Izakhi		
Ingqikithi ye-Nitrogen yezinto ezingaphili (Total Inorganic Nitrogen (TIN-N))	Amaphesenti angu-50 eminingwane kumele abe u-≤ 4.0 mg/L.	Amaphesenti angu-50 eminingwane kumele abe u-3.2 kuya ku-4.0 mg/L.
i-PO ₄ -P	Amaphesenti angu-50 eminingwane kumele abe u-≤ 0.075 mg/L.	Amaphesenti angu-50 eminingwane kumele abe u-0.06 kuya ku-0.075 mg/L.
Izinguquko Zokuphendula		
Ingqikithi ye-Nitrogen yezinto ezingaphili (Total Inorganic Nitrogen (TIN-N))	Amaphesenti angu-50 eminingwane kumele abe u-<15 µg/L.	Amaphesenti angu-50 eminingwane kumele abe u-12 kuya ku-15 µg/L.
i-PO ₄ -P	Amaphesenti angu-50 eminingwane kumele abe u-≤21 mg/m ² .	Amaphesenti angu-50 eminingwane kumele abe u-16.8 kuya ku-21 mg/m ² .
Ubuthi		
i-Ammonia (NH ₃ -N)	Amaphesenti angu-95 eminingwane kumele abe u-≤ 0.1 mg/L.	Amaphesenti angu-95 eminingwane kumele abe u-0.08 kuya ku-0.1 mg/L.
Obunye ubuthi	u-95 wamaphesenti eminingwane kumele ube ngaphakathi kwe-TWQR njengoba kubekiwe kwi-DWAF (1996c) noma kumkhawulo wesigaba A kwi-DWAF (2008b).	Kulindeleke umthelela uma amaphesenti eminingwane angu-95 eka Ububanzi Beziga Lamanzi Elihloliwe (Target Water Quality Range (TWQR)) njengoba kubekiwe kwi-DWAF (1996c) noma kwisilinganiselo esiphakeme

Umfula: uMngeni		i-PES: Isigaba C/D
Ingosi yokuqapha: i-U2H055Q01		
Izilinganiso zezinga lamanzi	Ukucaciswa Kwemvelo	i-TPC
		somkhawulo wesigaba A njengoba kubekiwe kwi-DWAF (2008b).

- a) Kuzokhiqizwa ngokusebenzisa IThuluzi le-TEACHA (uma likhona) uma i-TPC Yokudluliselwa Kukagesi yeqiwe noma ukungcola kukasawoti okulindelekile.
- b) Ibingekho imininingwane yalokhu kuhlolwa. Konke Ukucaciswa Kwemvelo kanye nama-TPC kudinga ukuqinisekiswa ngokuqondene nesahlulelo sesazi.

3. IZIDINGO ZABANTU EZIYISISEKELO

Amafuphi

Ngokuphelele, Izimfuneko ze-BHN zayo yonke i-WMA 11 (zonyaka wocwaningo – 2013) zilinganiselwa ku-12,972,388 m³/ngonyaka wamalitha angu-25 omkhawulo. Ithebula elingezansi linikeza isilinganiso sohlelo lwe-BHN lweesikhathi esizayo.

iThebula 3.1 i-BHNR yemikhawulo yokuhlinzekwa kwamalitha angu-25 eminyakeni ekhethiwe.

Isigaba se-BHNR	Unyaka (2018) (m³ ngonyaka)	Unyaka (2023) (m³ ngonyaka)
Amalitha angu-25	14,043,924	15,203,970

Izinhlelo ezingenhla zicabangela ukuthi akukho okunye ukutshalwa kwingqalasizinda yamanzi ehlelekile, okungavamile ukuba inkinga. Empeleni, umuntu kufanele alindele ukuthi ukutshala kwingqalasizinda kuzokwenzeka futhi kwedlule ukwanda kwemvelo komphakathi. Uma lokhu kwenzeka, ngakho-ke ukuncika emithonjeni kuzoncishiswa.

Imiphumela engenihla isetshenziswa kakhulu njengamanani emihlahlandlela ohlelweni lokusebenza. Ngokuqondile kufanele iphathwe njengamavolumu amancane okugeleza komfula, ukuze iqinisekise ezinhlelweni zesikhathi esizayo, esizibeni ngasinye noma kwi-WMA yonke. Lokhu kuzoqinisekisa ukuthi imiphakathi, encike emithonjeni engahlelekile, inikezwa usizo olwanele ukuqinisekisa amalungelo abo eSheduli yokuqala (1).

iThebula 3.2: Izidingo Zabantu Zezinsizakalo Eziyisisekelo Ezilindelekile, kuhlanganisa indlela yamalitha angu-25.

Isiziba sekota	u-m ³ ngonyaka we-BHNR (amalitha angu-25)	Isiziba sekota	u-m ³ ngonyaka we-BHNR (amalitha angu-25)	Isiziba sekota	u-m ³ ngonyaka we-BHNR (amalitha angu-25)
	2018*		2018*		2018*
i-T40A	124 590	U10A	32 851	i-U40A	52 027
i-T40B	105 465	U10B	32 571	i-U40B	86 641
i-T40C	228 913	U10C	25 323	i-U40C	53 540
i-T40D	425 533	U10D	58 169	i-U40D	136 577
i-T40E	434 063	U10E	111 270	i-U40E	255 915
i-T40F	187 713	U10F	114 571	i-U40F	89 954
i-T40G	189 503	U10G	52 459	i-U40G	152 177
i-T51A	7 336	U10H	134 730	i-U40H	389 703
i-T51B	5 547	U10J	112 079	i-U40J	156 768
i-T51C	100 577	U10K	47 060	i-U50A	150 681
i-T51D	7 502	U10L	76 902	i-U60A	28 961
i-T51E	23 259	U10M	198 668	i-U60B	61 536
i-T51F	6 867	U20A	51 402	i-U60C	220 885
i-T51G	9 299	U20B	54 392	i-U60D	451 796
i-T51H	204 433	U20C	54 740	i-U60E	324 617
i-T51J	165 085	U20D	55 369	i-U60F	375 569
i-T52A	165 220	U20E	69 568	i-U70A	18 690
i-T52B	172 365	U20F	86 329	i-U70B	69 539
i-T52C	124 559	U20G	148 179	i-U70C	146 369
i-T52D	343 696	U20H	176 801	i-U70D	146 649
i-T52E	98 370	U20J	574 807	i-U70E	73 300
i-T52F	186 338	U20K	123 468	i-U70F	115 940
i-T52G	180 183	U20L	335 301	i-U80A	59 662
i-T52H	237 293	U20M	961 118	i-U80B	154 860
i-T52J	186 208	U30A	397 934	i-U80C	136 318
i-T52K	120 202	U30B	429 049	i-U80D	127 928
i-T52L	49 340	U30C	164 810	i-U80E	197 370
i-T52M	135 672	U30D	116 556	i-U80F	105 843
		U30E	151 304	i-U80G	135 871
				i-U80H	88 675
				i-U80J	133 242
				i-U80K	89 814
				i-U80L	83 598

*kwakhethwa u-2018, okuwuhlelo lweminyaka emihlanu kusuka ngonyaka wokuqala ukubala kwe-BHN (2013)

4. INGXENYE YAMANZI ANGAPHANSI KOMHLABA YOKUNQUMA INQOLOBANE — INGXENYE YENANI

iThebula 4.1: Okufinqiwe Kwenqolobane (uMvoti kuya Endaweni Yokulawula yo-UMzimkhulu)

Iyunithi Yezinsizakalo Zamanzi Angaphansi Komhlaba	Isiziba	Indawo (km ²)	Ukuvuselela 1 (Mm ³ /a)	Inani labantu2 (izibalo zika- 2011)	Ukugeleza okuyisekelo 3 (Mm ³ /a)	i-EWR_MLF4 (Mm ³ /a)	Inqolobane i- BHN 5 (Mm ³ /a)	Ingqikithi Yenqolobane (Mm ³ /a)	i-% Lokugcina Lokuvuselela
i-GRU 1	T40A	208	16.03	12218	11.01	18.22	0.15	18.37	114.6
	T40B	278	26.67	10342	14.90	9.78	0.26	10.04	37.65
	T40C	237	17.40	22448	9.07	35.78	0.24	36.02	207.01
i-GRU 2	T40D	372	19.25	41730	10.27	8.59	0.51	9.10	47.27
	T40E	485	24.96	42566	14.50	72.03	0.54	72.57	290.75
	T40F	335	25.67	18408	17.83	9.33	0.37	9.70	37.79
	T40G	300	18.15	18583	15.46	8.05	0.57	8.62	47.49
i-GRU 3	T51A	327	10.16	719	20.71	48.92	0.00	48.92	481.5
	T51B	210	12.55	544	12.02	28.11	0.00	28.11	223.98
	T51C	461	33.61	9863	20.92	71.96	0.15	72.11	214.55
	T51D	141	8.67	736	8.69	13.76	0.02	13.78	158.94
	T51E	255	16.19	2281	11.61	25.14	0.12	25.26	156.02
i-GRU 4	T51F	306	13.64	673	16.21	21.55	0.00	21.55	158
	T51G	255	23.38	912	12.55	10.61	0.01	10.62	45.42
	T51H	519	27.63	20048	23.25	15.25	0.50	15.75	57
	T51J	265	14.55	16189	11.19	7.21	0.19	7.40	50.86
	T52A	382	20.60	16202	16.63	10.65	0.30	10.95	53.2
i-GRU 5	T52B	255	14.71	16903	10.49	13.5	0.37	13.87	94.29
	T52C	260	11.07	12215	9.69	5.69	0.28	5.97	53.93
	T52D	530	21.60	33704	13.75	131.7	0.41	132.11	611.62
i-GRU 4	T52E	233	13.99	9647	9.95	5.84	0.28	6.12	43.75
	T52F	417	25.04	18273	17.89	25.69	0.25	25.94	103.59
	T52G	221	14.47	17670	9.59	72.75	0.20	72.95	504.15

Iyunitshi Yezinsizakalo Zamanzi Angaphansi Komhlaba	Isiziba	Indawo (km ²)	Ukuvuselel a1 (Mm ³ /a)	Inani labantu2 (izibalo zika- 2011)	Ukugeleza okuyisisekelo 3 (Mm ³ /a)	i-EWR_MLF4 (Mm ³ /a)	Inqolobane i- BHN 5 (Mm ³ /a)	Ingqikithi Yenqolobane (Mm ³ /a)	i-% Lokugcina Lokuvuselela
i-GRU 5	T52H	344	14.99	23270	8.38	3.5	0.63	4.13	27.55
	T52J	367	19.88	18260	10.77	8.47	0.23	8.70	43.76
	T52K	425	19.61	11787	11.64	2.47	0.28	2.75	14.02
	T52L	178	10.28	4838	7.14	6.65	0.06	6.71	65.27
	T52M	313	15.05	13305	11.55	308.93	0.16	309.09	2053.75
i-GRU 6	U10A	418	16.20	3221	34.57	74.1	0.03	74.13	457.59
	U10B	392	14.70	3194	28.20	58.81	0.13	58.94	400.95
	U10C	267	14.79	2483	17.04	21.67	0.03	21.70	146.72
	U10D	337	26.92	5704	19.07	15.96	0.13	16.09	59.77
	U10E	327	17.59	10912	19.54	142.5	0.64	143.14	813.76
	U10F	379	21.12	11235	17.29	28.06	0.50	28.56	135.23
	U10G	353	18.79	5144	17.16	14.94	0.03	14.97	79.67
	U10H	458	23.17	13212	20.26	187.83	0.17	188.00	811.39
	U10J	505	22.87	10991	15.71	216.12	0.17	216.29	945.74
	i-GRU 7	U10K	364	14.82	4615	8.93	9.51	0.03	9.54
U10L		307	10.05	7541	7.77	7.09	0.09	7.18	71.44
U10M		280	10.74	19482	9.58	228.94	0.13	229.07	2132.87
U20A		293	19.24	5041	21.65	8.79	0.02	8.81	45.79
U20B		353	19.02	5334	19.60	29.17	0.01	29.18	153.42
i-GRU 8	U20C	279	22.00	5368	14.50	20.83	0.43	21.26	96.64
	U20D	338	18.34	5430	18.07	28.22	0.00	28.22	153.87
	U20E	390	21.84	6822	14.72	69.53	0.07	69.60	318.68
	U20F	435	21.42	8466	17.13	16.03	0.29	16.32	76.19
i-GRU 9	U20G	494	23.72	14531	16.29	21.93	0.30	22.23	93.71

i-GRU 9	U20J	678	24.29	56368	21.52	15.42	6.33	21.75	89.54
	U20K	271	13.50	12108	10.15	12.51	0.24	12.75	94.44
	U20L	328	12.13	32881	9.73	3.25	0.80	4.05	33.39
	U20M	360	21.60	94251	14.17	97.45	23.65	121.10	560.65
	U30A	376	20.03	39023	16.03	11.87	0.26	12.13	60.56
	U30B	222	12.98	42074	9.36	6.47	0.00	6.47	49.85
i-GRU 10	U30C	242	13.14	16162	10.38	4.85	0.18	5.03	38.28
	U30D	181	9.36	11430	7.61	3.5	0.09	3.59	38.35
	U30E	291	16.33	14838	12.60	8.24	0.08	8.32	50.95
	U40A	317	22.82	5102	14.70	6.41	0.00	6.41	28.09
	U40B	388	19.74	8496	11.64	10.39	0.23	10.62	53.8
	U40C	264	12.85	5250	8.46	9.64	0.02	9.66	75.18
i-GRU 11	U40D	267	12.85	13393	8.33	9.19	0.21	9.40	73.15
	U40E	318	13.88	25096	10.04	37.29	0.15	37.44	269.74
	U40F	290	14.61	8821	7.95	2.9	0.09	2.99	20.47
	U40G	253	12.02	14923	8.71	14.44	0.02	14.46	120.3
	U40H	361	15.70	38216	13.86	59.31	0.33	59.64	379.87
	U40J	279	15.25	15373	11.56	39.89	0.10	39.99	262.23
i-GRU 12	U50A	302	14.38	14776	13.00	6.7	0.05	6.75	46.94
i-GRU 13	U60A	105	7.61	2840	4.57	3.93	0.08	4.01	52.69
	U60B	316	15.33	6034	9.11	5.92	0.03	5.95	38.81
	U60C	365	14.78	21661	9.86	9.2	1.24	10.44	70.64
	U60D	185	9.70	44305	6.88	1.17	1.06	2.23	22.99
	U60E	280	14.54	31833	10.62	7.02	0.47	7.49	51.51
	U60F	264	17.59	36830	10.78	3.49	11.01	14.50	82.43
Iyunithi Yezinsizakalo Zamanzi Angaphansi	Isiziba	Indawo (km2)	Ukuvuselel a1 (Mm3/a)	Inani labantu2 (Izibalo zika-2011)	Ukugeleza okuyisekelo 3 (Mm3/a)	i-EWR_MLF4 (Mm3/a)	Inqolobane i-BHN 5 (Mm3/a)	Ingqikithi Yenqolobane (Mm3/a)	i-% Lokugcina Lokuvuselela
	U60A	105	7.61	2840	4.57	3.93	0.08	4.01	52.69

i-GRU 14	i-U70B	272	14.24	6819	8.57	6.09	0.31	6.40	44.94
	i-U70C	350	14.82	14354	11.74	9.48	0.17	9.65	65.11
	i-U70D	208	17.58	14381	8.42	5.87	0.12	5.99	34.07
	i-U70E	87	4.77	7188	3.94	2.88	0.34	3.22	67.51
	i-U70F	60	3.54	11370	2.68	1.94	0.35	2.29	64.69
	i-U80A	159	9.90	5851	7.73	3.38	0.15	3.53	35.66
	i-U80B	339	16.48	15186	9.97	5.74	0.40	6.14	37.26
i-GRU 15	i-U80C	202	9.65	13368	8.63	5.94	0.14	6.08	63
	i-U80D	121	7.64	12545	5.97	2.64	0.31	2.95	38.61
	i-U80E	415	28.00	19355	13.30	7.9	0.30	8.20	29.29
	i-U80F	137	7.68	10379	5.59	3.71	0.20	3.91	50.91
	i-U80G	261	12.51	13324	10.78	10.89	0.13	11.02	88.09
	i-U80H	244	14.94	8696	11.50	12.63	0.23	12.86	86.08
	i-U80J	371	14.67	13066	12.05	7.25	0.20	7.45	50.78
	i-U80K	184	8.72	8808	7.69	5.25	0.31	5.56	63.76
	i-U80L	108	5.46	8198	4.78	3.24	0.36	3.60	65.93

- 1) uMvoti kuya Endaweni Yokulawula yo-UMzimkhulu: Ucwango oluphakathi Lwenqolobane Yamanzi Angaphansi Komhlaba (Ndasa 2014).
- 2) Lapho kungaqinisekisiwe khona, cabangela ukuthi wonke umphakathi wesiziba unakekelwa ngamanzi angaphansi komhlaba.
- 3) uMvoti kuya Endaweni Yokulawula yo-UMzimkhulu: Ucwango oluphakathi Lwenqolobane Yamanzi Angaphansi Komhlaba (Ndasa 2014).
- 4) uHughes, D. A., Masingana 2010. I-RESDDS Software, Inguqulelo yesibili (2).
- 5) Ngokuqondene nokusetshenziswa kwamalitha angu-25 komuntu ngamunye ngosuku.

Ukunqunywa Kwenqolobane Yezinga Lamanzi ngokuphathelene nesigaba 16(1)

Izinga lamanzi angaphansi komhlaba ngesiziba sekota ngasinye lanqunywa ngamasetha eminingwane eyatholakala Ohlelweni Lokulawula Amanzi Lomnyango Wezamanzi Nokuhlazwa. Izinga lamanzi angaphansi komhlaba lachazwa ngokucaciswa kwezinga lamanzi kuThebula 4.2 ngezansi.

iThebula 4.2: Ukucaciswa Kwezinga Lamanzi

iPharamitha Yekhemikhali	Izinhlobonhlobo Zenhloso Yezinga Lamanzi ⁽¹⁾			
	Isigaba 0	Isigaba I	Isigaba II	Isigaba III
i-pH	6 – 9	5 – 6 & 9 – 9.5	4 – 5 & > 9.5 – 10	<4 & >10
Ukudluliswa Kukagesi	< 70	70 - 150	150 - 370	> 370
i-Calcium njenge-Ca	< 80	80 - 150	150 - 300	> 300
i-Magnesium njenge-Mg	< 70	70 - 100	100 - 200	> 200
i-Sodium njenge-Na	< 100	100 - 200	200 - 400	> 400
i-Chloride njenge-Cl	< 100	100 - 200	200 - 600	> 600
i-Sulphate njenge-SO ₄	< 200	200 - 400	400 - 600	> 600
i-Nitrate njenge-NO _x -N	< 6	6 - 10	10 - 20	> 20
i-Fluoride njenge-F	< 0.7	0.7 - 1.0	1.5	> 1.5

¹⁾ Ukubhekisela: Izinga Losizo Lamanzi Asemakhaya, iVolumu 1: Umhlahlandlela Wokuhlola, Inguqulo 2. 1998. Umbiko Wekhomishini Yocwaningo Lwamanzi Nombolo: TT/98. Pretoria.

Isigaba 0: Amanzi ahlukaniwa njengamanzi akufanele ukuphuzwa, efanelekile ukusetshenziselwa ukuphila konke. Water is categorised as ideal drinking water, suitable for lifetime use. Amanani abalulekile, kanjalo nenhloso yezinhlobonhlobo zezinga lamanzi eNingizimu Afrika Esiqondisweni Sokusetshenziselwa Kwasemakhaya. Amanzi angaphansi kwesigaba 0 ahambisana nemikhawulo yezinga ye-SANS 241:2011.

Isigaba I: Amanzi ahlukaniwa njengamanzi amukelekile ukuphuzwa, asaphephile ukusetshenziselwa ukuphila konke; nokho, eminye imiphumela yempilo engemibi kangako, ezimeni eziyimvela kancane, ingabakhona. Kungase kube khona neminye imiphumela emihle. Amanzi angaphansi kwesigaba I ahambisana nemikhawulo yezinga ye-SANS 241:2011.

Isigaba II: Amanzi ahlukaniwa njengamanzi okuphuza abekezelekayo futhi avunyelwe ukusetshenziswa okulinganiswe kwesikhathi esincane noma okuphuthumayo. Imiphumela yempilo ingase iziwe kakhulu ngokufanayo, ngokuqhathaniswa neSigaba I, ikakhulukazi kulabo abangabasebenzisi bamanzi besikhathi eside. Amanzi ngaphansi kwesigaba II awahambisani nemikhawulo yezingala ye-SANS 241:2011. Ngakho-ke, akuphakanyiswa ukuthi amanzi asetshenziswe ngokuqhubekayo ingunaphakade. Lesi isona sodwa isigaba esiqondisweni esingacaci ngokuphathelene nesikhathi ngqo okungasetshenziswa kuso amanzi. Sibeka ukuthi angasetshenziselwa isikhathi esifushane, kodwa asichazi ukuthi ubude “besikhathi esifushane” sibhekiselakuphi.

Isigaba III: Amanzi ahlukaniwa njengamanzi okuphuza angafanele angabanga imiphumela yempilo emibi, ikakhulukazi ezinsaneni kanye nakubantu asebekhulile. Amanzi

ngaphansi kweSigaba III awahambisani nemikhawulo yezinga ye-SANS 241:2011.
Ukusetshenziswa kwalawa manzi akukhuthazelwa inhloso yokuphuza.

iThebula 4.3: Okufinqiwe Kwezigaba zezinga lamanzi angaphansi komhlaba (uMvoti kuya Endaweni Yokulawula yo-UMzimkhulu)

T40A	208	12218	0	Akukho
T40B	278	10342	0	Akukho
T40C	237	22448	0	Akukho
T40D	372	41730	0	Akukho
T40E	485	42566	0	Akukho
T40F	335	18408	0	Akukho
T40G	300	18583	I	Ukuhlanganiswa okwandisiwe kwe-Cl; i-EC kanye ne-Na
T51A	327	719	0	Akukho
T51B	210	544	0	Akukho
T51C	461	9863	0	Akukho
T51D	141	736	0	Akukho
T51E	255	2281	II	F
T51F	306	673	0	Akukho
T51G	255	912	0	Akukho
T51H	519	20048	0	Akukho
T51J	265	16189	0	Akukho
T52A	382	16202	0	Akukho
T52B	255	16903	0	Akukho
T52C	260	12215	III	Ukuhlanganiswa okwandisiwe kwe-F; i-Cl; i-EC ne-Na
T52D	530	33704	0	Akukho
T52E	233	9647	I	Ukuhlanganiswa okwandisiwe kwe-F
T52F	417	18273	I	Ukuhlanganiswa okwandisiwe kwe-F
T52G	221	17670	0	Akukho
T52H	344	23270	0	Akukho
T52J	367	18260	0	Akukho
T52K	425	11787	I	Ukuhlanganiswa okwandisiwe kwe-F
T52L	178	4838	0	Akukho
T52M	313	13305	II	Ukuhlanganiswa okwandisiwe kwe-Cl
U10A	418	3221	I	F
U10B	392	3194	I	F
U10C	267	2483	I	F
U10D	337	5704	0	Akukho
U10E	327	10912	0	Akukho
U10F	379	11235	0	Akukho
U10G	353	5144	0	Akukho
U10H	458	13212	0	Akukho

U40E	318	25096	0	Akukho
U40F	290	8821	0	Akukho
U40G	253	14923	0	Akukho
U40H	361	38216	I	Ukuhlanganiswa okwandisiwe kwe-F
U40J	279	15373	I	Ukuhlanganiswa okwandisiwe kwe-Cl ne-EC
U50A	302	14776	II	Ukuhlanganiswa okwandisiwe kwe-Cl
U60A	105	2840	0	Akukho
U60B	316	6034	0	Akukho
U60C	365	21661	II	Ukuhlanganiswa okwandisiwe kwe-NO ₃
U60D	185	44305	I	Ukuhlanganiswa okwandisiwe kwe-Cl
U60E	280	31833	I	Ukuhlanganiswa okwandisiwe kwe-Ca ne-EC
U60F	264	36830	I	Ukuhlanganiswa okwandisiwe kwe-Cl; i- EC ne-NO ₃
U70A	114	1833	0	Akukho
U70B	272	6819	II	Ukuhlanganiswa okwandisiwe kwe-NO ₃
i-U70C	350	14354	II	Ukuhlanganiswa okwandisiwe kwe-NO ₃
i-U70D	208	14381	0	Akukho
i-U70E	87	7188	I	Ukuhlanganiswa okwandisiwe kwe-Cl; i- EC; i-F ne-Na
i-U70F	60	11370	I	Ukuhlanganiswa okwandisiwe kwe-Cl; i- EC; i-F ne-Na
i-U80A	159	5851	II	Ukuhlanganiswa okwandisiwe kwe-F
i-U80B	339	15186	0	Akukho
i-U80C	202	13368	0	Akukho
i-U80D	121	12545	0	Akukho
i-U80E	415	19355	III	Ukuhlanganiswa okwandisiwe kwe-Cl; i- EC ne-Na
i-U80F	137	10379	0	Akukho
i-U80G	261	13324	0	Akukho
i-U80H	244	8696	I	Ukuhlanganiswa okwandisiwe kwe-F
i-U80J	371	13066	0	Akukho
i-U80K	184	8808	I	Ukuhlanganiswa okwandisiwe kwe-Cl; i- EC; i-F ne-Na
i-U80L	108	8198	I	Ukuhlanganiswa okwandisiwe kwe-Cl; i- EC; i-F ne-Na

5. IZIZALO ZOMFULA

Ucwangingo Lwezingqobane ezinokwethenjela kakhulu lwaqutshelwa izizalo zo-uMvoti kanye no-uMkomazi. I-EWR esizibeni softula eshiobene nezizalo okukhulunywa ngazo iyaboniswa ngezansi (iThebula 5.1). Iokhu kugeleza kudngeka njengokuncane kusekela i-TEC yezizalo ekhethiwe (iThebula 5.1 kanye no-5.2). iThebula elingezansi limikeza iminingwane yokucaciswa kwemvelo.

iThebula 5.1: Ukucaciswa Kwemvelo kwezibalo kanye nokulandisayo okuhlobene Nezigaba Zemvelo zezizalo

ISIGABA SEMVELO	UKUCACISWA KWEMVELO OKULANDISAYO	UKUCACISWA KWEMVELO OKUNGAPHILI OKULANDISAYO (Ukugeleza, Amanda amanzi, izinga lamanzi kanye nendawo yokuhlala yangokwenyama)	UKUCACISWA KWEMVELO OKUPHILAYO OKULANDISAYO (i-microbial, ama-macrophyte, iziliwane ezingenamgogdla, izinhlanzi kanye nezinyoni)	IMIKHAWULO YEZIBALO YOKUCACISWA KWEMVELO
A	Akushintsheki, kuseduze nemvelo.	Kufana kakhulu nezimo zemvelo zokubhekisela	Kufana kakhulu nezimo zemvelo zokubhekisela	u-≥ A (u-≥ 93%)
A/B				u-≥ A/B (u-≥ 88%)
B	Kuyimvelo kakhulu enokuguqulwa okumbalwa. Umbuso wokugeleza uququkwakancane futhi ukungoola kulinganiselwe enzakeni. Ushintsho oluncane lube khona ezindaweni zokuhlala zangokwenyama.	Kuyimvelo kakhulu enokuguqulwa okumbalwa. Umbuso wokugeleza uququkwakancane futhi ukungoola kulinganiselwe enzakeni. Ushintsho oluncane lube khona ezindaweni zokuhlala zangokwenyama.	Kuyimvelo kakhulu enokuguqulwa okumbalwa. Kungaba ukuthi kube khona ushintsho oluncane kwingcebo yezinhlobo zemvelo, ekuchimeni Kanye/noma ekwakhweni komphakathi. Kungabakhona ukusetshenziswa kwezinsizakalo okulinganiselwe. Kodwa, imisebenzi yemvelo eyisisekelo kanye nezingqubo akushintshwa kaningi namanje.	u-≥ B (u-≥ 78%)
B/C				u-≥ B/C (u-≥ 73%)
C	Kuguqulwe ngokulinganisiwe.	Kuguqulwe ngokulinganisiwe. Kube khona okunye ukulahlekelwa kanye nokushintsha ekugelezeni, emandleni amanzi, ezingeni lamanzi kanye nesendaweni yokuhlala, kodwa izingqubo zemvelo eziyisisekelo azishintshwa kaningi namanje.	Kuguqulwe kakhulu. Kube khona ukulahlekelwa kanye nokushintsha kwingcebo yezinhlobo zemvelo. ukuchichima kanye/noma ukwakheka komphakathi, kodwa imisebenzi yemvelo eyisisekelo kanye nezingqubo akushintshwa kaningi namanje.	u-≥ C (u-≥ 63%)
C/D				u-≥ C/D (u-≥ 58%)
D	Kuguqulwe kakhulu.	Kuguqulwe kakhulu. Kube khona ukushintsho olukhulu (noma ukulahlekelwa) kwezingqubo zemvelo yokungaphili.	Kuguqulwe kakhulu. Kube khona ukulahlekelwa okukhulu kwingcebo yezinhlobo zemvelo, ukuchichima kanye/noma ukwakhiwa komphakathi, ngophazamiseka kakhulu kwemisebenzi kanye nezingqubo zemvelo.	u-≥ D (u-≥ 43%)
D/E				u-≥ D/E (u-≥ 38%)
E	Kuguqulwe ngobucayi.	Kuguqulwe ngobucayi. Kukhulu ukulahlekelwa kwezingqubo kanye nemisebenzi yokungaphili.	Kuguqulwe ngobucayi. Kube khona ukulahlekelwa okukhulu kwingcebo yezinhlobo zemvelo, ukuchichima kanye/noma ukwakhiwa komphakathi, ngophazamiseka kakhulu kwemisebenzi kanye nezingqubo zemvelo.	u-≥ E (u-≥ 23%)
E/F				u-≥ D/E (u-≥ 18%)
F	Kuguqulwe kakhulu/ Kabi.	Kuguqulwe kakhulu/ Kabi. Izinguqulo zifike ezingeni elibi futhi uhlelo lushintshwe ngokuphelele ngokulahlekelwa cishe	Kuguqulwe kakhulu/ Kabi. Kube khona cishe ukulahlekelwa okuphelele kwingcebo yezinhlobo zemvelo, ukuchichima	u-≥ F (u-0 kuya ku-17%)

ISIGABA SEMVELO	UKUCACISWA KWEMVELO OKULANDISAYO	UKUCACISWA KWEMVELO OKUNGAPHILI OKULANDISAYO (Ukugeleza, Amandla amanzi, izinga lamanzi kanye nendawo yokuhlala yangokwenyama)	UKUCACISWA KWEMVELO OKULANDISAYO (i-microalgae, ama-macrophyte, izilwane ezingenamgogodla, izinhlanzi kanye nezinyoni)	IMIKHAWULO YEZIBALO YOKUCACISWA KWEMVELO
	okuphelele kwezingqubo nemisebenzi yemvelo yokungaphili. Ezimeni ezimbi kakhulu, ushintsho alubuyiseleki.	okuphelele kwezingqubo nemisebenzi yemvelo yokungaphili. Ezimeni ezimbi kakhulu, ushintsho alubuyiseleki.	kanye/noma ukwakhiwa komphakathi. Ezimeni ezimbi kakhulu, ushintsho alubuyiseleki.	

iThebula 5.2: Igalelo lokugeleza komfula ezizalweni zo-uMkomazi no-uMvoti

i-RU	Indawo yomfula yenthlo-vo kanye nengosi i-EWR	Umfula	i-EC ehlosiwe	i-nMAR (i-MCM)	Ukugeleza okuncane kwe-EWR (i-%le-nMAR)	Ingqiqithi yokugeleza kwe-EWR (i-%le-nMAR)	Mandulo*		Nhlolanja* (m ³ /s)
							u-90%	u-60%	
uMKHOMAZI (U1): IUA U1-4									
i-MRU uMKHOMAZI D	i-U10M-04746 Mk_I_EWR3	uMkhomazi	C	1068.6	21.2	31.1	1.532	2.203	7.668
i-MRU MVOTI C	i-U40H-04064 Mv_I_EWR2	uMvoti	C	273.96	14.4	21.2	0.174	0.402	1.336

iThebula 5.3: IZIZALO: Ukucaciswa kwemvelo kwezinga lamanzi, ukwakheka komhlaba, izimila zasemanzini, izilwane ezingenamgogodla ezinkulu kanye nezinhlazi kuma-RU abaluleke KAKHULU

Ingxenywe/ Inkomba	i-TEC	Ukucaciswa Kwemvelo	
ISIZALO so-uMKHOMAZI			
Isayensi yamanzi	C/D	<ul style="list-style-type: none"> • Akuginwe i-EC ehlosiwe (>57%). • Ukugeleza phakathi komfula kwenyanga kuka-> 1.0 m³/s • Ukugeleza phakathi komfula kwenyanga kuka-> 2.0 m³/s okuphikelela ngaphezu kwezinyanga ezintathuzilandelana. • Ukugeleza phakathi komfula kwenyanga kuka-> 5.0 m³/s okungaphezu kuika-30% wesikhathi. 	
Amandla amanzi	A	<ul style="list-style-type: none"> • Akuginwe i-EC ehlosiwe (>93%). • Ukuvala komlomo kwenzeka ngaphansi kwamaviki amabili kuya kwamathathu onyakeni. • Ukuvala komlomo kwenzeka ngaphansi kweminyaka emibili kweyishumi. • Ukuvala komlomo akwenzeki phakathi kukaMandulo noMbasa. 	
Izinga lamanzi	C	Akuginwe i-EC ehlosiwe (>63%). Ama-ROQ ezinga lamanzi ekugelezeni kwaphakathi komfula azovikela izinga lemvelo yezizalo: <ul style="list-style-type: none"> • i-pH: u-7.5 kuya ku-8.5. • i-DO u-> 6 mg/L. 	

Ingxanye/ Inkomba	i-TEC	Ukucaciswa Kwemvelo
		<ul style="list-style-type: none"> • Ukungcola (ukugeleza okuncane kuka-< 5m³/s): u-<15 NTU. • Ukungcola (ukugeleza okuncane kuka-< 5m³/s): Ukungcola kwemvelo. • Izakhi ezincibikile (ukugelezaokuncane kuka-< 5m³/s): i-NO_x-N u-<150 µg/L; i-NH₃-N u-< 20 µg/L; i-PO₄-P u-< 10 µg/L. • Izakhi ezincibikile (ukugelezaokuncane kuka-< 5m³/s): i-NO_x-N u-<200 µg/L; i-NH₃-N u-< 20 µg/L; i-PO₄-P u-< 20 µg/L. <p>Imfuneko encane yokusebenziswa kokuzijabulisa (i-DEA, 2012):</p> <ul style="list-style-type: none"> • <i>i-Enterococci</i>: Amaphesenti angamashumi ayisishiyagalolunye (u-90%ile) ezinyangeni ezingu-12 zokusebenza, u-≤ 185 wezibalo ngo-100 ml ngamunye. • <i>i-E. coli</i>: Amaphesenti angamashumi ayisishiyagalolunye (u-90%ile) ezinyangeni ezingu-12 zokusebenza, u-≤ 500 wezibalo ngo-100 ml ngamunye. <p>Ama-ROQ ezinga lamanzi ezizalweni azovikela izinga lemvelo yezizalo:</p> <ul style="list-style-type: none"> • Usawoti: u-0 ekufinyeleleni okuphezulu; u-> 20 ekufinyeleleni okuphakathi ngesikhathi sokugeleza okuncane; amanzi ahlanzekile abe namanla ku-70% wesikhathi. • Ukungcola (ukugeleza okuncane kuka-< 5m³/s): Isilinganiso sika-<10 NTU kunoma iyiphi inhlole-vo yokusampula. • <i>i-pH</i>: Isilinganiso sika-7.0 kuya ku-8.5 kunoma iyiphi inhlole-vo yokusampula. • Umoyampilo oncibikile: Isilinganiso sika->6 mg/L kunoma iyiphi inhlole-vo yokusampula. • Izakhi ezincibikile (ukugeleza okuncane kuka-< 5m³/s): Isilinganiso sika-NO_x-N u-< 150 µg/L, i-NH₃-N u-< 20 µg/L ne-PO₄-P u-< 10 µg/L kunoma iyiphi inhlole-vo yokusampula. • Izakhi ezincibikile (ukugeleza okuncane kuka-< 5m³/s): Isilinganiso sika-NO_x-N u-< 300 µg/L, i-NH₃-N u-< 20 µg/L ne-PO₄-P u-< 20 µg/L kunoma iyiphi inhlole-vo yokusampula. • Ingqikithi yokuhlanganiswa kwensimbi emanzini akufanele yeqe amanani enhloso Ngeziqondiso Zezinga Lamanzi ngazinye eNgingizimu Afrika zamanzi asogwini (i-DWAF, 1995). • Ingqikithi yokuhlanganiswa kwensimbi enzikeneni akufanele kweqe amanani ahlosiwe ngeziqondiso zeSifunda se-WIO ngazinye (i-UNEP/Ihhovisi Lobubhalane Lenthalano ye-Nairobi kanye ne-CSIR, ka-2009).
Amandla enzika	B	Akuginwe i-EC ehlosiwe (u->78%)
<i>i-Microalgae</i>	B	Akuginwe i-EC ehlosiwe (u->78%).
ama- <i>Macrophyte</i>	D	Akuginwe i-EC ehlosiwe (u->43%).
Izilwane ezingenamgogodla	B	Akuginwe i-EC ehlosiwe (u->78%).
Izinhlanzi	D	Akuginwe i-EC ehlosiwe (u->43).
Izinyoni	C	Akuginwe i-EC ehlosiwe (u->63%).
ISIZALO so-UMVOTI		
Isayensi yamanzi	C/D	<p>Akuginwe i-EC ehlosiwe (u->57%).</p> <ul style="list-style-type: none"> • Ukugeleza phakathi komfula kwenyanga kuka-> 1.0 m³/s. • Ukugeleza phakathi komfula kwenyanga kuka-> 2.0 m³/s okuphikelela ngaphezu kwezinyanga ezintathuzilandelana. • Ukugeleza phakathi komfula kwenyanga kuka-> 2.0 m³/s okungaphezu kuka-50% wesikhathi.
Amandla amanzi	A	Akuginwe i-EC ehlosiwe (u->93%).

Ingxenywe/ Inkomba	i-TEC	Ukucaciswa Kwemvelo
		<ul style="list-style-type: none"> • Ukuvala komlomo kwenzeka eminyakeni emibili kuya kwemithathu. • Ukuvala komlomo kwenzeka ngaphansi kweminyaka emibili kweyishumi. • Ukuvala komlomo akwenzeki phakathi kukaLwezi noNhlanguvana.
Izinga lamanzi	C/D	<p>Akugcinwe i-EC ehlosiwe (u->57%). Ecospecs for river inflow to protect estuarine ecosystem quality:</p> <ul style="list-style-type: none"> • -pH: u-7.0 kuya ku-8.5. • i-DO u-> 4 mg/L. • Ukungcola (ukugeleza okuncane): u-<15 NTU. • Izakhi ezincibikile: i-NO_x-N u-< 400 µg/L; i-NH₃-N u-< 30 µg/L; i-PO₄-P u-< 25 µg/L. <p>Ama-ROQ ezinga lamanzi ezizalweni azovikela izinga lemvelo yezizalo:</p> <ul style="list-style-type: none"> • Usawoti: Isilinganiso sikasawoti esizibeni samanzi sika-1 km kusuka emlomeni u-<20 i-PSU; Isilinganiso sikasawoti kuso sonke isizalo u-<1 we-PSU okungenani sika-50% wesikhathi. • Ukungcola (ukugeleza okuncane): u-<10 NTU kunoma iyiphi inhlobo-vo yokusampula. • i-pH: Isilinganiso sika-7.0 kuya ku-8.5 kunoma iyiphi inhlobo-vo yokusampula. • Izakhi ezincibikile: Average > 4 mg/L kunoma iyiphi inhlobo-vo yokusampula. • Izakhi ezincibikile: Isilinganiso sika-NO_x-N u-< 400 µg/L, i-NH₃-N u-< 30 µg/L ne-PO₄-P u-< 25 µg/L kunoma iyiphi inhlobo-vo yokusampula. • Ingqikithi yokuhlangukiswa kwensimbi emanzini akufanele yeqe amanani enhloso Ngeziqondiso Zezinga Lamanzi ngazinye eNingizimu Afrika zamanzi asogwini (i-DWAF, 1995). • Ingqikithi yokuhlangukiswa kwensimbi enzikeneni akufanele kweqe amanani ahlosiwe ngeziqondiso zeSifunda se-WIO ngazinye (i-UNEP/Ihhovisi Lobubhalane Lenhlangano ye-Nairobi kanye ne-CSIR, ka-2009).
Amandla enzika	B/C	Akugcinwe i-EC ehlosiwe (u->72%).
i-Microalgae	B	Akugcinwe i-EC ehlosiwe (u->78%).
ama-Macrophyte	D	Akugcinwe i-EC ehlosiwe (u->43%).
Izilwane ezingenamgogodla	E	Akugcinwe i-EC ehlosiwe (u->23%).
Izinhlanzi	D	Akugcinwe i-EC ehlosiwe (u->43%).
Izinyoni	E	Akugcinwe i-EC ehlosiwe (u->23%).

6. IZINDAWO ZASEMAXHAPHOZINI

Ukucaciswa kwemvelo okuningiliziwe Kwezindawo Zasemaxhaphozini Ngazinye Ezibaluleke Kakhulu

Ezindaweni zasemaxhaphozini ezunkulu ezitholakale kwi-WMA, ezine zikhethwe njengezibalulekile ukunquma ukucaciswa kwemvelo okuningiliziwe ekubalulekeni nasekutholakaleni kwakho kanye neminingwane eyisisekelo eningiliziwe. Lezi zinhlelo zezindawo zasemaxhaphozini ezine yilezi:

- Indawo yasexhaphozini iNtsikeni, ingosi i-RAMSAR engaphakathi kwesiziba sekota i-T51H-04846;
- Isipanji uMngeni, ingosi i-RAMSAR engaphakathi kwesiziba sekota i-U20A-04253;
- i-Swamp, ingosi yokuqapha yendawo yasexhaphozini i-Ezemvelo yase-KZN ebalulekile etholakala Emfuleni iPholela ngaphakathi kwesiziba sekotanyana i-T51E-04478; futhi;
- uMvoti Vlei, ingosi yokuqapha yendawo yasexhaphozini i-Ezemvelo yase-KZN ebalulekile etholakala Emfuleni uMvoti ngaphakathi kwesiziba sekotanyana i-U40A- 03869.

Lezi zindawo zasemaxhaphozini Zinesimo Semvelo sesisekelo kanye neminye iminingwane yokuqapha etholakalayo, evumela ukuthi kunqunywe ukucaciswa kwemvelo okuningiliziwe kwalezi zinhlelo.

Ezizibeni zekota ezine-EIS ekahle noma enkulu, i-EIS yesilinganiso sezindawo zasemaxhaphozini kanye namaphuzu e-PES kuyanikezwa kwiThebula 6.1 neThebula 6.2.

iThebula 6.1: i-IES yesilinganiso sendayo yasexhaphozini (kulinganiselwe ngobukhulu besiziba sekota) yezindawo zasemaxhaphozini kwi-WMA yoMvoti

i-EIS yeSilinganiso	Iziziba Zekota
Ekuqaleni kuya ebuncaneni	i-U40G, i-U40D, i-U40E, i-U40H, i-U10A, i-U20K, i-U20G, i-U30E, i-U30C, i-U30A, i-U10B, i-U30D, i-U20L, i-U20M, i-U60F, i-U60D, i-U70C, i-U10L, i-U70D, i-U70F, i-U10M, i-U70E, i-U80J, i-U80K, i-U80L, i-U80G, i-U80H, i-U80B, i-T52G, i-U80F, i-T52J, i-U80D, i-U80C, i-T52M, i-U80A, i-T52L, i-T40D, i-T40G, i-T40F.
Phakathi	i-U40F, i-U40B, i-U40C, i-U20E, i-U20J, i-U30B, i-U20H, i-U60A, i-U60C, i-U60B, i-U70A, i-U70B, i-U60E, i-T52C, i-T52D, i-U80E, i-T52F, i-T40B, i-T52K, i-T40A, i-T40C, i-T40E.
Phezulu	i-U50A, i-U20F, i-U40J, i-U20D, i-U20B, i-U20C, i-U10E, i-U10C, i-U10G, i-T51D, i-U10F, i-T51B, i-T51A, i-T51E, i-U10H, i-T51F, i-T51C, i-T52A, i-T51G, i-U10J, i-T51J, i-U10K, i-T52B, i-T52E, i-T52H
Phezulu kakhulu	i-U40A, i-U10D, i-U20A, i-T51H

iThebula 6.2: i-PES yesilinganiso sendayo yasexhaphozini (kulinganiselwe ngobukhulu besiziba sekota) yezindawo zasemaxhaphozini kwi-WMA yoMvoti

i-PES Yesilinganiso (i-EC eyisisekelo)	Iziziba Zekota
B	i-U10E, i-T51H*, i-T51J,
B/C	i-T51B, i-T52E,
C	i-T40C, i-T40E, i-T51A, i-T51C, i-T51D, i-T51E*, i-T51G, i-T52A, i-T52B, i-T52C, i-U10K, i-U10C, i-U10D, i-U10F, i-U10G, i-U20A*, i-U20E, i-U20F, i-U20D, i-U20C, i-U40B, i-U60C
C/D	i-U10H, i-U30B, i-U40C, i-U40F, i-U60B, i-U70A, i-T40B, i-T51F, i-T52D, i-T52H, i-T52F, i-T52K
D	i-U10J, i-U20B, i-U20H, i-U20J, i-U40A*, i-U40J, i-U50A, i-U60A, i-U60E, i-U70B, i-U80E, i-T40A

* Izikhala ezigqanyisiwe zimelela izindawo zasemaxhaphozini ezibaluleke kakhulu ze-WMA okutholakala kuyo iminingwane eyisisekelo.

Ukucaciswa kwemvelo okuningiliziwe Kwezindawo Zasemaxhaphozini Ngazinye Ezibaluleke Kakhulu

Ngenxa yemininingwane elinganiselwe etholakalayo, ukucaciswa kwemvelo kusungulelwe izindawo zasemaxhaphozini ezine ezitholakele ezibalulekile ezitholakele kwiThebula 6.3.

iThebula 6.3: Iziziba zekotanyana ezinezindawo zasemaxhaphozini ze-FEPA ezincike kakhulu kakhulu, kakhulu noma kancane ekugelezeni komfula okuqondile

Ikotanyana	Igama	i-IBAs ¹ noma indawo yokulondoloza ebaluleke kakhulu	Izindawo zasemaxhaphozini ezikhona ze-NFEPA ²	Ukuxhomeka okuxhumene noMfula
i-T51E-04478*	iPholela	Ingosi yokuqapha ebalulekile i-Ezemvelo yase-KZN. ("i-Swamp").	Izindawo zasemaxhaphozini ezingezansi kwesigodi esikhulu.	KUKHULU KAKHULU
i-T51H-04846	iLubhukwini	Ingosi i-RAMSAR (indawo yasexhaphozini iNtsikeni kanye nokugcinwa kwemvelo) kanye nengosi yokuqapha ebalulekile i-Ezemvelo yase-KZN.	Izindawo zasemaxhaphozini zangezansi kwesigodi ezinkulu ngokofanele (umfula oyinhloko kanye nomngenela)	KUKHULU
i-U40A-03869	uMvoti vlei	Ingosi yokuqapha ebalulekile i-Ezemvelo yase-KZN.	Inkimbinkimbi yendawo yasexhaphozini enkulu.	KUKHULU
i-U20A-04253	Isipanji so-uMngeni	Ingosi i-RAMSAR, ingosi yokuqapha ebalulekile i-Ezemvelo yase-KZN.	Amaphakethe engezansi lesigodi kanye nomngenela wezindawo zasemaxhaphozini.	KUKHULU

¹ Izindawo Ezibalulekile Zezinyoni

² Izindawo Ezibalulekile Zemvelo Yamanzi Acwengekile Kuzwelonke

* Izikhala ezigqanyisiwe zimelela izindawo zasemaxhaphozini ezibaluleke kakhulu ze-WMA okutholakala kuyo imininingwane eyisisekelo.

iThebula 6.4: Ukucaciswa kwemvelo okuningiliziwe Kwezindawo Zasemaxhaphozini Ngazinye Ezibaluleke Kakhulu

i-IUA	i-SQ	Ingxenywe	Ingxenyana	Ukucaciswa kwemvelo		Inkomba/isinyathelo
				Incazelo	Izibalo	
i-vlei yoMvoti (Ingosi yokuqapha ebalulekile i-Ezemvelo yase-KZN).						
i-MRU yoMvoti A	i-U40A-03869	Inani lamanzi	Okufaka amanzi	Inani kanye nesikhathi sokufakayo, kanye nokusathsalaliswa nokugcinwa kwamaphethini ngaphakathi kwendawo yasexhaphozini kumele kugcinwe ukugwema ukulahlekelwa umsebenzi wamanzi wezindawo zasemaxhaphozini.	Isimo esikhona u-E. Indlela yezibalo kufanele ilingane ukuthuthukisa isimo esikhona ngokusebenzisa amaphethini ezikhukhula zamanzi kanye nokuzeleza.	Iphuzu lesayensi yamanzi asezindaweni zasemaxhaphozini. Ukuhlolwa okuningiliziwe kwesayensi yamanzi ezindawo zasemaxhaphozini ngokusebenzisa ithuluzi le-PES esikhathini seminyaka emithathu kuya kwemihlanu.
		Indawo yokuhlala	Ukuma komhlaba	Ukuma komhlaba wezindawo zasemaxhaphozini kumele kugcinwe ukuqinisekisa ukuthi ukuma kanye nomsebenzi wemvelo kuyagcinwa.	Isimo esikhona u-A. Indlela yezibalo kufanele ilingane kwi-EC efanayo.	Iphuzu lokuma komhlaba kwezindawo zasemaxhaphozini. Isifundo sokuma komhlaba sethuluzi le-PES yezindawo zasemaxhaphozini esikhathini seminyaka emithathu kuya kwemihlanu.
		Indawo yokuhlala	Izimila jikelele	Izimila zezindawo zasemaxhaphozini kumele zigcinwe ukuqinisekisa ukuthi ukuma kanye nomsebenzi wemvelo kuyagcinwa.	Isimo esigona u-D. Indlela yezibalo kufanele ilingane ne-EC efanayo noma ibe ngaphezulu.	Iphuzu lezimila zezindawo zasemaxhaphozini. Isifundo sezimila sethuluzi le-PES yezindawo zasemaxhaphozini esikhathini seminyaka emithathu kuya kwemihlanu.
		Indawo yokuhlala	Ukuphelela kwe-PES	i-PES ephelele yezindawo zasemaxhaphozini kumele igcinwe.	Isimo esigona u-D. Indlela yezibalo kufanele ilingane ne-EC efanayo noma ibe ngaphezulu.	Ithuluzi lokuhlola le-PES yezindawo zasemaxhaphozini esikhathini seminyaka emithathu kuya kwemihlanu.
		<i>i-Biota</i>	Ogilonko ababiyelelwe	Inani lamanzi, izimila kanye	Ukubakhona okungenani	Inani lomata abazalayo

i-IUA	i-SQ	Ingxenywe	Ingxenyana	Ukucaciswa kwemvelo		Inkomba/isinyathelo
				Incazelo	Izibalo	
				nemisebenzi yokusebenzisa umhlaba kumele kugcinwe emazingeni angabangeli ukunqaba komphakathi wogilonko ababiyelwe.	komata abazalayo abayisithupha bogilonko ababiyelwe (isisekelo sika-2014).	bogilonko ababiyelwe.
		Izinga lamanzi	Imininingwane eningilizwe yezinkomba zezinga lamanzi yalendawo yasekhaphozini ayikho futhi akukho ukucaciswa kwemvelo okuningilizwe okuhlobene nezinga lamanzi okunquniwe.			
i-Swamp (Ingosi yokuqapha yendawo yasekhaphozini i-Ezemvelo yase-KZN ebalulekile)						
i-RU Mz4	i-T51E-04478	Ukutholakala kwamanzi	Okufaka amanzi	Inani kanye nesikhathi sokufakayo, kanye nokusathsalisw a nokugcinwa kwamaphethini ngaphakathi kwendawo yasekhaphozini kumele kugcinwe ukugwema ukulahlekelwa umsebenzi wamanzi wezindawo zasemaxhaphozini.	Isimo esikhona u-D. Indlela yezibalo kufanele ilingane ukuthuthukisa isimo esikhona ngokusebenzi sa amaphethini ezikhukhula zamanzi kanye nokuqeleza.	Iphuzu lesayensi yamanzi asezindaweni zasemaxhaphozini. Ukuhlolwa okuningilizwe kwesayensi yamanzi ezindawo zasemaxhaphozini ngokusebenzisa ithuluzi le-PES esikhathini seminyaka emithathu kuya kwemihlanu.
		Indawo yokuhlala	Ukuma komhlaba	Ukuma komhlaba wezindawo zasemaxhaphozini kumele kugcinwe ukuqinisekisa ukuthi ukuma kanye nomsebenzi wemvelo kuyagcinwa.	Isimo esikhona u-C. Indlela yezibalo kufanele ilingane kwi-EC efanayo.	Iphuzu lokuma komhlaba kwezindawo zasemaxhaphozini. Isifundo sokuma komhlaba sethuluzi le-PES yezindawo zasemaxhaphozini esikhathini seminyaka emithathu kuya kwemihlanu.
		Indawo yokuhlala	Izimila jikelele	Izimila zezindawo zasemaxhaphozini kumele zigcinwe ukuqinisekisa ukuthi ukuma kanye nomsebenzi wemvelo kuyagcinwa.	Isimo esigona u-C. Indlela yezibalo kufanele ilingane ne-EC efanayo noma ibe ngaphezulu.	Iphuzu lezimila zezindawo zasemaxhaphozini. Isifundo sezimila sethuluzi le-PES yezindawo zasemaxhaphozini esikhathini seminyaka emithathu kuya kwemihlanu.

i-IUA	i-SQ	Ingxenyane	Ingxenyana	Ukucaciswa kwemvelo		Inkomba/isinyathelo
				Incazelo	Izibalo	
		Indawo yokuhlala	Izimila ze- <i>Cyperus marginatus</i>	Ububanzi kanye nokutholakala kuka-C. Izogcinwa i- <i>marginatus</i> .	Izindawo zamanje azaziwa, kodwa kufanele kungancishiswa ngaphezu kuka-20% ngaphansi kwesisekelo.	Indawo yezinhlobo zezimila esikhathini seminyaka emithathu kuya kwemihlanu.
		Indawo yokuhlala	Ukuphelela kwe-PES	i-PES ephelele yezindawo zasemaxhaphozini kumele igcinwe.	Isimo esigona u-C. Indlela yezibalo kufanele ilingane ne-EC efanayo noma ibe ngaphezulu.	Ithuluzi lokuhlala le-PES yezindawo zasemaxhaphozini esikhathini seminyaka emithathu kuya kwemihlanu.
		i-Biota	Ngaphandle kuka-C obalulekile. i- <i>marginatus</i> , akukho ukucaciswa kwemvelo kwezinhlobo ezithile okubekiwe kwalendawo yasexhaphozini.			
		Izinga lamanzi	Imininingwane eningilizwe yezinkomba zezinga lamanzi yalendawo yasexhaphozini ayikho futhi akukho ukucaciswa kwemvelo okuningilizwe okuhlobene nezinga lamanzi okunqunyiwe.			
Indawo yasexhaphozini iNtsikeni (indawo yasexhaphozini ye-Ramsar)						
i-Ru Mz8	i-T51H-04846	Ukutholakala kwamanzi	Isayensi yamanzi	Inani kanye nesikhathi sokufakayo, kanye nokusathsalisw a nokugcinwa kwamaphethini ngaphakathi kwendawo yasexhaphozini kumele kugcinwe ukugwema ukulahlekelwa umsebenzi wamanzi wezindawo zasemaxhaphozini.	Isimo esikhona u-A. Indlela yezibalo kufanele ilingane ukuthuthukisa isimo esikhona ngokusebenzi sa amaphethini ezikhukhula zamanzi kanye nokugeleza.	Iphuzu lesayensi yamanzi asezindaweni zasemaxhaphozini. Ukuhlolwa okuningilizwe kwesayensi yamanzi ezindawo zasemaxhaphozini ngokusebenzisa ithuluzi le-PES esikhathini seminyaka emithathu kuya kwemihlanu.
		Indawo yokuhlala	Ukuma komhlaba	Ukuma komhlaba wezindawo zasemaxhaphozini kumele kugcinwe ukuqinisekisa ukuthi ukuma	Isimo esikhona u-A. Indlela yezibalo kufanele ilingane kwi-EC efanayo.	Iphuzu lokuma komhlaba kwezindawo zasemaxhaphozini. Isifundo sokuma komhlaba sethuluzi le-PES yezindawo

i-IUA	i-SQ	Ingxenywe	Ingxenyana	Ukucaciswa kwemvelo		Inkomba/isinyathelo
				Incazelo	Izibalo	
				kanye nomsebenzi wemvelo kuyagcinwa.		zasemaxhaphozini esikhathini seminyaka emithathu kuya kwemihlanu.
		Indawo yokuhlala	Izimila jikelele	Izimila zezindawo zasemaxhaphozini kumele zigcinwe ukuqinisekisa ukuthi ukuma kanye nomsebenzi wemvelo kuyagcinwa.	Isimo esigona u-B. Indlela yezibalo kufanele ilingane ne-EC efanayo noma ibe ngaphezulu kuka-B.	Iphuzu lezimila zezindawo zasemaxhaphozini. Isifundo sezimila sethuluzi le-PES yezindawo zasemaxhaphozini esikhathini seminyaka emithathu kuya kwemihlanu.
		Indawo yokuhlala	Ukuphelela kwe-PES	i-PES ephelele yezindawo zasemaxhaphozini kumele igcinwe.	Isimo esigona u-A. Indlela yezibalo kufanele ilingane ne-EC efanayo noma ibe ngaphezulu.	Ithuluzi lokuhlala le-PES yezindawo zasemaxhaphozini esikhathini seminyaka emithathu kuya kwemihlanu.
		i-Biota	Ogilonko ababiyelwe	Inani lamanzi, izimila kanye nemisebenzi yokusebenzisa umhlaba kumele kugcinwe emazingeni angabangeli ukunqaba komphakathi wogilonko ababiyelwe.	Ukubakhona okungenani komata abazalayo abayisithupha bogilonko ababiyelwe (isisekelo sika-2014).	Inani lomata abazalayo bogilonko ababiyelwe.
		i-Biota	Izinyoni zasezinhlanjeni zase-Europe	Inani lamanzi, izimila kanye nemisebenzi yokusebenzisa umhlaba kumele kugcinwe emazingeni angabangeli ukunqaba komphakathi wezinyoni zasezinhlanjeni zase-Europe ababiyelwe.		Ukuba khona konyaka kwezinyoni zasezinhlanjeni zase-Europe (Annual presence of European Bitterns (ezibonakale noma ezikhonjwe ekushayweni).
		Izinga lamanzi	Imininingwane eningilizwe yezinkomba zezinga lamanzi yalendawo yasexhaphozini ayikho futhi akukho ukucaciswa kwemvelo okuningilizwe okuhlobene nezinga lamanzi okunqunyiwe.			
Isipanji uMgeni (Ingosi i-Ramsar)						

i-IUA	i-SQ	Ingxenyane	Ingxenyana	Ukucaciswa kwemvelo		Inkomba/isinyathelo
				Incazelo	Izibalo	
i-MRU uMnA	i-U20A-04253	Ukutholakala kwamanzi	Isayensi yamanzi	Inani kanye nesikhathi sokufakayo, kanye nokusathsalisw a nokugcinwa kwamaphethini ngaphakathi kwendawo yasexhaphozini kumele kugcinwe ukugwema ukulahlekelwa umsebenzi wamanzi wezindawo zasemaxhaphozini.	Isimo esikhona u-C. Indlela yezibalo kufanele ilingane ukuthuthukisa isimo esikhona ngokusebenzi sa amaphethini ezikhukhula zamanzi kanye nokugeleza.	Iphuzu lesayensi yamanzi asezindaweni zasemaxhaphozini. Ukuhlolwa okuningiliziwe kwesayensi yamanzi ezindawo zasemaxhaphozini ngokusebenzisa ithuluzi le-PES esikhathini seminyaka emithathu kuya kwemihlanu.
		Indawo yokuhlala	Ukuma komhlaba	Ukuma komhlaba wezindawo zasemaxhaphozini kumele kugcinwe ukuqinisekisa ukuthi ukuma kanye nomsebenzi wemvelo kuyagcinwa.	Isimo esikhona u-A. Indlela yezibalo kufanele ilingane kwi-EC efanayo.	Iphuzu lokuma komhlaba kwezindawo zasemaxhaphozini. Isifundo sokuma komhlaba sethuluzi le-PES yezindawo zasemaxhaphozini esikhathini seminyaka emithathu kuya kwemihlanu.
		Indawo yokuhlala	Izimila jikelele	Izimila zezindawo zasemaxhaphozini kumele zigcinwe ukuqinisekisa ukuthi ukuma kanye nomsebenzi wemvelo kuyagcinwa.	Isimo esigona u-C. Indlela yezibalo kufanele ilingane ne-EC efanayo noma ibe ngaphezulu.	Iphuzu lezimila zezindawo zasemaxhaphozini. Isifundo sezimila sethuluzi le-PES yezindawo zasemaxhaphozini esikhathini seminyaka emithathu kuya kwemihlanu.
		Indawo yokuhlala	Ukuphelela kwe-PES	i-PES ephelele yezindawo zasemaxhaphozini kumele igcinwe.	Isimo esigona u-C. Indlela yezibalo kufanele ilingane ne-EC efanayo noma ibe ngaphezulu.	Ithuluzi lokuhlala le-PES yezindawo zasemaxhaphozini esikhathini seminyaka emithathu kuya kwemihlanu.
		i-Biota	Ogilonko ababiyelelwe	Inani lamanzi, izimila kanye nemisebenzi yokusebenzisa umhlaba kumele kugcinwe emazingeni angabangeli	Ukubakhona okungenani komata abazalayo abayisithupha bogilonko ababiyelelwe	Inani lomata abazalayo bogilonko ababiyelelwe.

i-IUA	i-SQ	Ingxenyane	Ingxenyana	Ukucaciswa kwemvelo		Inkomba/isinyathelo
				Incazelo	Izibalo	
				ukunqaba komphakathi wogilonko ababiyelwe.	(isisekelo sika-2014).	